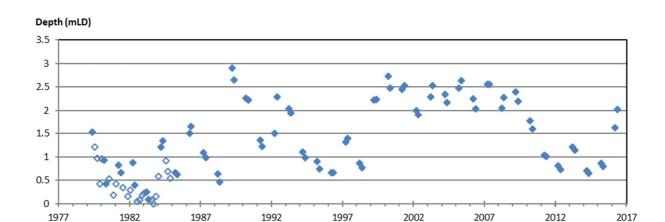
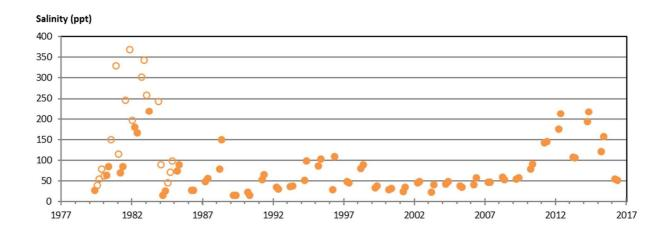
South West Wetlands Monitoring Program 1977 – 2016





JAK Lane, AG Clarke & YC Winchcombe Wetlands Conservation Program Science and Conservation Division

October 2017



Department of **Biodiversity**, **Conservation and Attractions**

Cover illustration

Long-term SWWMP monitoring of water levels and salinities of the Lake Warden System Ramsar Site, together with periodic surveys of waterbird populations¹, has provided a sound basis for assessing the effectiveness of recent engineering measures aimed at ending prolonged and excessive inundation.

Recommended Citation

Lane, J.A.K., Clarke, A.G. & Winchcombe, Y.C. (2017). *South West Wetlands Monitoring Program Report: 1977 – 2016.* Western Australian Department of Biodiversity, Conservation and Attractions; Busselton.

DISCLAIMER: While all reasonable care has been taken in the preparation of the material in this document, the Western Australian Government and it officers accept no responsibility for any errors or omissions it may contain, whether caused by negligence or otherwise, or any loss, however caused, sustained by any person who relies on it.

 $^{^{\}rm 1}$ Higbid, Lizamore & Pinder (2014). The shorebirds are back in town. Landscope 30(1):44-49.

CONTENTS

SU	IMMARY	1
1.	INTRODUCTION	3
2.	RESULTS	3
3.	OTHER MATTERS	
	ACKNOWLEDGEMENTS	
4.		
5.	REFERENCES	11
	FIGURES	
1.	Wetlands currently and previously monitored under the South West Wetlands Monitoring Program	
2.	Rainfall (mm) recorded from Nov 2015 to Oct 2016.	
3.	Rainfall anomalies (mm above or below average) for the period Nov 2015 to Oct 2016	
4. -	Rainfall percentages for the period Nov 2015 to Oct 2016.	
5.	Rainfall deciles for the period Nov 2015 to Oct 2016	
6. 7.	Rainfall recorded in the week 14 th – 21 th June 2016. Rainfall recorded in the week 20 th – 27 th March 2016.	
,.	Ramman recorded in the week 20 27 March 2010	0
	PHOTOGRAPHS	
1-59	9. Aspects of the South West Wetlands Monitoring Program	17
	TABLES	
1.	Monitored wetlands, codes, coordinates, tenure, Local Government Authorities and monitoring periods	
2.	Monitored wetlands by DBCA Regions and Districts, with tenure, Reserve No. and Reserve Name	
3.	Number of current and historically-monitored wetlands in each DBCA Region and District	
4.	Ramsar and Directory Sites of south-western Australia and their SWWMP wetlands	
5.	Natural Diversity Recovery Catchments and their SWWMP wetlands	
6.	Bathymetrically-mapped SWWMP wetlands	
7.	SWWMP wetlands being bathymetrically-mapped by walking water edges.	
8.	SWWMP wetlands for which high resolution, aerial oblique photography is available	
9.	Number of wetlands with 1, 2, 3, etc. years of September and/or November SWWMP data as at Nov 2016	39
	APPENDICES	
1.	Reports, publications and databases in which use is made of SWWMP data	42
2-4.	Recreation, Waterbird Spectaculars and Threatened Species	47
5.	Routine September and November SWWMP monitoring periods, 1978–2016	
6.	Vasse-Wonnerup Ramsar Site water levels, 2004-2016.	49
	GRAPHS	
1-11	18. Depth, salinity and pH of 105 currently monitored wetlands (Albany 26385 to Yurine)5	1-168

SUMMARY

This report presents 1977–2016 data from SWWMP, the *South West Wetlands Monitoring Program* conducted by the Western Australian Department of Biodiversity, Conservation and Attractions (DBCA). Since 1997, this program has been funded under the WA Salinity Action Plan / Salinity Strategy as updated by the Government's response to the Salinity Taskforce report. In recent times SWWMP has become increasingly significant in the context of climate change. Rainfall is declining over much of the south-west and this is affecting many wetlands.

In this report we present all routinely-collected September and November (mainly) water level, salinity and pH data to 2016. These data are presented in graphical form for 105 currently-monitored SWWMP wetlands. Data concerning nutrients (not monitored beyond 2007) in these wetlands, and concerning water level, salinity, pH and nutrient concentrations in other, historically-monitored wetlands, may be found in Lane *et al.* (2009a). Administrative information concerning all 158 SWWMP wetlands, their map coordinates, the periods during which each has been monitored, their locations in terms of DBCA Regions and Districts and Local Government Authorities (LGAs), and their tenure, is also presented.

This report provides an up-to-date overview of the data that have been collected over the past thirty-nine years and ready-reference lists of the wetlands. This information will be useful for those with a responsibility or interest in these and other wetlands in south-western Australia. Most of the monitored wetlands are within Nature Reserves or National Parks and DBCA and the Conservation and Parks Commission of Western Australia are jointly responsible for their conservation management. Some are 'Ramsar' wetlands of international importance and many are nationally significant. State and national governments are obliged to monitor and report changes or threats to the character of Ramsar sites and the performance of relevant agencies is periodically assessed.

Researchers will also find this report useful as it identifies wetlands that have long periods of systematic monitoring of physico-chemical attributes, knowledge which will assist in the selection of most-suitable wetlands for study. Pronounced year-to-year and longer-term variations or trends are readily apparent in the graphs of some wetlands, as is the absence of pronounced variations or trends in others. The wetlands of SWWMP demonstrate a wide variety of hydrological responses to landscape setting, surface and groundwater catchment characteristics, local climates and, in some cases, management interventions.

Attention is drawn to a number of wetlands with 2016 water level, salinity or pH values close to or outside previously recorded limits. These are Anderson (Tambellup Shire), Bennetts (Lake Grace), Big Boom (Esperance), Byenup (Manjimup), Campion (Nungarin/Merredin), Clifton (Mandurah/Waroona), Coomalbidgup (Esperance), Davies (Augusta – Margaret River). Dulbinning (Wickepin), Eganu (Coorow), Egret (Harvey), Eneminga (Dandaragan), 'Esperance 26410' (Esperance), Goonaping (Beverley), Gore (Esperance), Jasper (Nannup), Jerdacuttup (Ravensthorpe), Kwornicup (Plantagenet), Logue (Carnamah), Mortijinup (Esperance), Mount Le Grand (Esperance), Nine Mile (Murray), Noobijup (Cranbrook), North Parriup (Ravensthorpe), Poorginup (Manjimup), Tordit-Gurrup (Manjimup), Warrinup (Cranbrook), Wheatfield (Esperance) and Yarnup (Cranbrook).

In previous annual reports (to 2014), we have provided short descriptions of noteworthy changes, apparent trends, values at risk, etc., at wetlands of particular interest or concern. In order to reduce preparation time, updated descriptions have been omitted from this report.

Regional, District and specialist branch staff of DBCA are encouraged to examine the data for all wetlands in their respective areas of responsibility as other wetlands may also show changes of interest or management concern.

2016 was a year of above average to very much above average rainfall in southern and eastern parts and below average to very much below average falls in a small area south of Perth. As a consequence, water levels were unusually high in the south-east, but remained low in other areas, particularly south of Perth. Water levels at two SWWMP wetlands on the south-east coast were particularly noteworthy. Jerdacuttup near Hopetoun filled to its highest level since 1989 and 'Esperance 26410' filled to more than 2.5m above its previous (35+ year) record.

Since 2009, continuous water level recorders and tipping-bucket rainfall gauges have been installed on 15 high conservation value SWWMP wetlands between Cataby, 140km north of Perth, and Esperance on the south-east coast. Collection of continuous water level and on-site rainfall data will enable salt and water balance models to be developed for these and other south-western Australian wetlands and will thereby assist in their conservation management. The data will also assist in development of an improved understanding of the likely consequences of predicted climate change, particularly ongoing rainfall decline, on the wetlands of south-western Australia. Since 2013, this work has been focused on the south coast, at key sites of the endangered Australasian Bittern.

This report is the tenth in a series of annual reports aimed at putting most-recent SWWMP data in front of readers as soon as possible after data collection.

1. INTRODUCTION

This report presents 1977–2016 data and other information from SWWMP, the *South West Wetlands Monitoring Program* conducted by the Western Australian Department of Biodiversity, Conservation and Attractions (DBCA)¹ and its predecessors. Since 1997, this program has been funded under the Western Australian Salinity Action Plan (Government of Western Australia 1996a) and State Salinity Strategy (State Salinity Council 2000a,b) as updated by the Government's response (Government of Western Australia 2002) to the Salinity Taskforce report (Frost *et al.* 2001). A history of the program, a description of methods, and trends analyses to 2000 may be found in Lane *et al.* (2004). Reviews of this and other programs under the Salinity Action Plan have also been published (Wallace 2001, Wallace *et al.* 2011, CCWA 2014). The Salinity Taskforce established in 2001 to review salinity management in Western Australia concluded that: '[DBCA's] wetland monitoring program [SWWMP] provides one of the few sources of information about environmental impacts from salinity over the long term. The Taskforce considers that continuation of [SWWMP] should be a high priority for the State' (Frost *et al.* 2001).

In this report, we present, in graphical form, all September and November² water depth, salinity and pH data routinely collected from 105 currently-monitored³ SWWMP wetlands. Data concerning nutrient concentrations⁴ in most of these wetlands, and concerning water level, salinity, pH and nutrient concentrations in other, historically-monitored SWWMP wetlands, may be found in Lane *et al.* (2009a) and are not repeated here. The locations of all 158 current and historically-monitored SWWMP wetlands are shown in Figure 1. Administrative information concerning these wetlands, their map coordinates, the periods during which each has been monitored, their locations in terms of DBCA Regions and Districts and Local Government Authorities (LGAs), and their tenure, is also presented (Tables 1–3).

The main purposes of this report are to provide an up-to-date visual overview of data that have been collected over the past thirty-nine years and ready-reference lists of the wetlands. This information will be useful for those with a responsibility or interest in the conservation and management of these and other wetlands in south-western Australia. Most of the monitored wetlands are within National Parks and Nature Reserves vested in the Conservation and Parks Commission⁵ of Western Australia and the CPC and DBCA are jointly responsible for their conservation management. Some are within current or former Natural Diversity Recovery Catchments (Government of Western Australia 1996a; Wallace & Lloyd 2008). Some are 'Ramsar' Wetlands of International Importance (Government of Western Australia 1990, 2000; Ramsar Secretariat 2013), and many are nationally significant 'Directory' Sites (ANCA 1996; Environment Australia 2001; Elscot *et al.* 2009) (Tables 4 & 5). The state and national governments are obliged to monitor and report changes or threats to the character of Ramsar sites. The performance of DBCA in relation to Ramsar responsibilities is subject to periodic assessment (Auditor General 2006; CCWA 2009, 2014).

Researchers will find this report useful as it identifies wetlands that have long periods of systematic monitoring of physicochemical attributes, knowledge which will assist in the selection of wetlands most-suitable for study. Pronounced year-to-year and longer-term variations or trends are readily apparent in the graphs of some wetlands, as is the absence of pronounced variations or trends in others. The wetlands of SWWMP demonstrate a wide variety of hydrological responses to landscape setting, surface and groundwater catchment characteristics, local climates and, in some cases, management interventions. Many are also exhibiting pronounced responses to the decline in annual rainfall that has occurred over much of south-western Australia since the 1970s (Hope *et al.* 2015; BoM & CSIRO 2016).

2. RESULTS

In order to make this report available in a timely fashion, statistical trend analyses to 2016 have not been performed on the physico-chemical data presented here. Trends to 2000 of 41 SWWMP wetlands (those monitored for 20 or more years at that time) have previously been reported (Lane *et al.* 2004). A report on depth and rainfall trends of multiple groups of

¹ DBCA commenced operations on 1 July 2017 with the amalgamation of the former Department of Parks and Wildlife (DPaW) with the Botanic Gardens and Parks Authority, the Zoological Parks Authority and the Rottnest Island Authority. DPaW's predecessors in regard to SWWMP were the Department of Environment and Conservation (DEC; 2006-2013), the Department of Conservation and Land Management (CALM; 1985-2006) and the Department of Fisheries and Wildlife (pre-1985).

² And, as in the previous (2015) annual report (Lane *et al.* 2016b), all routinely-collected January, March, May and July water depth, salinity and pH data. Many SWWMP wetlands were routinely monitored at two month intervals from May 1981 to May 1985 and, in some cases, prior to this. Some data have also been collected in the routine January, March, May and July monitoring periods *since* May 1985. See Appendix 5 for dates of September and November routine monitoring periods since 1977.

³ Currently monitored as at Nov 2016. In 2012 monitoring was initiated at Big Boom and Gingilup Kulunilup was added in 2014, at the request of Birdlife Australia, due to its significance for the threatened Australasian Bittern. Mowen was added in 2015, thereby increasing the number of current SWWMP wetlands to 105 with the number of historical SWWMP wetlands unchanged at 53.

⁴ Total nitrogen and total phosphorus, both filtered and unfiltered. These parameters have not been monitored beyond 2007.

⁵ Appointed in May 2016 to replace the former Conservation Commission of Western Australia.

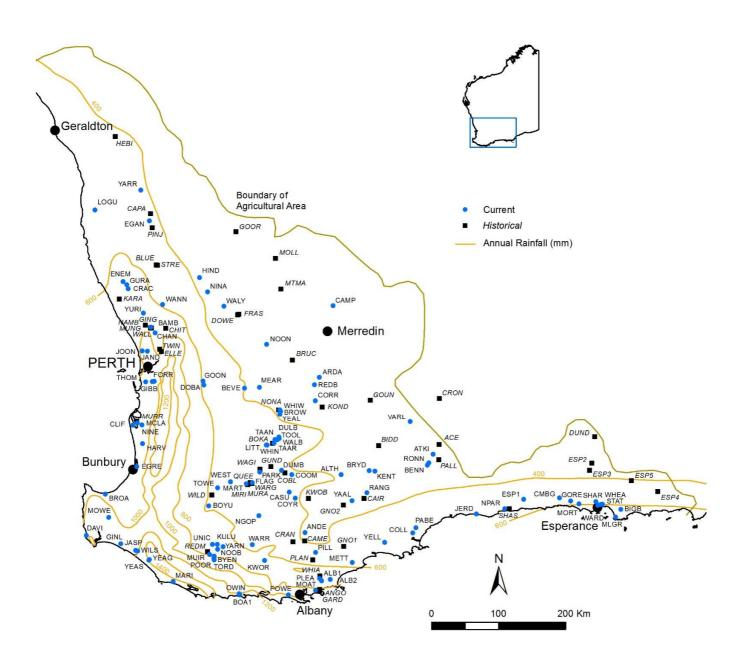


Figure 1. Wetlands currently (2016) and previously monitored under SWWMP.

current and historical SWWMP wetlands over decadal and multi-decadal periods from 1981 to 2010 has recently been prepared (Lane *et al.* 2015c) and an update is proposed.

Without statistical analysis, it would be potentially misleading to present lists of wetlands that appear to show trends, as opposed to those that do not. On the other hand, it is considered useful to draw the reader's attention here to wetlands with 2016 water level, salinity or pH values that are close to or outside previously recorded limits. These are listed below, with the relevant LGAs in brackets. The relevant data are presented graphically in the GRAPHS section of this report, alphabetically by wetland name.

Anderson (Tambellup), Bennetts (Lake Grace), Big Boom (Esperance), Byenup (Manjimup), Campion (Nungarin/Merredin), Clifton (Mandurah/Waroona), Coomalbidgup (Esperance), Davies (Augusta – Margaret River), Dulbinning (Wickepin), Eganu (Coorow), Egret (Harvey), Eneminga (Dandaragan), 'Esperance 26410' (Esperance), Goonaping (Beverley), Gore (Esperance), Jasper (Nannup), Jerdacuttup (Ravensthorpe), Kwornicup (Plantagenet), Logue (Carnamah), Mortijinup (Esperance), Mount Le Grand (Esperance), Nine Mile (Murray), Noobijup (Cranbrook), North Parriup (Ravensthorpe), Poorginup (Manjimup), Tordit-Gurrup (Manjimup), Warrinup (Cranbrook), Wheatfield (Esperance) and Yarnup (Cranbrook).

In previous annual reports (to 2014; Lane *et al.* 2015b) we provided short descriptions of noteworthy changes, apparent trends, values at risk, etc., at wetlands of particular interest or concern. In order to reduce preparation time, updated descriptions have been omitted from this report.

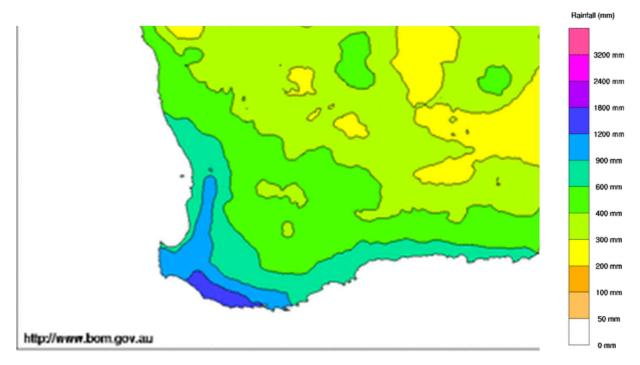


Figure 2. Rainfall (mm) recorded in the 12 month period from 01 Nov 2015 to 31 Oct 2016

Rainfalls in south-western Australia in the 12 months to 31st October 2016 ranged from <400mm to >1200mm, with the highest falls being recorded on the western south coast (Fig. 2). Falls in southern areas were mainly more than 100mm above average and in some parts more than 200mm above average (Fig. 3). However, in a small area south of Perth they were more than 200mm *below* average. In percentage terms, south-eastern and central-eastern parts were more than 125% above average, while the small area south of Perth was more than 20% *below* average (Fig. 4). In decile terms, southern and eastern parts were above average to very much above average and the area south of Perth was below average to very much below average (Fig. 5).

Unseasonally heavy (> 100mm) rainfall occurred in parts of the lower south-west during the third week of January 2016 (Fig. 6), and in a localized area on the south-east coast in late March 2016 (Fig. 7). Duranillin recorded 178mm over 19–21 January and, as a consequence, Towerrinning rose from 2.52m in Nov 2015 to 3.28m with strong outflow through its opened check structure. Ravensthorpe and Munglinup recorded 115mm and 83mm respectively over 22–24 March. These falls no doubt contributed to Jerdacuttup filling to its highest level since 1989 and 'Esperance 26410' filling to more than 2.5m above its previous (35+ year) record).

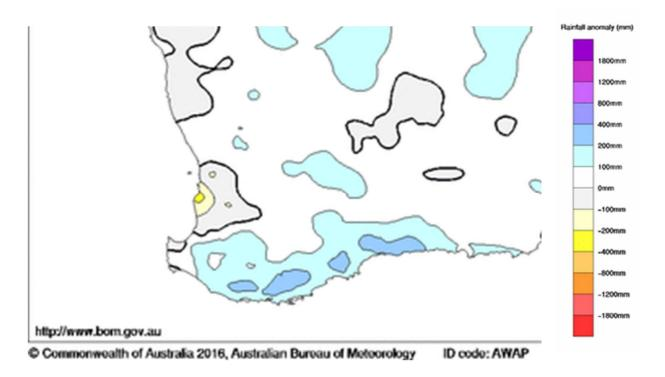


Figure 3. Rainfall anomalies (mm above or below average) in the 12 month period from 01 Nov 2015 to 31 Oct 2016

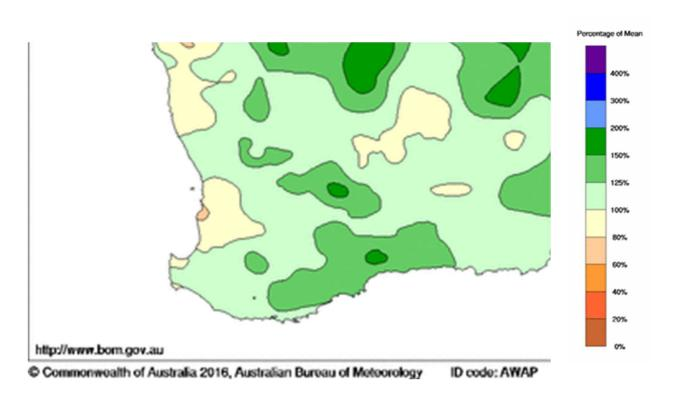


Figure 4. Rainfall percentages for the 12 month period from 01 Nov 2015 to 31 Oct 2016.

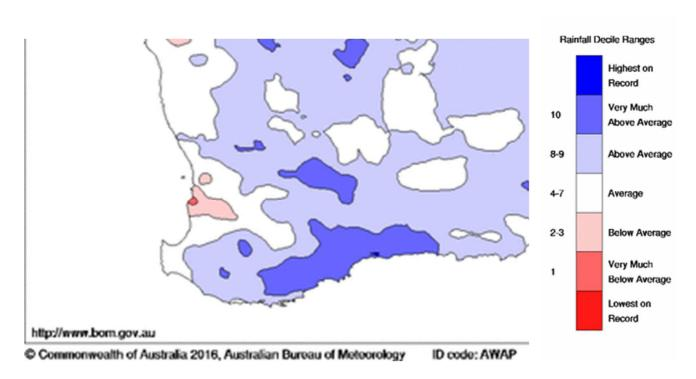


Figure 5. Rainfall deciles for the 12 month period from 01 Nov 2015 to 31 Oct 2016.

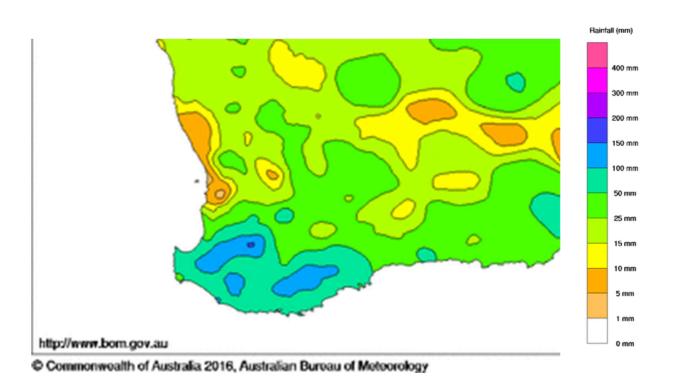


Figure 6. Rainfall (mm) recorded in the week to 21 Jan 2016

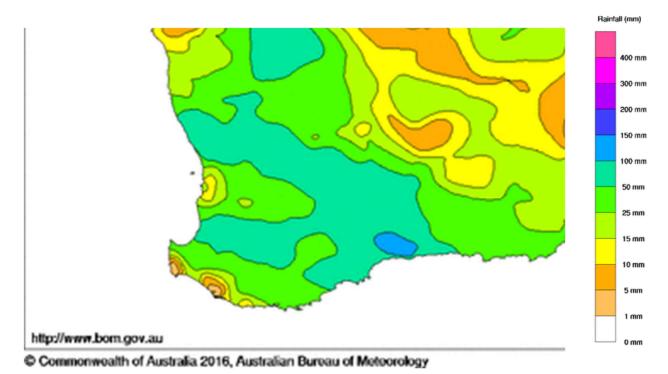


Figure 7. Rainfall (mm) recorded in the week to 27 Mar 2016.

Readers are encouraged to view all Graphs (Albany 26385 to Yurine) of this report for changes of possible interest or concern and perhaps for reassurance that, 39 years since commencement of SWWMP, while many wetlands are being impacted by declining rainfall, some clearly remain in good condition, at least in terms of the monitored key parameters.

Regional, District and specialist branch staff of the Department of Biodiversity, Conservation and Attractions may find it useful to refer to Table 2 in order to readily identify monitored wetlands in their areas of management responsibility. Requests for data should be directed to jim.lane@dbca.wa.gov.au.

3. OTHER MATTERS

Historical SWWMP wetlands

SWWMP depth gauges at the 53 historically-monitored wetlands (monitored under SWWMP at some time in the past but not currently; see Tables 1–3) are not maintained and many are now illegible or missing. Readers with a need to undertake monitoring at any of these wetlands are encouraged to contact SWWMP staff for details of the legally-protected Landgate¹ Bench Marks (local survey datums) at each of these wetlands so that monitoring equipment and new depth gauges, if needed, can be installed and calibrated to the same elevations as those previously installed. Water level data 'continuity' can thereby be maintained.

Bathymetric mapping

Between 1997 and 2009, SWWMP staff, working with Landgate and contract surveyors, and with significant funding support from several DBCA Regions and Districts, mapped the bathymetry (lakebed and shoreline contours and inflow and outflow channels) of 19 SWWMP wetlands. In 2014, the beds of two SWWMP wetlands (Yeagarup and Yeagarup South) were mapped by authors AC and YW. These authors also measured depths at multiple locations at Jasper while salinity-profiling this lake in November 2015 (Lane *et al.* 2016c). An additional 18 SWWMP wetlands are known to have been mapped by others, in two cases (Byenup in 2009 and Tordit-Gurrup in 2011) with field assistance from SWWMP staff. A list of all 40 wetlands, together with their years of mapping, methods employed, products and custodians/sources is provided in Table 6.

¹ Formerly known as the Department of Land Information and the Department of Land Administration (DoLA).

Bathymetric mapping enables water surface areas, water volumes and salt loads (tonnes) to be calculated from measured depths and salinities and thereby assists in water balance and salt balance modelling and the assessment of likely impacts on specific wetlands of drainage, diversion, pumping and storage proposals, proposed land use changes and predicted climate change. Requests for bathymetric maps of SWWMP wetlands should be directed in the first instance to jim.lane@dbca.wa.gov.au. Funded requests to map the bathymetry of additional SWWMP wetlands, particularly wetlands of high conservation value under threat, are welcome. SWWMP Senior Technical Officer Alan Clarke has considerable experience in organising, supervising and conducting bathymetric surveys.

Aerial photography

High resolution, low altitude, aerial oblique photography is useful for mapping wetland vegetation, monitoring vegetation condition, planning and conducting biological surveys, planning recreational activities and facilities, and in interpretation and extension. During the period 2008–2012, 152 of the 158 SWWMP wetlands were flown and photographed with specialised camera equipment to obtain photographs suitable for these purposes. A sample of low resolution prints and enlargements has been presented in previous annual SWWMP reports (e.g. Lane *et al.* 2015b: photos 17–24 & 32–50). Digital copies of original, high resolution photographs of any of the 152 wetlands (see Table 8 for a list) may be obtained by directing requests to jim.lane@dbca.wa.gov.au.

Continuous water level and rainfall recording

Commencing in June 2009, author AC, with YW's assistance in recent years, installed continuous water level recorders and tipping-bucket rainfall gauges on 14 SWWMP wetlands ('Albany 27157', Big Boom, Broadwater, Chandala, Crackers, Davies, 'Esperance 26410', Gingilup, Maringup, McLarty, Mettler, Nine Mile, Pillenorup, Pleasant View). This equipment was kept in operation at these locations for several years and then, in some instances, moved to other high conservation value SWWMP wetlands of special interest (e.g. for the specially-protected Australasian Bittern, see Appendix 4 of Lane *et al.* 2015b) and/or under threat. Collection of continuous water level and rainfall data in this manner will enable salt and water balance models¹ to be developed for these and other south-western Australian wetlands and will thereby assist in their conservation management. The data will also assist in development of an improved understanding of the likely consequences of predicted climate change, particularly rainfall decline, on wetlands of south-western Australia. In 2013 the water level recorders and rainfall gauges were removed from the five northern-most (Broadwater, Chandala, Crackers, McLarty and Nine Mile) of the 14 wetlands. In 2015 the water level recorders were removed from Pillenorup (the rainfall recorders remain in place) and water level and rainfall recorders were installed at 'Albany 26386' (South Sister Nature Reserve), another important location for Australasian Bittern. A report on this work has recently been published (Lane *et al.* 2016a).

Trend analyses

This report has been prepared as the tenth in a series of annual reports aimed at putting the most-recent SWWMP data in front of readers in un-analysed form as soon as possible after data collection. Results and interpretations of statistical trend analyses are to be presented in other, less-frequent reports (e.g. Lane *et al.* 2004, 2015c) covering the longer time periods required to assess such trends.

Historical data to be added to SWWMP database

Participants in the 1981-85 assessment of waterbird use of wetland nature reserves (and some other waterbodies) in the south-west (Jaensch *et al.* 1988) and subsequent surveys to c. 1992 occasionally recorded depth gauge readings on their waterbird survey forms. These data could be usefully added to the SWWMP database. The original survey forms are held (not for loan) by the DBCA Library and copies are held by J. Lane.

Biological monitoring, shallow groundwater and detailed water chemistry

Readers' attention is drawn to the numerous reports and publications (see these listed under authors Cale, Gibson, Halse, Lyons, Pinder and Walker in the Reference section and in Appendix 1) concerning the fringing and emergent vegetation, waterbirds, aquatic invertebrates, groundwater and detailed water chemistry of the 25 SWWMP wetlands (shown in bold in Tables 1, 2, 4–8) that have been intensively monitored by other DEC/DPaW/DBCA scientists and collaborators under the State Salinity Strategy. *Inter alia*, these studies have provided a basis for trialling a framework and indicators for wetland extent, distribution and condition in Western Australia (Sim *et al.* 2008).

Natural Diversity Recovery Catchments

Eighteen currently-monitored and one historically-monitored SWWMP wetland are within current or former *Natural Diversity Recovery Catchments* under the State Salinity Strategy (Table 5). Many recent reports and publications concerning

¹ See Peck (2000) for an early example using SWWMP data from Coyrecup Lake.

on-ground works and site-specific investigations in these catchments may be found on or via the DBCA website¹. They include the following²: Bourke (2011), Cale (2013a), Drake *et al.* (2014), Farmer *et al.* (2002), Gibson *et al.* (2005), Hearn *et al.* (2013), Higbid (2012), Hipsey *et al.* (2011), Keighery *et al.* (2002), Lizamore (2015), Metcalf (2013), Pinder *et al.* (2012b), Rutherford *et al.* (2015), Smith, M.G. (2010), Smith, M.J. *et al.* (2016), Vogwill *et al.* (2010) and Wallace (2012).

Recreation and Threatened Species

Readers' attention is also drawn to Appendices 2 & 3 of the 2014 annual SWWMP report (Lane *et al.* 2015b), which relate to recreational use of SWWMP wetlands, and Appendix 4 (also of the 2014 report), concerning threatened vertebrate fauna and SWWMP wetlands.

4. ACKNOWLEDGEMENTS

The authors wish to thank the many people who have participated in SWWMP or assisted this program in other ways over the past 39 years.

Most SWWMP data have been collected by the authors of this report and by G.B. Pearson (retired from DEC in Feb 2008) and D.R. Munro (retired from CALM in May 1991). Bill Muir, Brent Johnson and Sue Elscot each conducted a number of monitoring runs between 2000 and 2007. Keith Morris and Greg Keighery are thanked for making Brent and Bill available for this work. Ian Wheeler assisted with SW sector monitoring runs in 2005, 2007 and 2012–2015 and David Cale conducted the SE run in September 2013. Roger Hearn, Brad Barton and Adrian Pinder are thanked for their assistance. Cherie Kemp (DBCA Busselton) assisted with SW sector monitoring runs in a voluntary capacity in 2015 and 2016 and is also thanked.

In early years, principally the 1970s and 1980s, some data were collected by (in alphabetic order) Laurie Anderson, Margaret Brock, Bob Burking, Barry Carson, P. Conedera, R. Daniels, Ainsley Darcy-Evans, F. Dart-Kelly, G. Davies, G. Drew, M. Ellis, Phil Fuller, A. Goudie, Malcolm Graham, Stuart Halse, Sue Harrington, R. Heathering, Stephen Hopper, David James, Roger Jaensch, Chris Johns, D. Jones, R. Kenney, Peter Lambert, L. Martin, Joan Merrifield, Kingsley Miller, Susan Moore, Ray Motteram, Bill Muir, N. Plowman, Chris Robinson, Leon Silvester, Ray Smith, Andrew Storey, Ken Wallace, A. Watson, Andy Williams, D. Yates and Ken Youngson.

Numerous other volunteers have also assisted the authors during field trips. These have included Jeff Anderson, Greg Banfield, Mathilde Breton, Jenny Clark, Geoff Hansen, Floyd Irvine, Nicole Lincoln, Ken Loughton and John Winchcombe. Grant Pearson was also assisted by Ted Costello, Tom Coughran, Wally Newman, Jen Pearson, Rebecca Pearson, Emma Pearson, Desmond Pratt, Laurie Prestage, Veronique Serieyx-Lane, Neville Watts and Caelin Winchcombe.

Roger Schulz and Jenny McGuire of ChemCentre (formerly the Chemistry Centre of Western Australia within the WA Department of Mines and Petroleum) supervised the analysis of many water samples and provided much valuable advice.

Bob McCarthy of Landgate (formerly known as Department of Land Information) provided invaluable advice and assistance concerning surveying of depth gauges, installation of Bench Marks and connection to Australian Height Datum at all but a few SWWMP wetlands. He also provided invaluable advice and assistance in the design and supervision of bathymetric surveys of many of the wetlands listed in Table 6 of this report. Brian Hugessen, Lindsey Schuiling and Doug Hardman of Landgate also made valuable contributions.

Wilfe Lehre, Nick Caputi, Norman Hall, Paul Gioia and Russell Marks (Greenbase Consulting) programmed a multitude of computers for the storage, analysis and reporting of SWWMP data over three decades. Matt Williams of DBCA provided statistical advice concerning trends analysis of SWWMP data to 2000 (reported in Lane *et al.* 2004).

John Lizamore and Grace Patorniti of DPaW/DBCA provided helpful information concerning recent management of Warden and Thomsons lakes respectively. John also provided valuable advice regarding determination of salinity of hypersaline waters at Lake Warden.

Former DEC Director General Keiran McNamara and former DEC/DPaW Natural Resources Branch Manager Ken Wallace had lead roles in securing the funds needed for SWWMP to continue beyond 1996 and for all data collected since commencement of the program to be secured, stored, analysed and reported.

SWWMP has been entirely funded by the Government of Western Australia through the Department of Biodiversity and Attractions (1st July 2017 onwards) and its predecessors the Department of Parks and Wildlife (1st July 2013 to 30th June 2017), the Department of Environment and Conservation (2006 to 30th June 2013), the Department of Conservation and Land Management (1985–2006) and the Department of Fisheries and Wildlife (1977–1985).

The Commonwealth of Australia's Bureau of Meteorology is the source and copyright holder of the rainfall maps presented in this report as Figures 2–7. These maps are presented with permission of the Bureau.

¹ https://www.dpaw.wa.gov.au/management/wetlands/recovery-catchments/210-recovery-catchments-further-information?showall=1 (on 10Feb2017). If this link fails, try emailing library@dbca.wa.gov.au for guidance.

² This is a *small sample* of recent reports and publications authored by former and current employees of DPaW and its predecessors DEC and CALM. One citation is provided per principal author, with the aim of introducing the reader to these authors and an example of their NDRC-related work. These are not necessarily the most significant or most recent NDRC-related publications by these authors.

5. REFERENCES¹

ANCA (1996). A Directory of Important Wetlands in Australia, 2nd edition. Australian Nature Conservation Agency, Canberra. 964pp. Anon. (1976). Lake Dumbleyung. Nature Walkabout 12(1):16-17.

Anon. (2013). Water supplementation for Thomsons Lake Nature Reserve: Review of the 2012 Supplementation Program. Unpublished report provided by G. Patorniti of WA Department of Parks & Wildlife. 6pp.

Anon. (2014). Water supplementation for Thomsons Lake Nature Reserve: Review of the 2013 Supplementation Program. Unpublished report provided by G. Patorniti of WA Department of Parks & Wildlife. 6pp.

ARL (1992). Survey of the macroinvertebrate fauna and water chemistry of permanent lakes of the south coast of Western Australia. Report ARL 022 prepared by the Aquatic Research Laboratory, Department of Zoology, University of Western Australia, for the WA Department of Conservation & Land Management.

Arnold, J.M. (1990a). Jenny Arnold's Wetlands Resource Book. Chapters 5-6: Wetlands of the Northern and Eastern Gnangara Mound and Eastern Wanneroo Wetlands. Bulletin 266. Environmental Protection Authority and Water Authority of Western Australia, Perth.

Arnold, J.M. (1990b). Jenny Arnold's Wetlands Resource Book. Chapter 7: Wanneroo Linear Lakes. Bulletin 266. Environmental Protection Authority and Water Authority of Western Australia, Perth.

Arnold, J.M. (1990c). Jenny Arnold's Wetlands Resource Book. Chapters 9-11: East Beeliar Wetlands. Wetlands of the South West Corridor and of the Rockingham Plain. Bulletin 266. Environmental Protection Authority and Water Authority of Western Australia, Perth

Arnold, J.M. (1990d). Jenny Arnold's Wetlands Resource Book. Chapters 12-15: East Beeliar Wetlands. Wetlands of the Eastern Coastal Plain and of the Inner Central Suburban Area. Wetlands of the Rivers and Estuaries and of the Serpentine Region. Bulletin 266. Environmental Protection Authority and the Water Authority of Western Australia, Perth.

Auditor General (2006). Auditor General's Report: Management of Ramsar wetlands in Western Australia. Report 9. Auditor General for Western Australia. 28pp.

Bamford, M., Watkins, D., Bancroft, W., Tischler, G. & Wahl, J. (2008). *Migratory Shorebirds of the East Asian - Australasian Flyway; Population Estimates and Internationally Important Sites*. Wetlands International - Oceania. Canberra. 239pp.

Barrett, G., Silcocks, A., Barry, S., Cunningham, R. & Poulter, R. (2003). *The New Atlas of Australian Birds*. Royal Australasian Ornithologists Union, Melbourne.

Beggs, R. (2014). Hydroclimatological change in Lake Clifton. Master of Environmental Science Thesis. University of WA. 45pp.

Blakers, M., Davies, S.J.J.F. & Reilly, P.N. (1984). The Atlas of Australian Birds. Melbourne University Press.

BoM & CSIRO (2016). State of the Climate 2016. Bureau of Meteorology and CSIRO publication. 22pp.

Bourke, L. J. (2011). A hydrogeochemical investigation of the surface water and groundwater interactions of a semi-arid wetland system, Western Australia. Masters of Science (Hydrogeology) Dissertation, University of Western Australia.

Buchanan, B. (2005). Broadwater Nature Reserve – a challenge for members. WA Bird Notes 114:22-23.

Burbidge, A.H. & Craig, M. (1996). Lake McLarty: an important Ramsar wetland. WA Bird Notes 78:10-13.

Cale, D.J. (2008). Wetland survey of the Lake Bryde natural diversity recovery catchment: waterbirds, aquatic invertebrates and water chemistry. Report of WA Department of Environment & Conservation. 40pp.

Cale, D. (2013a). A comparison of waterbird and invertebrate communities present following summer rainfall events in 2006 and 2012, in wetlands of the Lake Bryde Natural Diversity Recovery Catchment. WA Department of Parks & Wildlife. 40pp.

Cale, D.J. (2013b). Wetland Biodiversity Monitoring Program: Towerrining Lake fauna and water chemistry datasets, 19997-2012. WA Department of Environment & Conservation, Perth. Accessed 10/06/2015 from Department of Parks & Wildlife Library in-house electronic 'Conservation Catalogue'.

Cale, D.J. & Halse, S.A. (2004a-u). Salinity Action Plan Wheatbelt Wetlands Monitoring Programme: Altham, Ardath, Bennetts, Blue Gum, Bryde, Campion, Coomalbidgup, Coomelberrup, Coyrecup, Eganu, Fraser, Logue, Noobijup, Paperbark, Parkeyerring, Pleasant View, Ronnerup, Towerrinning, Walyormouring, Wheatfield and Yaalup waterbirds. A series of 21 waterbirds pamphlets published by WA Department of Environment & Conservation, Perth.

Cale, D.J. & Halse, S.A. (2006a-u). Altham, Ardath, Bennetts, Blue Gum, Bryde, Campion, Coomalbidgup, Coomelberrup, Coyrecup, Dumbleyung, Eganu, Fraser, Logue, Noobijup, Paperbark, Pleasant View, Ronnerup, Towerrinning, Walyormouring, Wheatfield and Yaalup waterbirds. A series of 21 waterbird pamphlets published by the WA Department of Environment & Conservation, Perth.

Cale, D.J., Halse, S.A. & Walker, C.D. (2004). Wetland monitoring in the wheatbelt of south-west Western Australia: site descriptions, waterbird, aquatic invertebrate and groundwater data. Conservation Science Western Australia 5(1):20–136.

Cale, D., Lyons, M., McCormick, C., Pinder, A. & Walker, C. (2010). State Salinity Strategy wetland biodiversity monitoring report: Lake Eganu 1998 to 2007. WA Department of Environment & Conservation. 40pp.

Most references relate to the short descriptions of noteworthy changes, apparent trends, values at risk, etc., that we presented in previous annual SWWMP reports (to 2014; Lane *et al.* 2015b). In order to reduce preparation time, those descriptions have been omitted from this report.

- Cale, D.J., McCormick, C., Lyons, M.N. & Pinder, A.M. (2011). State Salinity Strategy wetland biodiversity monitoring report: Lake Wheatfield 1997 to 2009. WA Department of Conservation & Environment. 62pp.
- Cale, D.J. & Pinder, A.M. (2014). *Understanding the responses of aquatic fauna to altered hydrology in Wheatbelt wetlands*. Information Sheet 80/2014. Science & Conservation Division, WA Department of Parks & Wildlife. 2pp. http://www.dpaw.wa.gov.au/images/documents/about/science/pubs/infosheets/sdis080.pdf
- CALM (2004). Water Supplementation Operational Management Plan for Thomsons Lake Nature Reserve. WA Department of Conservation and Land Management, Perth.
- CALM (2005). Beeliar Regional Park Proposed Final Management Plan 2005-14. Management Plan 57 prepared by the WA Department of Conservation and Land Management for the Conservation Commission of Western Australia.
- CCWA (2009). Yalgorup National Park Management Plan 1995-2005. Performance Assessment Report. Conservation Commission of Western Australia, CRMPPA 02/08. 33+pp.
- CCWA (2014). *Salinity management in the south-west of Western Australia*. Conservation Commission of Western Australia, Assessment number: IBPA–01/14. 37+pp.
- Clarke, A.G., Lane, J.A.K. & Jaensch, R.P. (2011). Surveys of waterbirds in selected wetlands of south-western Australia in springsummer 2009-10, with further assessment of changes in habitat and waterbird usage over 2-3 decades. WA Department of Environment and Conservation. 101pp.
- Davies, S. (2010). An investigation of the cause and effects of increased salinity in a freshwater coastal wetland: Lake Davies, Western Australia. Report submitted for unit ENV421 Environmental Science Project for Degree of Bachelor of Environmental Science, Murdoch University, May 2010.
- Davis, J., Froend, R., Hamilton, D., Horwitz, P., McComb, A., Oldham, C. & Thomas, D. (2001). *Environmental Water Requirements to Maintain Wetlands of National and International Importance*. Environmental Flows Initiative Technical Report No. 1. Environment Australia, Canberra.
- DEC (2008). Lake McLarty Nature Reserve Management Plan. Management Plan No 60. WA Department of Environment & Conservation. 68pp.
- DEC (2009a). Resource Condition Report for a Significant Western Australian Wetland: Lake Gore. WA Department of Environment & Conservation. 14pp.
- DEC (2009b). Resource Condition Report for a Significant Western Australian Wetland: Lake Guraga. WA Department of Environment & Conservation. 34pp.
- DEC (2009c). Resource Condition Report for a Significant Western Australian Wetland: Lake Logue. WA Department of Environment & Conservation, Perth. 41pp.
- DEC (2009d). Water Supplementation for Thomsons Lake Nature Reserve: review of the 2008 Supplementation Program. Unpublished report of the WA Department of Environment and Conservation. 6pp.
- DEC (2012). Water Supplementation for Thomsons Lake Nature Reserve: review of the 2011 Supplementation Program. Unpublished report of the WA Department of Environment and Conservation. 6pp.
- DEC (2013). Quokka (Setonix brachyurus) Recovery Plan. Western Australian Wildlife Management Program No. 56. WA Department of Environment & Conversation, 29pp.
- de Tores, P.J., Hayward, M.W., Dillon, M.J. & Brazell, R. (2007). Review of the distribution, causes for the decline and recommendations for management of the quokka, Setonix brachyurus (Macropodidae: Marsupialia), an endemic macropod marsupial from south-west Western Australia. Conservation Science Western Australia 6(1):13-73.
- Dortch, C.E. (1996). Prehistory down under: Archaeological investigations of submerged Aboriginal sites at Lake Jasper, Western Australia. Antiquity 70:116-123.
- Drake, P. L., McCormick, C.A. & Smith, M.J. (2014). Controls of soil respiration in a salinity-affected ephemeral wetland. Geoderma 221–222: 96-102.
- Durell, G., Nicholson, N. & McNight, R. (2010). *Triple test: recovering natural biodiversity at Toolibin Lake and Lake Bryde*. Landscope 25(4):51-55.
- Elscot, S.V., Lane, J.A.K., Clarke, A.G. & Muir, W.P. (2009). Nomination and improved documentation of nationally important wetlands in under-represented IBRA regions in Western Australia. WA Department of Conservation & Land Management. 77pp.
- Environment Australia (2001). A Directory of Important Wetlands in Australia, 3rd Edition. Environment Australia, Canberra. ['http://www.environment.gov.au/topics/water/water-our-environment/wetlands/australian-wetlands-database/directory-important' in June 2015]. See also ANCA (1996).
- Farmer, D., Stanton, D. & Coles, N.A. (2002) Lake Bryde recovery catchment: surface water assessment and recommendations. WA Departments of Conservation & Land Management and Agriculture. 88pp.
- Froend, R.H. & McComb, A.J. (1991). An account of the decline of Lake Towerrinning, a wheatbelt wetland. J. Roy. Soc. West. Aust. 74:123-28.
- Frost, F.M., Hamilton, B., Lloyd, M. & Pannell, D.J. (2001). Salinity: a new balance. The report of the Salinity Taskforce established to review salinity management in Western Australia. WA Government, Perth.
- Garstone, R. (197?). Birds of the Great Southern: a checklist of birds of the Great Southern area of Western Australia. Perth.

- Gibson, N., Keighery, G.J. & Lane, J.A.K. (2004). Five years of monitoring of the Lake Muir-Unicup wetland system, south-western Australia. J. Roy. Soc. W.A. 87:29-33.
- Gibson, N., Keighery, G.J., Lyons, M.N. & Keighery, B.J. (2005). Threatened plant communities of Western Australia. 2, the seasonal clay-based wetland communities of the south west. Pacific Conservation Biology 11: 287–301.
- Government of Western Australia (1990). Wetlands nominated by the Government of Western Australia for inclusion on the List of Wetlands of International Importance, Ramsar Convention. Nominating document prepared by WA Department of Conservation and Land Management, Perth. 43pp.
- Government of Western Australia (1996a). Western Australian Salinity Action Plan. Report to the Minister for Primary Industry and the Minister for the Environment prepared by the Chief Executive Officers of Agriculture Western Australia, Department of Conservation and Land Management, Department of Environmental Protection and Water and Rivers Commission, November 1996.
- Government of Western Australia (1996b). Salinity: a situation statement for Western Australia. Report to the Minister for Primary Industry and the Minister for the Environment prepared by the Chief Executive Officers of Agriculture Western Australia, the Department of Conservation and Land Management, the Department of Environmental Protection and the Water and Rivers Commission, November 1996.
- Government of Western Australia (2000). Wetlands nominated by the Government of Western Australia for inclusion on the List of Wetlands of International Importance, Ramsar Convention. Nominating document prepared by WA Department of Conservation and Land Management, Perth. 48pp.
- Government of Western Australia (2002). *Salinity: a new balance*. Government's response to the Salinity Taskforce report of 2001 (Frost *et al.* 2001). Government of Western Australia, Perth.
- Halse, S.A. (1987). Probable effect of increased salinity on the waterbirds of Lake Toolibin. WA Department of Conservation & Land Management Technical Report 15. 31pp.
- Halse, S.A., Cale, D.J., Jasinska, E.J. & Shiel, R.J. (2002). Monitoring change in aquatic invertebrate biodiversity: sample size, faunal elements and analytical methods. Aquatic Ecology 36:395-410.
- Halse, S.A., Jaensch, R.P., Munro, D.R. & Pearson, G.B. (1990). *Annual waterfowl counts in south-western Australia 1988/89*. WA Department of Conservation & Land Management Technical Report No.25. 43pp.
- Halse, S.A., Pearson, G.B. & Patrick, S. (1993). Vegetation of depth-gauged wetlands in nature reserves of south-west Western Australia. WA Department of Conservation & Land Management Technical Report No.30. 146pp.
- Halse, S.A, Pearson, G.B, Vervest, R.M. & Yung, F.H. (1995). Annual waterfowl counts in south-west Western Australia 1991/92. CALMScience 2(1): 1-24.
- Hearn, R.W., Taylor, P. & Wheeler, I. (2013). Report on waterbird counts for several lakes in and near the Muir-Byenup System Ramsar site, Western Australia, December 2008 January 2010. WA Department of Environment & Conservation. 80pp.
- Highid, J. (2012). Captivating claypans: Drummond Natural Diversity Recovery Catchment. Landscope 27(4): 40-42.
- Higbid, J., Lizamore, J. & Pinder, A. (2014). The shorebirds are back in town. Landscope 30(1):44-49.
- Hipsey, M.R., Vogwill, R., Farmer, D. & Busch, B.D. (2011). A multi-scale ecohydrological model for assessing floodplain wetland response to altered flow regimes. 19th International Congress on Modelling and Simulation, Perth, Australia.
- Hooper, K., & Wallace, K. (1994). Recovering Lake Toolibin. Landscope 10(1):41-44.
- Hope, P., Abbs, D., Bhend, J., Chiew, F., Church, J., Ekström, M., Kirono, D., Lenton, A., Lucas, C., McInnes, K., Moise, A., Monselesan, D., Mpelasoka, F., Timbal, B., Webb L. & Whetton, P. (2015). Southern and South-Western Flatlands Cluster Report, Climate Change in Australia Projections for Australia's Natural Resource Management Regions: Cluster Reports, eds. Ekström, M. et al., CSIRO and Bureau of Meteorology, Australia.
- Jaensch, R.P. (1992a). Fishes in wetlands on the south coast of Western Australia. Report for WA Department of Conservation & Land Management. 109pp.
- Jaensch, R.P. (1992b). Waterbirds in wetlands on the south coast of Western Australia, Summer 1991-2. Report for WA Department of Conservation & Land Management. c.162pp.
- Jaensch, R.P. (1993a). Waterbirds breeding in Spring 1992 in wetlands on the south coast of Western Australia. Report for WA Department of Conservation & Land Management. c.66pp.
- Jaensch, R.P. (1993b). A survey of frogs in wetlands on the south coast of Western Australia. Report for WA Department of Conservation & Land Management. c.45pp.
- Jaensch, R.P., Clarke, A.G. & Lane, J.A.K. (2009). Surveys of waterbirds in selected wetlands of south-western Australia in springsummer 2008-9, with an assessment of changes in habitat and waterbird usage over 2-3 decades. Report by Wetlands International – Oceania, Brisbane, to WA Department of Environment and Conservation. 78pp.
- Jaensch, R., Merrifield, J. & Raines, J. (1993). Waterbirds of south-western Australia: Highest numbers counted, 1981-1992. WA Bird Notes Supplement. 6pp.
- Jaensch, R.P. & Vervest, R.M. (1987). Observations. Western Australian Bird Notes No. 41 p.2.
- Jaensch, R.P & Vervest, R.M (1988a). Waterbirds in the eastern Muir wetlands, 1986-1987. Royal Australasian Ornithologists Union Report 47. 21pp.
- Jaensch, R.P. & Vervest, R.M. (1988b). *Ducks, swans and coots in south-western Australia: the 1988 count and recommendations.* Royal Australasian Ornithologists Union Report 46. 26pp.

- Jaensch, R.P. & Vervest, R.M. (1989). Breeding colonies of the Great Egret in Western Australia, 1986-88. Royal Australasian Ornithologists Union Report 33. 23pp.
- Jaensch, R.P., Vervest, R.M. & Hewish, M.J. (1988). Waterbirds in nature reserves of south-western Australia 1981-1985: Reserve accounts. Royal Australasian Ornithologists Union Report 30. 290pp.
- Jaensch, R.P. & Watkins, D. (1999). Nomination of additional Ramsar wetlands in Western Australia. Report by Wetlands International Oceania to the Western Australian Department of Conservation and Land Management. 291pp.
- Johnstone, R.E. & Storr, G.M. (1998). *Handbook of Western Australian Birds. Vol. 1 Non-Passerines (Emu to Dollarbird)*. Western Australian Museum, Perth.
- Jones, S., Lacey, P. & Walshe, T. (2009). A dynamic hydrological Monte Carlo simulation model to inform decision-making at Lake Toolibin, Western Australia. Journal of Environmental Management 90(5):1761-1769.
- Keighery G.J., Gibson, N., Webb, A. & Muir, W.P. (2002). A biological survey of the agricultural zone: vegetation and vascular flora of Drummond Nature Reserve. Conservation Science Western Australia 4(1): 63–78.
- Knott, B., Bruce, L., Lane, J., Konishi, Y. & Burke, C. (2003). Is the salinity of Lake Clifton (Yalgorup National Park) increasing? J. Roy. Soc. West. Aust. 86:119-122.
- Kusumastuti, D.I. (2006). Effects of threshold nonlinearities on the transformation of rainfall to runoff to floods in a lake-dominated catchment system. PhD Thesis of the University of Western Australia.
- Lane, J.A.K. (1981). Waterbird survey commissioned. SWANS [State Wildlife Advisory News] 11(3):11-14.
- Lane, J.A.K. (1985). Important aspects of duck hunting in Australia, with particular reference to Western Australia. In: Proceedings of the Birds and Man Symposium held in Johannesburg, 10-15 April 1983. Witwatersrand Bird Club, Johannesburg, pp. 281-307.
- Lane, J.A.K. (1990). Swamped with birds. Landscope 5(2):17-22.
- Lane, J.A.K., Clarke, A.C, Pearson, G.B. & Winchcombe, Y.C. (2007). Waterbirds of the Vasse-Wonnerup wetlands in 1998-2000, including Ramsar status and comparisons with earlier data. Department of Environment and Conservation report. 51pp.
- Lane, J.A.K., Clarke, A.G. & Winchcombe, Y.C. (2010). South West Wetlands Monitoring Program Report 1977-2009. WA Department of Environment & Conservation, Busselton. 148pp.
- Lane, J.A.K., Clarke, A.G. & Winchcombe, Y.C. (2011). South West Wetlands Monitoring Program Report 1977-2010. WA Department of Environment & Conservation, Busselton. 156pp.
- Lane, J.A.K., Clarke, A.G. & Winchcombe, Y.C. (2013a). South West Wetlands Monitoring Program Report 1977-2011. WA Department of Environment & Conservation, Busselton. 158pp.
- Lane, J.A.K., Clarke, A.G. & Winchcombe, Y.C. (2013b). South West Wetlands Monitoring Program Report 1977-2012. WA Department of Parks & Wildlife, Busselton. 168pp.
- Lane, J.A.K., Clarke, A.G. & Winchcombe, Y.C. (2015a). South West Wetlands Monitoring Program Report 1977-2013. WA Department of Parks & Wildlife, Busselton. 174pp.
- Lane, J.A.K., Clarke, A.G. & Winchcombe, Y.C. (2015b). South West Wetlands Monitoring Program Report 1977-2014. WA Department of Parks & Wildlife, Busselton. 181pp.
- Lane, J.A.K., Clarke, A.G. & Winchcombe, Y.C. (2016a). Water levels and rainfalls of 14 south-western Australian wetlands: Continuous recordings from 2009-2015. WA Department of Parks & Wildlife, Busselton. 46pp.
- Lane, J.A.K., Clarke, A.G. & Winchcombe, Y.C. (2016b). South West Wetlands Monitoring Program Report 1977-2015. WA Department of Parks & Wildlife, Busselton. 181pp.
- Lane, J.A.K., Clarke, A.G., Winchcombe, Y.C., Pearson, G.B., Muir, W.P., Johnson, B.W. & Elscot, S.V. (2009a). *South West Wetlands Monitoring Program Report 1977-2007*. WA Department of Environment & Conservation, Busselton. 331pp.
- Lane, J.A.K., Clarke, A.G., Winchcombe, Y.C., Pearson, G.B., Muir, W.P., Johnson, B.W. & Elscot, S.V. (2009b). South West Wetlands Monitoring Program Report 1977-2008. WA Department of Environment & Conservation, Busselton. 142pp.
- Lane, J.A.K., Hardcastle, K.A., Tregonning, R.J. & Holtfreter, G.J. (1997). Management of the Vasse-Wonnerup Wetland System in Relation to Sudden, Mass Fish Deaths. Unpublished report for the Vasse Estuary Technical Working Group. WA Department of Conservation & Land Management, Busselton.
- Lane, J.A.K., Pearson, G.B., Clarke, A.G., Winchcombe, Y.C. & Munro, D.R. (2004). *Depths and salinities of wetlands in south-western Australia:* 1977-2000. WA Department of Conservation & Land Management, Busselton. 129pp.
- Lane, J.A.K., Winchcombe, Y.C. & Clarke, A.G. (2015c). Thirty year (1981-2010) trends in depths and rainfalls of south-western Australian wetlands. WA Department of Parks & Wildlife, Busselton. 108pp.
- Lane, J.A.K., Winchcombe, Y.C. & Clarke, A.G. (2016c). Salinity profiling of Lake Jasper, south-western Australia, in November 2015. WA Department of Parks & Wildlife, Busselton. 26pp.
- Lizamore, J. (2015). Lake Wheatfield gravity pipeline discharge review. Report for WA Department of Parks & Wildlife. 5pp.
- Lizamore, J., Simons, J., Davies, S., Pinder, A. & Vogwill, R. (2013). *Managing and adapting to secondary salinity and altered hydrology in a Ramsar listed lake suite: Lake Warden wetland system case study*. Abstract of Paper presented at the WA State Coastal Conference, Balancing communities and coasts, Esperance, 2013. WA Department of Parks & Wildlife. pp.1-2.
- Lyons, M.N., Halse, S.A., Gibson, N., Cale, D.J., Lane, J.A.K., Walker, C.D., Mickle, D.A. & Froend, R.H. (2007). *Monitoring wetlands in a salinizing landscape: case studies from the wheatbelt region of Western Australia*. Hydrobiologia 591:147–164.

- Marchant, S. & Higgins, P.J. (Eds) (1993). *Handbook of Australian, New Zealand, & Antarctic Birds. Vol. 2, Raptors to Lapwings.*Oxford University Press, Melbourne.
- Marimuthu, S., Reynolds, D. & Gal La Salle, C. (2005). A field study of hydraulic, geochemical and stable isotope relationships in a coastal wetlands system. Journal of Hydrology 315:93-116.
- Metcalf, S.J. & Wallace, K.J. (2013). Ranking biodiversity risk factors using expert groups Treating linguistic uncertainty and documenting epistemic uncertainty. Biological Conservation 162: 1–8.
- Morgan, D.L., Beatty, S.J., Klunzinger, M.W., Allen, M.G. & Burnham, Q.F. (2011). A field guide to freshwater fishes, crayfishes, & mussels of south-western Australia. South East Regional Centre for Urban Landcare (SERCUL), Perth.
- Peck, A.J. (2000). Salt lake hydrology: potential impact of drainage schemes. Paper presented at Hydro 2000, 3rd International Hydrology and Water Resources Symposium, 20-23 November 2000, Perth, Western Australia.
- Pickering (2012). Summary of the Bittern project 2011/12. Western Australian Bird Notes No. 142. pp.16-17.
- Pickering (2013). Australasian Bittern in Southwest Australia. Unpublished report by Robyn Pickering of 'Birdlife Australia' dated March 2013. 120pp.
- Pinder. A, Cale, D., Halse, S. & Leung, A. (2012a). Waterbird monitoring of the Warden and Gore wetlands in November 2010 and February 2011. WA Department of Environment & Conservation. 55pp.
- Pinder, A., Cale, D., Halse, S. & Quinlan, K. (2012b). Waterbird monitoring of the Warden and Gore wetlands in December 2011 and February 2012. WA Department of Environment & Conservation. 56pp.
- Pinder, A., Cale, D. & Lizamore, J. (2013). *Restore it and they will come?* Hydrology and waterbirds in the Lake Warden wetlands. Abstract of paper presented at the WA State Coastal Conference, Balancing communities and coasts, Esperance, 2013. WA Department of Parks & Wildlife. 1p.
- Pinder, A., Cale, D, & Quinlan, K. (2015). 2015 update on monitoring of waterbirds of the Warden and Gore wetland systems (2006 to 2015). WA Department of Parks and Wildlife, Kensington, WA. 23pp.
- Pinder, A., Lane, J., Lyons, M. & Cale, D. (2015). Aquatic fauna of the seasonal wetlands in Wandoo National Park. Digital presentation at the Clay-Based Wetlands Workshop, held at the Margaret Forrest Centre, John Forrest National Park, on 13 Nov 2015.
- Pinder, A. & Lizamore, J. (2012). Change in waterbird communities of the Warden wetlands. WA South Coast Shorebird Network Newsletter 4, pp.2-3.
- Ramsar Secretariat (2013). The Ramsar List of Wetlands of International Importance (http://www.ramsar.org/cda/en/ramsar-documents-list/main/ramsar/1-31-218_4000_0) accessed Sept 2013.
- Robertson, D. & Massenbauer, T. (2005). Applying hydrological thresholds to wetland management for waterbirds, using bathymetric surveys and GIS. MODSIM Conference Proceedings, Melbourne.
- Robinson, C.J. (1992). Survey and inventory of the flora of wetlands of the south coast of Western Australia. Report prepared for WA Department of Conservation & Land Management. c.190pp.
- Rockwater (2015). *Muir-Byenup peat wetland investigation. Bore completion and wetland analyses report.* Rockwater Hydrogeological & Environmental Consultants Report No. 72.223/15/01 for WA Department of Parks & Wildlife. c.51pp.
- Rutherford, J., Ferguson, K., Horsfield, N. & Romero-Segura, M. (2015). *Hydrology Program Review 1977-2015: Toolibin Lake Natural Diversity Recovery Catchment*. Department of Parks & Wildlife Hydrology Report WCP-HR-2015-002. 65pp.
- Rutherford, J. (in prep.). An assessment of dominant physico-chemical processes sustaining key peat wetlands in the Muir-Byenup Catchment. WA Department of Parks & Wildlife, Wetlands Conservation Program Hydrology report WCP-HR-2015-XXX
- Sim, L., Nowicki, A., Pinder, A., Prideaux, C., Cale, D. & Coote, M. (2008). *Trialling a framework and indicators for wetland extent, distribution and condition in Western Australia*. Final report to the National Land and Water Resources Audit. WA Department of Environment & Conservation. 81pp.
- Smith, M.D., Goater, S.E., Reichwaldt, E.S., Knott, B. & Ghadouani, A. (2010). Effects of recent increases in salinity and nutrient concentrations on the microbialite community of Lake Clifton (Western Australia): are the thrombolites at risk? Hydrobiologia DOI 10.1007/s10750-010-0246-3
- Smith, M.G. (2010). Hydrogeology of the Lake Muir-Unicup catchment, Western Australia: an ecologically important area experiencing hydrologic change. PhD Thesis. Curtin University. 273pp.
- Smith, M.G. & Hearn, R.W. (2006). The Lake Muir-Unicup catchment: clarifying the geology. In Regolith 2006 Consolidation and Dispersion of Ideas. Proceedings of the CRC LEME Regolith Symposium, November 2006, South Australia, eds R.W. Fitzpatrick & P. Shand. pp. 322-325.
- Smith, M.J., Wagner, C., Wallace, K.J., Pourabdollah, A., & Lewis, L. (2016). The contribution of nature to people: Applying concepts of values and properties to rate the management importance of natural elements. Journal of Environmental Management 175: 76-86.
- Sommer, B. & Horwitz, P. (2001). Water quality and macroinvertebrate response to acidification following intensified summer droughts in a Western Australian wetland. Mar. Freshwater Res. 52:1015-21.
- State Salinity Council (2000a). Natural Resource Management in Western Australia The Salinity Strategy. Government of Western Australia.
- State Salinity Council (2000b). Natural Resource Management in Western Australia Salinity Actions. Government of Western Australia.

- Vogwill, R., Drake, P., Noorduijn, S.L. & Coleman, B.F. (2010). *Toolibin Lake 2010, combining hydrogeology, remote sensing and plant ecophysiology to explain the response to management interventions.* Groundwater, Canberra, Australia.
- Walker, C. (2000). [Salinity Action Plan wetland monitoring sites: piezometer locations]. Geo & Hydro Environmental Management. 74pp. [Hardcopy held by Department of Parks & Wildlife Library, Kensington].
- Wallace, K.J. (2001). State Salinity Action Plan 1996: Review of the Department of Conservation and Land Management's programs, January 1997 to June 2000. WA Department of Conservation & Land Management, Perth.
- Wallace, K. J. (2012). Values: drivers for planning biodiversity management. Environmental Science & Policy 17: 1-11.
- Wallace, K., Connell, K., Vogwill, R., Edgely, M., Hearn, R., Huston, R., Lacey, P., Massenbauer, T., Mullan, G., & Nicholson, N. (2011). *Natural Diversity Recovery Catchment Program: 2010 Review.* WA Department of Environment and Conservation, Perth.
- Wallace, K. & Lloyd, C. (2008). *Managing salinity and water for conservation outcomes*. In Proceedings, 2nd International Salinity Forum: Salinity, water and society global issues, local action, 31 March 3 April 2008. Adelaide, South Australia. http://www.internationalsalinityforum.org/14_final.html
- Walshe, T. & Massenbauer, T. (2008). Decision-making under climatic uncertainty: A case study involving an Australian Ramsar-listed wetland. Ecological Management & Restoration 9(3):202-208.
- Williams, W.D. (1986). Conductivity and salinity of Australian salt lakes. Australian Journal of Marine & Freshwater Research 37:177-182
- Wroe, R. (2011). Hydrogeology of Noobijup lake, Muir-Unicup Catchment, Western Australia: Implications for environmental water requirements. Honours Project, School of Earth & Environment, University of WA. 158pp.

PHOTOS

Readers are referred to the 2014 annual SWWMP report (Lane *et al.* 2015b) for a selection of photographs concerning most aspects of SWWMP.

TABLES

Table 1. Monitored wetlands, codes, coordinates, tenure, Local Government Authorities and monitoring periods. This Table includes all wetlands ('current' and 'historical') regularly monitored at any time since commencement of the South West Wetlands Monitoring Program in 1977, sorted alphabetically by wetland name.

Wetland Name ¹	Code	Easting ²	Northing ²	Zone	Tenure ⁴	Local Government Authority	Period monitored ^{5,6,7}
Ace ⁸	ACE	758029	6344741	50	CPCWA	Lake Grace	7/80 - 5/85, 4/00
Albany 26385 ^{9,13}	ALB1	606041	6148594	50	CPCWA	Albany	5/81 - 5/85, 9/98 onwards
Albany 27157 ¹³	ALB2	618826	6147490	50	CPCWA	Albany	3/80 - 5/85, 9/08, 9/09 onwards
Altham ¹⁰	ALTH	634562	6302593	50	CPCWA	Kent	7/80 - 11/91, 4/00 onwards
Anderson	ANDE	588666	6217158	50	CPCWA	Tambellup	5/81 - 3/92, 9/00 onwards
Angove	ANGO	605850	6132590	50	CPCWA	Albany	11/79 - 5/85, 9/90, 4/00
Ardath	ARDA	609068	6448377	50	CPCWA	Bruce Rock	9/99 onwards
Atkins Yate	ATKI	750023	6330530	50	Private	Lake Grace	4/00 onwards
Bambun	BAMB	394880	6522829	50	CPCWA	Gingin	5/79 onwards
Bennetts	BENN	742440	6314572	50	CPCWA	Lake Grace	9/92 onwards
Beverley ¹¹	BEVE	514297	6432612	50	CPCWA / LGA	Beverley / Brookton / Quairading	6/78 onwards
Biddy	BIDD	682152	6344888	50	CPCWA	Lake Grace	7/82 - 5/85, 9/91 - 1/93, 4/00, 7/09
Big Boom ^{3,13}	BIGB				UCL	Esperance	9/12 onwards
Blue Gum	BLUE	401231	6615183	50	Private	Moora	11/99 – 11/10
Boat Harbour 1	BOA1	508245	6124962	50	CPCWA	Denmark	8/91 onwards
Bokan	BOKA	549253	6349883	50	CPCWA	Narrogin	7/79 - 5/85,11/08
Boyup Brook 18239 ¹¹	BOYU	469777	6257199	50	CPCWA	Boyup Brook	9/80 onwards
Broadwater ¹³	BROA	341176	6273426	50	CPCWA	Busselton	11/85 onwards
Brown	BROW	559606	6397735	50	CPCWA	Corrigin	7/79 - 11/91, 9/97 onwards
Bruce Rock 30969	BRUC	575133	6473941	50	CPCWA	Bruce Rock	5/82 - 5/85
Bryde	BRYD	669625	6308051	50	MWR	Kent	6/79 onwards
Byenup	BYEN	476449	6182437	50	CPCWA	Manjimup	6/77 onwards
Cairlocup	CAIR	662520	6266817	50	CPCWA	Kent	9/80 - 5/85, 4/00, 5/09
Camel	CAME	588033	6204762	50	CPCWA	Cranbrook	8/80 - 5/85, 4/00
Campion	CAMP	627676	6554227	50	CPCWA	Nungarin / Merredin	3/79 - 11/91, 5/99 onwards
Capamaura	CAPA	393132	6691441	50	CPCWA	Carnamah	7/80 - 5/85, 3/90, 11/09
Casuarina	CASU	569525	6277315	50	CPCWA	Katanning	5/78 onwards
Chandala ¹³	CHAN	400545	6514425	50	CPCWA	Chittering	5/79 onwards
Chittering	CHIT	414089	6521328	50	CPCWA	Chittering	4/78 - 11/86
Clifton	CLIF	374037	6376139	50	CPCWA	Mandurah / Waroona	11/85 onwards
Coblinine	COBL	564476	6306117	50	CPCWA	Dumbleyung	6/79 - 11/91
Collets Road ³	COLL			50	CPCWA	Jerramungup	9/01 onwards
Coomalbidgup	CMBG	349163	6267892	51	LGA	Esperance	11/99 onwards
Coomelberrup	COOM	573060	6303130	50	CPCWA	Dumbleyung	5/78 - 5/85, 3/93, 9/97 onwards
Corrigin 12900 ¹¹	CORR	603415	6413294	50	CPCWA	Corrigin	7/82 onwards
Coyrecup	COYR	577072	6268374	50	CPCWA	Katanning	5/78 onwards
Crackers ¹³	CRAC	365586	6579519	50	CPCWA	Dandaragan	7/80 onwards
Cranbrook 25812	CRAN	573707	6203482	50	CPCWA	Cranbrook	8/80 - 8/85, 4/00, 11/08
Cronin	CRON	760036	6413700	50	CPCWA	Kondinin	4/81 - 5/85, 11/95, 4/01, 07/09
Davies ¹³	DAVI	318852	6211560	50	CPCWA	Augusta-Margaret River	4/91 onwards
Dobaderry	DOBA	463077	6437224	50	CPCWA	Beverley	9/80 onwards
Dowerin	DOWE	505689	6541494	50	LGA	Dowerin	6/79 - 5/81, 9/99
Dulbinning	DULB	557418	6359015	50	CPCWA	Wickepin	7/79 onwards
Dumbleyung	DUMB	560071	6309876	50	CPCWA / LGA	Dumbleyung / Wagin	6/79 onwards

Table 1 continued.

Wetland Name	Code	Easting	Northing	Zone	Tenure	Local Government Authority	Period monitored
Dundas 33113	DUND	391998	6359382	51	CPCWA	Dundas	11/79 – 11/91, 4/00
Eganu	EGAN	391567	6680556	50	CPCWA	Coorow	7/78 onwards
Egret	EGRE	379666	6314855	50	CPCWA	Harvey	5/85 onwards
Ellen Brook	ELLE	408758	6486521	50	CPCWA	Swan	7/79 – 11/84
Eneminga	ENEM	358697	6590178	50	CPCWA	Dandaragan	7/80 – 11/91, 09/08, 9/11 onwards
Esperance 26410 ¹³	ESP1	304849	6265010	51	CPCWA	Esperance	11/81 onwards
Esperance 27768	ESP2	388786	6319769	51	CPCWA	Esperance	6/81 - 5/85, 4/00
Esperance 27985	ESP3	385963	6309342	51	CPCWA	Esperance	6/81 – 11/91, 4/00 -11/10
Esperance 32128	ESP4	471180	6278570	51	CPCWA	Esperance	7/82 - 5/85
Esperance 32776	ESP5	438274	6294596	51	CPCWA	Esperance	6/81 - 5/85, 4/00
Flagstaff	FLAG	523642	6291467	50	CPCWA	Woodanilling	6/79 – 11/91, 9/97 onwards
Forrestdale	FORR	400062	6442240	50	CPCWA	Armadale	11/77 onwards
Frasers 11	FRAS	507236	6542443	50	Private	Dowerin	11/99 – 11/10
Gardner	GARD	605828	6129943	50	CPCWA	Albany	5/81 - 5/85, 9/89, 9/90, 4/00, 9/08
Gibbs	GIBB	397627	6441667	50	CPCWA	Armadale	9/92 onwards
Gingilup ^{3,13}	GINL				CPCWA	Nannup	9/12 onwards
Gingin 31241	GING	387922	6525676	50	CPCWA	Gingin	6/79 - 5/85, 9/08
Gnowangerup 26264	GNO1	636100	6196278	50	CPCWA	Gnowangerup	3/80 – 11/91, 9/08
Gnowangerup 26569	GNO2	636830	6257497	50	CPCWA	Gnowangerup	7/82 - 5/85, 4/00
Goonaping	GOON	461797	6443309	50	CPCWA	Beverley	11/99 onwards
Goorly	GOOR	503350	6664801	50	UCL	Dalwallinu	9/00 – 11/09
Gore	GORE	363166	6263536	51	CPCWA	Esperance	11/79 onwards
Gounter	GOUN	672878	6413022	50	CPCWA	Kondinin	7/80 – 11/91, 5/98, 7/09
Gundaring	GUND	546974	6315587	50	CPCWA	Wagin	5/78 – 11/91
Guraga	GURA	363476	6585412	50	LGA	Dandaragan	9/82 onwards
Harvey 12632	HARV	386550	6348919	50	CPCWA	Harvey	8/80 onwards
Hebitons	HEBI	345831	6806160	50	Private	Mullewa	9/00 – 11/09
Hinds	HIND	456859	6596884	50	CPCWA	Wongan-Ballidu	6/79 – 11/91, 9/97 onwards
Jandabup	JAND	390937	6486982	50	CPCWA	Wanneroo	4/78 onwards
Jasper	JASP	379737	6190394	50	CPCWA	Nannup	11/85 onwards
Jerdacuttup	JERD	246655	6241791	51	CPCWA	Ravensthorpe	11/79 onwards
Joondalup	JOON	384352	6487435	50	CPCWA	Joondalup	4/78 onwards
Karakin	KARA	354428	6563848	50	WRC	Gingin	5/79 - 5/85, 9/87
Kent 29020 ¹¹	KENT	676818	6307259	50	CPCWA	Kent	9/80 - 5/85, 4/00 onwards
Kondinin	KOND	612045	6404006	50	CPCWA	Kondinin	6/79 – 11/91, 4/00
Kulunilup ³	KULU				CPCWA	Cranbrook	9/14 onwards
Kwobrup	KWOB	593500	6267648	50	Private	Kent	6/79 – 11/91, 4/00
Kwornicup	KWOR	538575	6176168	50	CPCWA	Plantagenet	11/79 onwards
Little White	LITT	541357	6347281	50	CPCWA	Narrogin	7/79 – 11/91, 9/97 onwards
Logue	LOGU	321114	6695888	50	CPCWA	Carnamah	5/79 onwards
Maringup ¹³	MARI	426553	6144690	50	CPCWA	Manjimup	6/91 onwards
Martinup	MART	516363	6289934	50	CPCWA	Woodanilling	6/79 – 11/91, 9/97 onwards
McLarty ¹³	MCLA	379489	6379596	50	CPCWA	Murray	11/93 - 11/94, 9/96 onwards
Mears	MEAR	533098	6433941	50	CPCWA	Brookton	6/78 – 11/91, 9/97 onwards
Mettler ¹³	METT	646369	6172015	50	CPCWA	Albany	9/82 onwards
Miripin	MIRI	518066	6288832	50	CPCWA	Woodanilling	6/81 - 5/85, 5/92, 9/09

Table 1 continued.

Wetland Name	Code	Easting	Northing	Zone	Tenure	Local Government Authority	Period monitored
Moates	MOAT	600908	6131536	50	CPCWA	Albany	11/79 onwards
Mollerin	MOLL	554214	6625482	50	CPCWA	Koorda	7/80 – 5/85
Mortijinup	MORT	373710	6259469	51	CPCWA	Esperance	4/00 onwards
Mount Le Grand	MLGR	419066	6240163	51	CPCWA	Esperance	9/00 onwards
Mount Marshall 26687 ¹¹	MTMA	560937	6579648	50	CPCWA	Mt Marshall	7/81 – 11/91, 5/99
Mowen	MOWE				CPCWA	Augusta-Margaret River	9/15 onwards
Muir	MUIR	471032	6185028	50	CPCWA	Manjimup	11/79 onwards
Mungala	MUNG	395151	6521364	50	CPCWA	Gingin	6/79 – 5/85
Murapin	MURA	517681	6289397	50	CPCWA	Woodanilling	6/81 – 5/85
Murray 24739	MURR	378784	6382052	50	CPCWA	Murray	9/80 – 5/85, 8/08
Nambung	NAMB	394607	6521821	50	CPCWA	Gingin	6/79 – 5/85
Ngopitchup	NGOP	531747	6242644	50	WRC	Broomehill	4/00 onwards
Ninan	NINA	467029	6575597	50	CPCWA	Wongan-Ballidu	7/78 – 11/91, 9/97 onwards
Nine Mile ¹³	NINE	385536	6376505	50	CPCWA	Murray	6/81 onwards
Nonalling	NONA	557243	6400132	50	CPCWA	Corrigin	7/79 – 5/85
Noobijup	NOOB	480867	6192653	50	CPCWA	Cranbrook	9/99 onwards
Noonying	NOON	542507	6497744	50	CPCWA	Tammin	6/79 – 11/91, 9/97 onwards
North Parriup	NPAR	281562	6250268	51	CPCWA	Ravensthorpe	4/00 onwards
Owingup	OWIN	507258	6126756	50	CPCWA	Denmark	7/91 onwards
Pabelup South	PABE	725800	6222286	50	CPCWA	Jerramungup	4/00 onwards
Pallarup	PALL	756890	6322416	50	CPCWA	Lake Grace	7/80 – 11/91, 4/00, 11/08, 7/09
Parkeyerring	PARK	533156	6307263	50	CPCWA	Wagin	5/78 – 11/91, 9/97 onwards
Pillenorup ¹³	PILL	601412	6187773	50	CPCWA	Plantagenet	4/00 onwards
Pinjarrega	PINJ	395416	6670552	50	CPCWA	Coorow	5/79 – 11/91
Plantagenet 25386	PLAN	597710	6176617	50	CPCWA	Plantagenet	11/79 – 5/85, 11/93 – 11/96, 6/98, 11/08
Pleasant View ¹³	PLEA	608357	6145314	50	CPCWA	Albany	11/79 onwards
Poorginup	POOR	476447	6177128	50	CPCWA	Manjimup	6/77 onwards
Powell	POWE	567497	6125091	50	CPCWA	Albany	6/81 onwards
Queerearrup	QUEE	521251	6291518	50	LGA	Woodanilling	10/78 – 5/85, 9/88, 11/08
Range Road Yate	RANG	666083	6275186	50	MWR	Kent	4/00 onwards
Red (Bruce Rock)	REDB	602548	6437065	50	CPCWA	Bruce Rock	7/81 – 5/85, 9/00 onwards
Red (Manjimup)	REDM	468592	6189580	50	UCL	Manjimup	11/81 – 11/91, 4/00, 9/08
Ronnerup	RONN	744169	6317786	50	CPCWA	Lake Grace	4/00 onwards
Shark	SHAR	394568	6263073	51	CPCWA	Esperance	11/79 onwards
Shaster	SHAS	287219	6250710	51	CPCWA	Ravensthorpe	11/79 – 11/91, 5/09
Station	STAT	402615	6259237	51	CPCWA	Esperance	3/80 onwards
Streets	STRE	402493	6614985	50	Private	Moora	10/78 – 11/91, 9/08
Taarblin North ^{3,12}	TAAN			50	CPCWA	Narrogin	9/04 onwards
Taarblin South ¹²	TAAR	551258	6350395	50	CPCWA	Narrogin	5/78 onwards
Thomsons	THOM	389516	6441482	50	CPCWA	Cockburn	11/78 onwards
Toolibin	TOOL	557650	6357248	50	CPCWA	Wickepin	5/78 onwards
Tordit-Gurrup	TORD	476135	6179406	50	CPCWA	Manjimup	6/77 onwards
Towerrinning	TOWE	480708	6283950	50	CPCWA	West Arthur	12/77 onwards
Twin Swamps N-W	TWIN	406579	6490175	50	CPCWA	Swan	7/79 – 11/84, 7/09
Unicup	UNIC	474399	6200082	50	CPCWA	Cranbrook	9/80 onwards

Table 1 continued.

Wetland Name	Code	Easting	Northing	Zone	Tenure	Local Government Authority	Period monitored
Varley	VARL	722520	6379843	50	CPCWA	Kulin	9/81 – 11/91, 4/00 onwards
Wagin 2088	WAGI	533281	6311808	50	CPCWA	Wagin	7/82 – 5/85
Walbyring	WALB	555534	6355214	50	CPCWA	Wickepin	7/79 onwards
Wallering	WALL	395706	6521624	50	CPCWA	Gingin	7/81 – 5/85, 9/08
Walyormouring	WALY	488021	6554454	50	CPCWA	Goomalling	7/78 – 11/91, 9/97 onwards
Wannamal	WANN	409642	6556691	50	CPCWA	Gingin	7/78 onwards
Warden	WARD	396947	6257428	51	CPCWA	Esperance	11/79 onwards
Wardering	WARG	523381	6290253	50	CPCWA	Woodanilling	5/78 – 11/91
Warrinup	WARR	523495	6199485	50	CPCWA	Cranbrook	3/80 onwards
West Arthur 5456	WEST	496510	6293047	50	CPCWA	West Arthur	8/80 – 11/91, 9/97 onwards
Wheatfield	WHEA	401069	6258818	51	CPCWA	Esperance	11/99 onwards
White (Albany)	WHIA	606407	6152434	50	CPCWA	Albany	6/81 - 5/85, 9/98, 9/08
White (Narrogin)	WHIN	542630	6347335	50	CPCWA	Narrogin	6/81 - 5/85, 9/97 onwards
White Water	WHIW	558770	6399914	50	CPCWA	Corrigin	6/81 - 11/91, 9/97 onwards
Wild Horse	WILD	473637	6273462	50	CPCWA	West Arthur	6/81 - 5/85, 4/00, 9/09
Wilson	WILS	382325	6189429	50	CPCWA	Manjimup	5/91 onwards
Yaalup	YAAL	647443	6263830	50	CPCWA	Kent	7/82 onwards
Yarnup	YARN	487368	6196543	50	CPCWA	Cranbrook	9/80 onwards
Yarra Yarra	YARR	379957	6726980	50	CPCWA	Carnamah	7/81 - 5/85, 9/97 onwards
Yeagarup ³	YEAG			50	CPCWA	Manjimup	9/11 onwards
Yeagarup South ³	YEAS			50	CPCWA	Manjimup	9/11 onwards
Yealering	YEAL	558587	6393389	50	LGA	Wickepin	6/78 onwards
Yellilup	YELL	686899	6201353	50	Private	Jerramungup	11/85 onwards
Yurine	YURI	385171	6543598	50	CPCWA	Gingin	5/79 - 11/91, 5/09 onwards

Notes:

- Wetlands without official names at the commencement of monitoring are identified by Local Government Authority and Reserve Number (e.g. Albany 26385).
- 2. Coordinates (eastings and northings) are of depth gauge Bench Marks (local survey datums). These have been installed on higher ground at or near the edge of each monitored wetland, close to the depth gauge or gauge 'cluster' of that wetland. The accuracy of the coordinates of most (all coords except those highlighted in gray) has been improved from approx ±100m to approx ±5m in 2008-09 and subsequent years, principally by re-survey with hand-held GPS units (Garmin GPSmap 60Cx), using the WGS84 world datum, which for practical purposes equates to GDA94.
- 3. Bench Marks have not yet been installed at Big Boom, Colletts Road, Gingilup, Kulunilup, Mowen, Taarblin North, Yeagarup and Yeagarup South.
- CPCWA (Conservation and Parks Commission of Western Australia); LGA (Local Government Authority); MWR (Minister for Water Resources); UCL (Unallocated Crown Land); WRC (Water & Rivers Commission). DBCA has management responsibility for wetlands vested in CPCWA.
- 5. 'Period Monitored' is described by the first and last records, for any parameter, of discrete periods of monitoring.
- 6. Routine monitoring was conducted every second month (Jan, Mar, May, Jul, Sep, Nov) from May 1981 to May 1985 and twice-yearly (Sept, Nov) prior to and after that four-year period and, in the case of the 105 'current' wetlands (i.e. those not shown in italics above), is ongoing. Some two month interval monitoring was also undertaken prior to May 1981.
- 7. A few wetlands (e.g. Forrestdale, Clifton) have been monitored more frequently (than at two-month intervals) for varying periods.
- 8. The 53 SWWMP wetlands shown in *italics* have been monitored under SWWMP at various times in the past, but are not currently monitored, not at least under SWWMP. They are additional to the 105 'current' wetlands.
- 9. Wetlands not shown in italics are the 105 'current' SWWMP wetlands being routinely monitored by the authors for surface water depth, salinity, pH and (until 2007) nutrients, under the State Salinity Strategy.

Table 1 Notes continued.

- 10. Wetlands shown in **bold** are the 25 SWWMP wetlands that have been Intensively Monitored under the State Salinity Strategy by other DEC/DPaW/DBCA scientific staff for potential changes in plant and animal communities, shallow groundwater levels and detailed water chemistry.
- 11. Beverley Lakes is also known as Yenyenning Lakes; Boyup Brook 18239 as Kulicup Swamp; Corrigin 12900 as Paperbark Swamp, Frasers Lake as Maisey's 1 or Maisey's A; Kent 29020 as East Lake Bryde and Mt Marshall 26687 as Wallambin North.
- 12. Taarblin North and Taarblin South refer to the northern and southern basins respectively of one wetland (Taarblin).
- 13. Continuous rainfall and water level recorders have been in operation on 15 wetlands ('Albany 26385', 'Albany 27157', Big Boom, Broadwater, Chandala, Crackers, Davies, 'Esperance 26410', Gingilup, Maringup, McLarty, Mettler, Nine Mile, Pillenorup, Pleasant View) for varying periods from June 2009 onwards.

Table 2. Monitored wetlands by DBCA Regions and Districts, with tenure, Reserve No. and Name. See Table 1 for the coordinates (eastings and northings) and other details of each wetland.

No.	DBCA Region	No.	DBCA District	No.	Wetland ¹	Tenure ²	Reserve No. ⁷	Reserve Name ^{3, 7}
1	Midwest	1	Geraldton	1	Hebitons	Private	-	-
2	Midwest	2	Moora	1	Blue Gum ⁴	Private	-	-
3	Midwest	3	Moora	2	Capamaura ⁵	CPCWA	A 24618	Capamauro NR
4	Midwest	4	Moora	3	Crackers	CPCWA	28558	Namming NR
5	Midwest	5	Moora	4	Eganu	CPCWA	A 25210	Pinjarrega NR
6	Midwest	6	Moora	5	Eneminga	CPCWA	A 27394	Eneminga NR
7	Midwest	7	Moora	6	Guraga	LGA	31223	-
8	Midwest	8	Moora	7	Logue	CPCWA	29073	Lake Logue NR
9	Midwest	9	Moora	8	Pinjarrega	CPCWA	A 25210	Pinjarrega NR
10	Midwest	10	Moora	9	Streets	Private	-	-
11	Midwest	11	Moora	10	Yarra Yarra	CPCWA	A 26442	Yarra Yarra Lakes NR
12	South Coast	1	Albany	1	Albany 26385	CPCWA	26385	South Sister NR-
13	South Coast	2	Albany	2	Albany 27157	CPCWA	27157	Cheyne Road NR
14	South Coast	3	Albany	3	Angove	CPCWA	A 27956	Two Peoples Bay NR
15	South Coast	4	Albany	4	Camel	CPCWA	A 26161	Camel Lake NR
16	South Coast	5	Albany	5	Collets Road	CPCWA		Fitzgerald River NP
17	South Coast	6	Albany	6	Cranbrook 25812	CPCWA	A 25812	-
18	South Coast	7	Albany	7	Gardner	CPCWA	A 27956	Two Peoples Bay NR
19	South Coast	8	Albany	8	Gnowangerup 26264	CPCWA	26264	Mailalup NR
20	South Coast	9	Albany	9	Jerdacuttup	CPCWA	A 40156	Jerdacuttup Lakes NR
21	South Coast	10	Albany	10	Mettler	CPCWA	26894	Mettler Lake NR
22	South Coast	11	Albany	11	Moates	CPCWA	A 27956	Two Peoples Bay NR
23	South Coast	12	Albany	12	Pabelup South	CPCWA		Fitzgerald River NP
24 25	South Coast	13 14	Albany	13 14	Pillenorup Plantagenet 25386	CPCWA CPCWA	A 25386	Stirling Range NP
	South Coast South Coast		Albany Albany		Pleasant View	CPCWA		Chillinup NR Lake Pleasant View NR
26 27	South Coast	15 16	Albany	15 16	Powell	CPCWA	A 15107 A 25809	Lake Pleasant View NR Lake Powell NR
28	South Coast	17	Albany	17	White (Albany)	CPCWA	A 36550	North Sister NR
29	South Coast	18	Albany	18	Yellilup	Private	A 30330	Norm Sister IVK
30	South Coast	19	Esperance	1	Big Boom	UCL		
31	South Coast	20		2		LGA	24633	
32	South Coast	21	Esperance	•	Coomalbidgup Dundas 33113	CPCWA	A 33113	-
33	South Coast South Coast	22	Esperance Esperance	<i>3</i>	Esperance 26410	CPCWA	26410	-
34	South Coast	23	Esperance Esperance	5	Esperance 27768	CPCWA	27768	-
35	South Coast	23	Esperance Esperance	6	Esperance 27985	CPCWA	27985	
36	South Coast	25	Esperance Esperance	7	Esperance 32128	CPCWA	A 32128	
37	South Coast	26	Esperance Esperance	8	Esperance 32776	CPCWA	A 32776	
38	South Coast	27	Esperance	9	Gore	CPCWA	A 32419	Lake Gore NR
39	South Coast	28	Esperance	10	Mortijinup	CPCWA	A 35557	Lake Mortijinup NR
40	South Coast	29	Esperance	1`	Mount Le Grand	CPCWA	A 22795	Cape Le Grand NP
41	South Coast	30	Esperance	12	North Parriup	CPCWA	A 32339	Lake Shaster NR
42	South Coast	31	Esperance	13	Shark	CPCWA	A 31197	Shark Lake NR
43	South Coast	32	Esperance	14	Shaster	CPCWA	A 32339	Lake Shaster NR
44	South Coast	33	Esperance	15	Station	CPCWA	A 23825	Mullet Lake NR
45	South Coast	34	Esperance	16	Warden	CPCWA	A 32257	Lake Warden NR
46	South Coast	35	Esperance	17	Wheatfield	CPCWA	A 15231	Woody Lake NR
47	South West	1	Blackwood	1	Boyup Brook 18239 ⁶	CPCWA	18239	Kulicup NR
48	South West	2	Blackwood	2	Broadwater	CPCWA	27080	1
49	South West	3	Blackwood	3	Davies	CPCWA	30826	Leeuwin-Naturaliste NP
50	South West	4	Blackwood	4	Gingilup	CPCWA	30626	Gingilup Swamps NR
51	South West	5	Blackwood	5	Mowen	CPCWA		SF 'F32' (proposed NR)
52	South West	6	Wellington		Egret	CPCWA	38393	Morangel NR
5∠			Wellington	1	Harvey 12632	CPCWA	12632	Riverdale NR
53	South Work							
53 54	South West South West	7 8	Wellington	3	Towerrinning	CPCWA	A 24917	Towerrinning NR

Table 2 continued.

No.	DBCA Region	No.	DBCA District	No.	Wetland	Tenure	Reserve No.	Reserve Name
56	Swan	1	Perth Hills	1	Chandala	CPCWA	A 37060	Chandala NR
57	Swan	2	Perth Hills	2	Chittering	CPCWA	A 29538	Chittering Lakes NR
58	Swan	3	Perth Hills	3	Dobaderry	CPCWA	A 43281	Wandoo Cons. Park
59	Swan	4	Perth Hills	4	Goonaping	CPCWA	A 43281	Wandoo Cons. Park
60	Swan	5	Swan Coastal	1	Bambun	CPCWA	A 26756	Bambanup NR
61	Swan	6	Swan Coastal	2	Clifton	CPCWA		Yalgorup NP
62	Swan	7	Swan Coastal	3	Ellen Brook	CPCWA	A 27620	Ellen Brook NR
63	Swan	8	Swan Coastal	4	Forrestdale	CPCWA	A 24781	Forrestdale Lake NR
64	Swan	9	Swan Coastal	5	Gibbs	CPCWA	48797	
65	Swan	10	Swan Coastal	6	Gingin 31241	CPCWA	31241	
66	Swan	11	Swan Coastal	7	Jandabup	CPCWA	7349	Jandabup NR
67	Swan	12	Swan Coastal	8	Joondalup	CPCWA	A 31048	Lake Joondalup NR
68	Swan	13	Swan Coastal	9	Karakin	WRC	7504	_
69	Swan	14	Swan Coastal	10	McLarty	CPCWA	A 39404	Lake McLarty NR
70	Swan	15	Swan Coastal	11	Mungala	CPCWA	A 26756	Bambanup NR
71	Swan	16	Swan Coastal	12	Murray 24739	CPCWA	A 24739	
72	Swan	17	Swan Coastal	13	Nambung	CPCWA	A 26756	Bambanup NR
73	Swan	18	Swan Coastal	14	Nine Mile	CPCWA	A 16907	Nine Mile Lake NR
74	Swan	19	Swan Coastal	15	Thomsons	CPCWA	A 15556	Thomsons Lake NR
75	Swan	20	Swan Coastal	16	Twin Swamps N-W	CPCWA	A 27621	Twin Swamps NR
76	Swan	21	Swan Coastal	17	Wallering	CPCWA	A 26756	Bambanup NR
77	Swan	22	Swan Coastal	18	Wannamal	CPCWA	A 9838	Lake Wannamal NR
78	Swan	23	Swan Coastal	19	Yurine	CPCWA	A 9676	Yurine Swamp NR
79	Warren	1	Donnelly	1	Byenup	CPCWA	A 31880	Lake Muir NR
80	Warren	2	Donnelly	2	Jasper	CPCWA	36996	D'Entrecasteaux NP
81	Warren	3	Donnelly	3	Kulunilup	CPCWA	A 26677	Kulunilup NR
82	Warren	4	Donnelly	4	Maringup	CPCWA	36996	D'Entrecasteaux NP
83	Warren	5	Donnelly	5	Muir	CPCWA	A 31880	Lake Muir NR
84	Warren	6	Donnelly	6	Noobijup	CPCWA	A 26680	Noobijup NR
85	Warren	7	Donnelly	7	Poorginup	CPCWA	A 31880	Lake Muir NR
86 87	Warren	8	Donnelly	8 9	Red (Manjimup)	UCL CPCWA	A 21000	Laka Muin ND
88	Warren Warren	10	Donnelly Donnelly	10	Tordit-Gurrup Unicup	CPCWA	A 31880 A 25798	Lake Muir NR Unicup NR
89	Warren	10	Donnelly	11	Wilson	CPCWA	A 36996	D'Entrecasteaux NP
90	Warren	12	Donnelly	12	Yarnup	CPCWA	29601	Yarnup NR
91	Warren	13	Donnelly	13	Yeagarup	CPCWA	A 47878	Greater Hawke NP
92	Warren	14	Donnelly	14	Yeagarup South	CPCWA	A 36996	D'Entrecasteaux NP
93	Warren	15	Frankland	1	Boat Harbour 1	CPCWA	A 41010	Owingup NR
93	Warren	16	Frankland	2	Kwornicup	CPCWA	32284	Kwornicup NR
95	Warren	17	Frankland	3	Owingup	CPCWA	A 41010	Owingup NR
96	Wheatbelt		Central	1	Ardath	CPCWA	A 25062	Seagroatt NR
		1		1				
97	Wheatbelt	2	Central	2	Beverley ⁶	CPCWA / LGA	31837	Yenyenning Lakes NR
98	Wheatbelt	3	Central	3	Bruce Rock 30969	CPCWA	A 30969	Kwolyin NR
99	Wheatbelt	4	Central	4	Campion	CPCWA	24789	Lake Campion NR
100	Wheatbelt	5	Central	5	Cronin	CPCWA	A 36526	Lake Cronin NR
101	Wheatbelt	6	Central	6	Dowerin 6	LGA	4244	
102	Wheatbelt	7	Central	7	Frasers ⁶	Private	-	-
103	Wheatbelt	8	Central	8	Goorly	UCL	- 46205	-
104	Wheatbelt	9	Central	9	Hinds	CPCWA	A 16305	Lake Hinds NR
105	Wheatbelt	10	Central	10	Mollerin	CPCWA	A 14429	Mollerin NR
106	Wheatbelt	11	Central	11	Mt Marshall 26687 ⁶	CPCWA	A 26687	North Wallambin NR
107	Wheatbelt	12	Central	12	Ninan	CPCWA	A 27026	Lake Ninan NR
108	Wheatbelt	13	Central	13	Noonying	CPCWA	A 10313	Noonying NR
109	Wheatbelt	14	Central	14	Red (Bruce Rock)	CPCWA	A 16493	Red Lake NR
110	Wheatbelt	15	Central	15	Walyormouring	CPCWA	A 17186	Walyormouring NR

Table 2 continued.

No.	DBCA Region	No.	DBCA District	No.	Wetland	Tenure	Reserve No.	Reserve Name
111	Wheatbelt	16	Southern W'belt ⁸	1	Ace	CPCWA	A 34522	Lake Ace NR
112	Wheatbelt	17	Southern W'belt	2	Altham	CPCWA	A 28395	Chinocup NR
113	Wheatbelt	18	Southern W'belt	3	Anderson	CPCWA	A 25914	Anderson Lake NR
114	Wheatbelt	19	Southern W'belt	4	Atkins Yate	Private	-	_
115	Wheatbelt	20	Southern W'belt	5	Bennetts	CPCWA	36445	Dunn Rock NR
116	Wheatbelt	21	Southern W'belt	6	Biddy	CPCWA	17617	Lake Biddy NR
117	Wheatbelt	22	Southern W'belt	7	Bokan	CPCWA	9628	Bokan NR
118	Wheatbelt	23	Southern W'belt	8	Brown	CPCWA	A 24428	Nonalling NR
119	Wheatbelt	24	Southern W'belt	9	Bryde	CPCWA	48436	
120	Wheatbelt	25	Southern W'belt	10	Cairlocup	CPCWA	28324	Cairlocup NR
121	Wheatbelt	26	Southern W'belt	11	Casuarina	CPCWA	A 25136	Coblinine NR
122	Wheatbelt	27	Southern W'belt	12	Coblinine	CPCWA	A 25133	Coblinine NR
123	Wheatbelt	28	Southern W'belt	13	Coomelberrup	CPCWA	A 10472	Coomelberrup NR
124	Wheatbelt	29	Southern W'belt	14	Corrigin 12900 ⁶	CPCWA	12900	Paperbark NR
125	Wheatbelt	30	Southern W'belt	15	Coyrecup	CPCWA	A 28552	Coyrecup NR
126	Wheatbelt	31	Southern W'belt	16	Dulbinning	CPCWA	A 9617	
127	Wheatbelt	32	Southern W'belt	17	Dumbleyung	CPCWA / LGA	26664	Dumbleyung Lake NR
128	Wheatbelt	33	Southern W'belt	18	Flagstaff	CPCWA	A 27609	Flagstaff Lake NR
129	Wheatbelt	34	Southern W'belt	19	Gnowangerup 26569	CPCWA	A 26569	
130	Wheatbelt	35	Southern W'belt	20	Gounter	CPCWA	A 21253	Lake Gounter NR
131	Wheatbelt	36	Southern W'belt	21	Gundaring	CPCWA	A 24373	Gundaring Lake NR
132	Wheatbelt	37	Southern W'belt	22	Kent 29020 ⁶	CPCWA	A 29020	Lake Bryde NR
133	Wheatbelt	38	Southern W'belt	23	Kondinin	CPCWA	A 22519	Kondinin Lake NR
134	Wheatbelt	39	Southern W'belt	24	Kwobrup	Private	-	-
135	Wheatbelt	40	Southern W'belt	25	Little White	CPCWA	A 26786	Carmody NR
136	Wheatbelt	41	Southern W'belt	26	Martinup	CPCWA	A 17055	Martinup NR
137	Wheatbelt	42	Southern W'belt	27	Mears	CPCWA	A 12398	Lake Mears NR
138	Wheatbelt	43	Southern W'belt	28	Miripin	CPCWA	A 24912	Miripin NR
139	Wheatbelt	44	Southern W'belt	29	Murapin	CPCWA	A 17257	Murapin NR
140	Wheatbelt	45	Southern W'belt	30	Ngopitchup	WRC	2184	
141	Wheatbelt	46	Southern W'belt	31	Nonalling	CPCWA	A 24428	Nonalling NR
142	Wheatbelt	47	Southern W'belt	32	Pallarup	CPCWA	A 29860	Pallarup NR
143	Wheatbelt	48	Southern W'belt	33	Parkeyerring	CPCWA	A 10733	Parkeyerring NR
144	Wheatbelt	49	Southern W'belt	34	Queerearrup	LGA	17255	
145	Wheatbelt	50	Southern W'belt	35	Range Road Yate	MWR	29124	
146	Wheatbelt	51	Southern W'belt	36	Ronnerup	CPCWA	A 39422	Lake King NR
147a	Wheatbelt	52a	Southern W'belt	37a	Taarblin North	CPCWA	A 9550	Taarblin Lake NR
147b	Wheatbelt	52b	Southern W'belt	38b	Taarblin South	CPCWA	A 9550	Taarblin Lake NR
148	Wheatbelt	53	Southern W'belt	38	Toolibin	CPCWA	A 24556	Toolibin NR
149	Wheatbelt	54	Southern W'belt	39	Varley	CPCWA	A 27928	Lake Varley NR
150	Wheatbelt	55	Southern W'belt	40	Wagin 2088	CPCWA	A 2088	Casuarina NR
151	Wheatbelt	56	Southern W'belt	41	Walbyring	CPCWA	A 14398	Walbyring NR
152	Wheatbelt	57	Southern W'belt	42	Wardering	CPCWA	A 17258	Wardering Lake NR
153	Wheatbelt	58	Southern W'belt	43	Warrinup	CPCWA	A 1931	Warrenup NR
154	Wheatbelt	59	Southern W'belt	44	West Arthur 5456	CPCWA	A 5456	Dead Man's Swamp NR
155	Wheatbelt	60	Southern W'belt	45	White (Narrogin)	CPCWA	A 21284	Quongunnerunding NR
156	Wheatbelt	61	Southern W'belt	46	White Water	CPCWA	A 24428	Nonalling NR
157	Wheatbelt	62	Southern W'belt	47	Yaalup	CPCWA	A 36967	
158	Wheatbelt	63	Southern W'belt	48	Yealering	LGA	9610	

Notes:

- Wetlands without official names at the commencement of monitoring are identified by Local Government Authority and Reserve Number, e.g. Albany 26385.
- 2. CPCWA (Conservation and Parks Commission of Western Australia); LGA (Local Government Authority); MWR (Minister for Water Resources); UCL (Unallocated Crown Land); WRC (Water & Rivers Commission). DBCA has management responsibility for wetlands vested in CPCWA.
- 3. Entries in the 'Reserve No.' and 'Reserve Name' columns are incomplete and unchecked.

Table 2 Notes continued.

- 4. Wetlands shown in **bold** are in the group of 25 Intensively Monitored wetlands (see Note 10 of Table 1).
- 5. In addition to the 105 SWWMP wetlands currently being monitored under the State Salinity Strategy there are 53 SWWMP wetlands that have been monitored at some time in the past, but are not currently being monitored under SWWMP. These 53 are shown above in *italics*.
- 6. Beverley Lakes is also known as Yenyenning Lakes, Boyup Brook 18239 as Kulicup Swamp; Corrigin 12900 as Paperbark Swamp, Frasers Lake as Maisey's 1 or Maisey's A; Kent 29020 as East Lake Bryde and Mt Marshall 26687 as Wallambin North.
- 7. Reserves in some instances do not include all of the relevant SWWMP wetland.
- 8. On 1st July 2015, the Great Southern District *organisational unit* (personnel, etc.) was amalgamated with the Wheatbelt Region organisational unit and therefore no longer exists as a discrete unit. For convenience and clarity, and in keeping with the Wheatbelt theme for the Region, the former Great Southern District *geographical area* is referred to in this report as the Southern Wheatbelt.

Table 3. Number of current and historically-monitored wetlands in each DBCA Region and District.

DBCA Region (Current, historical)	DBCA District	Current	Historical
Midwest (6, 5)	Geraldton	0	1
	Moora	6	4
South Coast (22, 13)	Albany	11	7
	Esperance	11	6
South West (8, 1)	Blackwood	5	0
	Wellington	3	1
Swan (14, 9)	Perth Hills	3	1
	Swan Coastal	11	8
Warren (16, 1)	Donnelly	13	1
	Frankland	3	0
Wheatbelt (39, 24)	Central	8	7
	Southern Wheatbelt ¹	31	17
Totals (105, 53)		105	53

The locations of DBCA Regional and District Headquarters are, in most instances, not obvious from Region or District names and are therefore listed below, for the convenience of readers.

DBCA Region / District	HQ Location
Midwest /	Geraldton
Geraldton	Geraldton
Moora	Jurien Bay
South Coast /	Albany
Albany	Albany
Esperance	Esperance
South West /	Bunbury
Blackwood	Busselton
Wellington	Collie
Swan /	Bentley
Perth Hills	Mundaring
Swan Coastal	Wanneroo
Warren /	Manjimup
Donnelly	Pemberton
Frankland	Walpole
Wheatbelt /	Narrogin
Central	Merredin
Southern Wheatbelt ¹	Narrogin

Notes:

1. On 1st July 2015, the Great Southern District *organisational unit* (personnel, etc.) was amalgamated with the Wheatbelt Region organisational unit and therefore no longer exists as a discrete unit. For convenience and clarity, and in keeping with the Wheatbelt theme for the Region, the former Great Southern District *geographical area* is referred to in this report as the Southern Wheatbelt.

Table 4. Ramsar and Directory Sites of south-western Australia, and their SWWMP wetlands.

A. Ramsar Sites (each contains one or more Directory Site).

Ramsar Site	Directory Site	SWWMP wetland
Becher Point Wetlands	Becher Point Wetlands	-
Forrestdale & Thomsons Lakes	Forrestdale Lake	Forrestdale
	Thomsons Lake	Thomsons
Lake Gore	Lake Gore System	Gore
Muir-Byenup System	(southern part of) Byenup Lagoon System	Byenup, Poorginup, Tordit-Gurrup
	Lake Muir	Muir
Peel-Yalgorup System	Yalgorup Lakes System	Clifton
	Lake McLarty System	McLarty, Murray 24739
Toolibin Lake	Toolibin Lake	Toolibin
Vasse-Wonnerup System	Vasse-Wonnerup Wetland System	_ 1
Lake Warden System	Lake Warden System	Station, Warden, Wheatfield
	_	13 Current 1 Historical

B. Other Directory Sites (not within Ramsar Sites).

Directory Site SWV Balicup Lake System Came	VMP wetland
Balicup Lake System Come	* 1,122 * 1,04344110
1 Samual Santo System 1 Carrie	el
Barraghup Swamp -	
Benger Swamp -	
Bennetts Lake* Benr	ietts
Booragoon Lake -	
Brixton Street Swamps -	
Lake Bryde – East Lake Bryde Bryd	le, Kent 29020
(northern part of) Byenup Lagoon Noot	bijup, Kulunilup, Unicup,
System Yarn	up
Cape Leeuwin System -	
Chandala Swamp Chan	ndala
Chittering-Needonga Lakes Chitt	ering
Coyrecup Lake Coyr	recup
Lake Cronin Cron	nin
Doggerup Creek System -	
Dumbleyung Lake Dum	bleyung
Dunn Rock Gnamma Holes* -	
Ellen Brook Swamps System Ellen	a Brook, Twin Swamps NW
Gibbs Road Swamp System Gibb	s
Gingilup-Jasper Wetland System Ging	ilup, Jasper, Wilson
Lake Grace System Alth	am
Guraga Lake Gura	ga
Herdsman Lake -	
Hutt Lagoon System -	
Joondalup Lake Joon	dalup
Karakin Lakes Kara	kin
Kondinin Samphire Marsh* -	
Lancelin Defence Training Area	
(Cwlth)	
Lake Logue-Indoon System Logu	16
Maringup Lake Mari	ngup

Directory Site	SWWMP wetland		
	STITIFIT WELTHING		
McCarley's Swamp (Ludlow	_		
Swamp)			
Loch McNess System	-		
Moates Lake System	Moates, Angove, Gardner		
Mortijinup Lake System	Mortijinup		
Mount Soho Swamps	-		
Owingup Swamp System	Boat Harbour 1, Owingup		
Palmer Barracks, Guildford	cks, Guildford		
(Cwlth)			
Paperbark Swamp*	Corrigin 12900		
Perth Airport Woodland Swamps			
(Cwlth)	-		
Pink Lake	-		
Lake Pleasant View System	Albany 26385, Pleasant View		
RAAF Caversham (Cwlth)	-		
Rottnest Island Lakes	-		
Spectacles Swamp	-		
Lake Thetis	-		
Wannamal Lakes System	Wannamal		
Variation I share Constant	Brown, White Water,		
Yealering Lakes System	Yealering, Nonalling		
Yellilup Yate Swamp System	Yellilup		
Yorkrakine Rock Pools	-		
	31 Current 9 Historical		

The 'Directory' is 'A Directory of Important Wetlands in Australia', a cooperative project of the State, Territory and Commonwealth Governments. Three editions have been published, in 1993, 1996 and 2001. The Directory has been added to and updated from time to time (e.g. by Elscot et al. 2009*). It is accessible online at http://www.environment.gov.au.

Nine south-west Western Australian Directory Sites are not listed in Tables 4A or 4B, because they are essentially riverine or estuarine and are not monitored under, or as an adjunct to, SWWMP. They are Peel-Harvey Estuary (part of Peel-Yalgorup Ramsar Site), Avon River Valley, Blackwood River (Lower Reaches) and Tributaries, Broke Inlet System, Culham Lake System, Fitzgerald Inlet System, Murchison River (Lower Reaches), Oyster Harbour and Swan-Canning Estuary.

Wetlands shown in italics have been monitored in the past under SWWMP, but not currently.

Wetlands shown in bold are in the group of 25 Intensively Monitored wetlands (see Note 10 of Table 1).

¹ The authors have maintained continuous water level recorders on the Vasse and Wonnerup estuaries since 1994, as an adjunct to SWWMP. See Appendix 6 for 2004–2016 recordings.

Table 5. Natural Diversity Recovery Catchments¹ and their SWWMP wetlands (as at Nov 2014).

Natural Diversity Recovery Catchment	DBCA Region	DBCA District	SWWMP-monitored wetlands	
Lake Bryde	Wheatbelt	Southern Wheatbelt ⁷	Bryde , Kent 29020 ²	
Buntine-Marchagee ¹	Wheatbelt	Central	-	
Drummond ¹	Swan	Perth Hills	-	
Esperance Lakes ¹	South Coast	Esperance	Shark, Station, Warden, Wheatfield	
Muir-Unicup ¹ Warren Donnelly Toolibin Lake Wheatbelt Southern Wheatl		Donnelly	Byenup, Kulunilup, Muir, Noobijup , Poorginup, Tordit-Gurrup, Unicup, Yarnup, <i>Red (Manjimup)</i> ⁴	
		Southern Wheatbelt ⁷	Dulbinning, Taarblin ³ , Toolibin , Walbyring	
			18 Current 1 Historical	

Notes:

- 1. Since Nov 2013, Buntine-Marchagee, Esperance Lakes and Muir-Unicup have lost NDRC status and the future of the Drummond NDRC is uncertain.
- 2. Kent 29020 is also known as East Lake Bryde.
- 3. Taarblin has two basins, north and south. Both are monitored under SWWMP.
- 4. Red (Manjimup) has been monitored in the past under SWWMP, but is not currently.
- 5. Several of the SWWMP wetlands listed above are also monitored under the Lake Bryde and Toolibin Lake Natural Diversity Recovery Catchment (NDRC) programs. Nonetheless it is considered important to continue their twice-yearly routine monitoring under SWWMP, which in all cases pre-dates the establishment of NDRCs and their programs.
- 6. Wetlands shown in **bold** are in the group of 25 Intensively Monitored wetlands (see Note 10 of Table 1).
- 7. On 1st July 2015, the Great Southern District *organisational unit* (personnel, etc.) was amalgamated with the Wheatbelt Region organisational unit and therefore no longer exists as a discrete unit. For convenience and clarity, and in keeping with the Wheatbelt theme for the Region, the former Great Southern District *geographical area* is referred to in this report as the Southern Wheatbelt.

Table 6. Bathymetrically-mapped SWWMP wetlands.

All SWWMP wetlands known by the authors to have been bathymetrically-mapped are listed in the Table below, together with the years of mapping, methods employed, products and custodians / sources.

No.	Wetland	Custodian / Source	Year of Mapping	Products	Methods / Comment
1	Ardath ¹	DBCA	2004	Paper map. Digital data. D-V calc. 4	RTK ⁵
2	Beverley ²	DBCA	2002/3	Paper map. Digital data. D-V calc.	RTK
3	Bryde	DBCA	2002	Paper map. Digital data. D-V calc.	RTK
4	Byenup	DBCA	2009	Digital data. Maps in preparation.	RTK by boat, amphibious vehicle (Argo) & walking.
4	Byenup	DBCA	2013	Digital data. D-V calc. D-SA calc.	LIDAR & RTK
5	Clifton	DoW		Not seen.	Mapping referred to by Knott <i>et al.</i> (2003). See also Beggs (2014).
6	Campion	DBCA	2004/6/7	Paper map. Digital data. D-V calc.	RTK
7	Coyrecup	DBCA	2001	Paper map. Digital data. D-V calc. D-SA calc. 4	RTK at 100m intervals on 9 E-W transects 300m apart.
	Dulbinning	-	-	-	See Water Authority file 00617SW for inflow & outflow channel and some lakebed elevns.
8	Dumbleyung	DBCA	1998/01	Paper map. Digital data. D-V calc. D-SA calc.	RTK of bed at 100m intervals on 8 E-W transects 1km apart; Photogrammetry of shore. Correction of outflow elevation in 2002.
9	Forrestdale	DoW		Paper map.	Metropolitan Water Board Special Plan 81C, FB 11318, Stadia Book 11319. Arnold (1990d) pp 356, 357, 359, 360.
10	Gore	DBCA	2003	Paper map. Digital data. D-V calc.	Boat-based RTK and echo-sounding.
11	Hinds	DBCA	2000/1	Paper & PDF maps. Digital data. D-V calc.	
12	Jandabup	DoW		Paper map. 1:5,000.	MWB Special Plan 115, File 763107/74, Stadia L.B. 11650. Arnold (1990a) pp 60, 61, 66.
13	Jasper	-; DBCA	-; 2015	-; Paper map. Digital data (nearest 0.1m)	Depth transects are shown in Dortch (1996) and Lane et al. (2016).
14	Joondalup	DoW		Paper map. 1:5,000.	MWB Special Plan 117B, File 763107/74, Stadia L.B. 11651. Arnold (1990b) pp 104, 110- 112.
15	Kent 29020 ²	DBCA	2002	Paper map. Digital data. D-V calc.	RTK
16	McLarty	Friends of Lake McLarty	≤ 2017	Digital map(s).	Various contours by Peter Muirden and JLane (see Table 7), compiled by PM for FoLM.
17	Mears	DBCA	2003	Paper map. Digital data. D-V calc.	RTK
18	Mollerin ³	DBCA	2004	Paper map. Digital data	Photogrammetry and RTK ground truthing.
19	Mt Marshall 26687 ²	DBCA	2004	Paper map. Digital data. D-V calc.	RTK
20	Muir	DBCA	2013	Digital data. D-V calc. D-SA calc.	LIDAR
21	Ninan	DBCA	2000	Paper & PDF maps. Digital data. D-V calc.	Boat-based RTK and echo-sounding.
22	Noobijup	DBCA	2013	Digital data. D-V calc.	LIDAR
23	Poorginup	DBCA	2013	Digital data. D-V calc.	LIDAR
24	Powell	DoW	2003?		
25	Red (Manjimup)	DBCA	2013	Digital data. D-V calc. D-SA calc.	LIDAR
26	Shark	DBCA	2003	Paper map. Digital data. D-V calc.	Boat-based RTK.
27	Station	DBCA	2002	Paper map. Digital data. D-V calc.	RTK
28a	Taarblin North	DBCA	2004	Paper & PDF maps. Digital data. D-V calc.	RTK
29	Thomsons			Paper maps.	See Arnold (1990c) pp 266, 267, 269, 270. Davis <i>et al.</i> (2001).
30	Toolibin	DoW		Scanned copy of paper map, '609 009 PWD WA 54732', with spot heights and 0.5mAHD contours	Also see Water Authority file 00617SW for inflow & outflow channel and W bank elevns.
31	Tordit-Gurrup	DBCA	2011	Paper map. Digital data.	RTK by amphibious vehicle (Argo) & walking.
31	Tordit-Gurrup	DBCA	2013	Digital data. D-V calc. D-SA calc.	LIDAR & RTK
32	Towerrinning	Froend & McComb (1991)	1986	\approx 1:25,000 paper map (<a4); 0.5m="" contours="" shoreline="0.0m</td" to="" –2.5m,=""><td>Weighted graduated rope; ≈ 50m intervals on 7 transects (4 E-W, 3 N-S) ≈ 500m apart.</td></a4);>	Weighted graduated rope; ≈ 50 m intervals on 7 transects (4 E-W, 3 N-S) ≈ 500 m apart.
32	Towerrinning	J <u>D</u> A (2012)	2012	Digital & paper maps in JDA (2012).	Spot heights, cross sections & invert levels surveyed by JBA Surveys in Feb 2012.

Table 6 continued.

No.	Wetland	Custodian / Source	Year of Mapping	Products	Methods / Comment
33	Unicup	DBCA	2013	Digital data. D-V calc. D-SA calc.	LIDAR & RTK
34	Walbyring	-	-	-	See DoW (Water Authority) file 00617SW for inflow channel elevations.
35	Warden	DBCA	2002	Paper map. Digital data. D-V calc.	Boat-based RTK and echo-sounding.
36	Wheatfield	DBCA	2002	Paper map. Digital data. D-V calc.	Boat-based RTK.
37	Yarnup	DBCA	2013	Digital data. D-V calc.	LIDAR
38	Yeagarup	DBCA	2014	Digital map (rectified orthophoto).	Boat-based survey with weighted, graduated survey line and hand-held GPS.
39	Yeagarup South	DBCA	2014	Digital map (rectified orthophoto).	Boat-based survey with weighted, graduated survey line and hand-held GPS.
40	Yealering	J <u>D</u> A (2012)	2012	Digital & paper maps in JDA (2012).	Spot heights, cross sections & invert levels surveyed by JBA Surveys in Feb 2012.

Notes:

- 1. Wetlands shown in **bold** are in the group of 25 Intensively Monitored wetlands (see Note 10 of Table 1).
- 2. Beverley Lakes is also known as Yenyenning Lakes, Kent 29020 as East Lake Bryde and Mt Marshall 26687 as Wallambin North.
- 3. Wetlands shown in *italics* have been monitored in the past under SWWMP, but not currently.
- 4. 'D-V calc.' and 'D-SA calc.' are Depth to Volume and Depth to Surface Area calculators, derived from the bathymetry.
- 5. 'RTK' refers to collecting 3-dimensional position (point) data using the Real-Time Kinematic Differential Global Positioning System (RTK DGPS).
- 6. SWWMP personnel have participated in mapping several non-SWWMP wetlands, these being Bokarup, Brown (connected to Campion), Cowcowing, Quallilup, and other wetlands (in addition to Station, Warden and Wheatfield) in the Lake Warden System, namely Ewans, Mullet, Windabout and Woody.

Source references

- Arnold, J.M. (1990a). Jenny Arnold's Wetlands Resource Book. Chapters 5-6: Wetlands of the Northern and Eastern Gnangara Mound and Eastern Wanneroo Wetlands. Bulletin 266. Environmental Protection Authority and Water Authority of Western Australia, Perth.
- Arnold, J.M. (1990b). Jenny Arnold's Wetlands Resource Book. Chapter 7: Wanneroo Linear Lakes. Bulletin 266. Environmental Protection Authority and Water Authority of Western Australia, Perth.
- Arnold, J.M. (1990c). Jenny Arnold's Wetlands Resource Book. Chapters 9-11: East Beeliar Wetlands. Wetlands of the South West Corridor and of the Rockingham Plain. Bulletin 266. Environmental Protection Authority and Water Authority of Western Australia, Perth.
- Arnold, J.M. (1990d). Jenny Arnold's Wetlands Resource Book. Chapters 12-15: East Beeliar Wetlands. Wetlands of the Eastern Coastal Plain and of the Inner Central Suburban Area. Wetlands of the Rivers and Estuaries and of the Serpentine Region. Bulletin 266. Environmental Protection Authority and the Water Authority of Western Australia, Perth.
- Beggs, R. (2014). Hydroclimatological change in Lake Clifton. Master of Environmental Science Thesis. University of Western Australia. 45pp.
- Davis, J., Froend, R., Hamilton, D., Horwitz, P., McComb, A., Oldham, C. & Thomas, D. (2001). *Environmental Water Requirements to Maintain Wetlands of National and International Importance*. Environmental Flows Initiative Technical Report No. 1. Environment Australia, Canberra.
- Dortch, C.E. (1996). Prehistory down under: Archaeological investigations of submerged Aboriginal sites at Lake Jasper, Western Australia. Antiquity 70:116-123.
- Froend, R.H. & McComb, A.J. (1991). An account of the decline of Lake Towerrinning, a wheatbelt wetland. J. Roy. Soc. West. Aust. 74:123-28.
- JDA (2012). Living lakes Project Stage 1: Part 2 Report. Feasibility study of Lakes Towerrinning, Ewlyamartup and Yealering. Report by JDA Consulting Hydrologists with Land Assessment Pty Ltd, Woodgis Environmental Assessment and Management and Advanced Choice Economics Pty Ltd for the WA Department of Regional Development and Lands. 231pp.
- Knott, B., Bruce, L., Lane, J., Konishi, Y. & Burke, C. (2003). Is the salinity of Lake Clifton (Yalgorup National Park) increasing? J. Roy. Soc. West. Aust. 86:119-122.
- Lane, J.A.K., Winchcombe, Y.C. & Clarke, A.G. (2016c). Salinity profiling of Lake Jasper, south-western Australia, in November 2015. WA Department of Parks & Wildlife, Busselton. 26pp.

Table 7. SWWMP wetlands being bathymetrically-mapped by walking water edges.

In 2008, SWWMP personnel began opportunistic mapping of the bathymetry of SWWMP wetlands, by walking and logging GPS waypoints along all or part of the surface water edge at a variety of water levels. This work may be undertaken while at wetlands for other reasons such as routine monitoring in September and November, gauge maintenance in autumn and multiple point data collection at any time of the year. Over the long term, the accumulated data could provide rudimentary, low-cost bathymetric maps, depth - volume calculators and depth - surface area calculators for many wetlands. These are a fundamental requirement for water and salt balance investigations and related eco-hydrological studies.

To date, the following contours have been logged.

Wetland	Bathym. Survey No.	Date	Depth gauge reading (m)	% of surface water edge mapped	Who	Comment
Blue Gum ¹	1.1	03 Nov 2008	0.07	100%	JL	
"	1.2	17 Sep 2009	0.275	100%	JL	
Chandala	2.1	31 Jul 2008	1.11	≈ 70%	JL	Logged waypoints along W, N and S edges
44	2.2	11 May 2009	0.15	100%	JL	
"		13 May 2009	-	-	JL	Logged waypoints along NE stream inflow.
"	2.3	13 Nov 2009	0.75	≈ 40%	JL	
"	2.4	18 Dec 2009	0.56	100%	JL	
"	2.5	14 Jan 2010	0.335	100%	JL	Many small islands within mapped contour.
Cronin	3	16 July 2009	TBD	≈ 95%	JL	Logged all of basin water edge but not all of inlet channel.
Esperance 26410	4	17 Jul 2008	0.79	100%	JL	
Frasers	5	19 Sep 2009	0.23	100%	JL	
Guraga	6.1	16 Sep 2008	0.41	≈ 7%	JL	Logged waypoints for 0.5km along E edge.
"	6.2	17 Sep 2009	0.65	100%	JL	
Harvey 12632	7.1	06 Aug 2008	0.94	100%	JL	
44		18 Mar 2008	0.00	-	JL	Lake dry. Logged \approx 95% of distinct peat edge.
"	7.2	22 Jul 2009	0.26	100%	JL	
66	7.3	17 Nov 2009	0.46	100%	JL	
McLarty	8.1	27 Aug 2008	1.18	100%	JL	
"	8.2	17 Nov 2009	0.56	100%	JL	
	8.3	20 Dec 2009	0.30	100%	JL	
West Arthur 5456	9	18 Jul 2008	0.15	100%	JL	
Yellilup	10	07 Dec 2009	0.995	100%	AC	
10 Wetlands	20 Surveys		•	•	•	

Notes:

1. Wetland shown in **bold** is in the group of 25 Intensively Monitored wetlands (see Note 10 of Table 1).

Table 8. SWWMP wetlands for which aerial oblique photography is available. High-resolution, low altitude, aerial oblique photographs of the following SWWMP wetlands were captured by DEC during 2008-2012. Requests for these photographs should be directed to jim.lane@dbca.wa.gov.au. A small charge for supply may be required.

No.	Wetland Name ¹	Code	Tenure ²	Local Government Authority	Date of Photography
1	Ace ³	ACE	CPCWA	Lake Grace	17 May 2009
2	Albany 26385 ⁴	ALB1	CPCWA	Albany	21 May 2008
3	Albany 27157	ALB2	CPCWA	Albany	21 May 2008, 28 May 2011
4	Altham ⁵	ALTH	CPCWA	Kent	17 May 2009
5	Anderson	ANDE	CPCWA	Tambellup	21 May 2008
6	Angove	ANGO	CPCWA	Albany	21 May 2008
7	Ardath	ARDA	CPCWA	Bruce Rock	07 June 2010
8	Atkins Yate	ATKI	Private	Lake Grace	17 May 2009
9	Bambun	BAMB	CPCWA	Gingin	06 June 2010
10	Bennetts	BENN	CPCWA	Lake Grace	17 May 2009
11	Beverley ⁶	BEVE	CPCWA / LGA	Beverley / Brookton / Quairading	07 June 2010
12	Biddy	BIDD	CPCWA	Lake Grace	26 May 2010
13	Blue Gum	BLUE	Private	Moora	07 June 2010
14	Boat Harbour 1	BOA1	CPCWA	Denmark	26 May 2008, 27 May 2011
15	Bokan	BOKA	CPCWA	Narrogin	26 May 2010
16	Boyup Brook 18239 ⁶	BOYU	CPCWA	Boyup Brook	19 May 2008
17	Broadwater	BROA	CPCWA	Busselton	6, 11 & 12 May 2011
18	Brown	BROW	CPCWA	Corrigin	07 June 2010
19	Bruce Rock 30969	BRUC	CPCWA	Bruce Rock	26 May 2012
20	Bryde	BRYD	CPCWA	Kent	17 May 2009
21	Byenup	BYEN	CPCWA	Manjimup	24 May 2008, 11 May 2011
22	Cairlocup	CAIR	CPCWA	Kent	17 May 2009
23	Camel	CAME	CPCWA	Cranbrook	21 May 2008
24	Campion	CAMP	CPCWA	Nungarin / Merredin	26 May 2012
25	Capamaura	CAPA	CPCWA	Carnamah	07 June 2010
26	Casuarina	CASU	CPCWA	Katanning	17 May 2009
27	Chandala	CHAN	CPCWA	Chittering	06 June 2010
28	Chittering	CHIT	CPCWA	Chittering	06 June 2010
29	Clifton	CLIF	CPCWA	Mandurah / Waroona	29 May 2011
30	Coblinine	COBL	CPCWA	Dumbleyung	17 May 2009
31	Collets Road	COLL	CPCWA	Jerramungup	16 May 2009
32	Coomalbidgup	CMBG	LGA	Esperance	16 May 2009
33	Coomelberrup	COOM	CPCWA	Dumbleyung	17 May 2009
34	Corrigin 12900 ⁶	CORR	CPCWA	Corrigin	07 June 2010
35	Coyrecup	COYR	CPCWA	Katanning	17 May 2009
36	Crackers	CRAC	CPCWA	Dandaragan	07 June 2010
37	Cranbrook 25812	CRAN	CPCWA	Cranbrook	21 May 2008
38	Cronin	CRON	CPCWA	Kondinin	26 May 2010
39	Davies	DAVI	CPCWA	Augusta-Margaret River	19 May 2008, 11 May 2011
40	Dobaderry	DOBA	CPCWA	Beverley	07 June 2010
41	Dowerin	DOWE	LGA	Dowerin	27 May 2012
42	Dulbinning	DULB	CPCWA	Wickepin	26 May 2010
43	Dumbleyung	DUMB	CPCWA / LGA	Dumbleyung / Wagin	17 May 2009, 26 May 2010
44	Dundas 33113	DUND	CPCWA	Dundas	16 May 2009

Table 8 continued.

No.	Wetland Name ¹	Code	Tenure ²	Local Government Authority	Date of Photography
45	Eganu	EGAN	CPCWA	Coorow	07 June 2010
46	Egret	EGRE	CPCWA	Harvey	19 May 2008
47	Ellen Brook	ELLE	CPCWA	Swan	06 June 2010
48	Eneminga	ENEM	CPCWA	Dandaragan	07 June 2010
49	Esperance 26410	ESP1	CPCWA	Esperance	16 May 2009
50	Esperance 27768	ESP2	CPCWA	Esperance	16 May 2009
51	Esperance 27985	ESP3	CPCWA	Esperance	16 May 2009
52	Esperance 32128	ESP4	CPCWA	Esperance	16 May 2009
53	Esperance 32776	ESP5	CPCWA	Esperance	16 May 2009
54	Flagstaff	FLAG	CPCWA	Woodanilling	17 May 2009
55	Forrestdale	FORR	CPCWA	Armadale	06 June 2010
56	Frasers	FRAS	Private	Dowerin	27 May 2012
57	Gardner	GARD	CPCWA	Albany	21 May 2008
58	Gibbs	GIBB	CPCWA	Armadale	06 June 2010
59	Gingin 31241	GING	CPCWA	Gingin	06 June 2010
60	Gnowangerup 26264	GNO1	CPCWA	Gnowangerup	21 May 2008
61	Gnowangerup 26569	GNO2	CPCWA	Gnowangerup	17 May 2009
62	Goonaping	GOON	CPCWA	Beverley	07 June 2010
63	Goorly	GOOR	UCL	Dalwallinu	27 May 2012
64	Gore	GORE	CPCWA	Esperance	16 May 2009
65	Gounter	GOUN	CPCWA	Kondinin	26 May 2010
66	Gundaring	GUND	CPCWA	Wagin	17 May 2009
67	Guraga	GURA	LGA	Dandaragan	07 June 2010
68	Harvey 12632	HARV	CPCWA	Harvey	19 May 2008
69	Hebitons	HEBI	Private	Mullewa	27 May 2012
70	Hinds	HIND	CPCWA	Wongan-Ballidu	27 May 2012
71	Jandabup	JAND	CPCWA	Wanneroo	06 June 2010
72	Jasper	JASP	CPCWA	Nannup	20 May 2008
73	Jerdacuttup	JERD	CPCWA	Ravensthorpe	16 May 2009
74	Joondalup	JOON	CPCWA	Joondalup	06 June 2010
75	Karakin	KARA	WRC	Gingin	06 June 2010
76	Kent 29020 ⁶	KENT	CPCWA	Kent	17 May 2009
77	Kondinin	KOND	CPCWA	Kondinin	07 June 2010
78	Kwobrup	KWOB	Private	Kent	17 May 2009
79	Kwornicup	KWOR	CPCWA	Plantagenet	21 May 2008
80	Little White	LITT	CPCWA	Narrogin	26 May 2010
81	Logue	LOGU	CPCWA	Carnamah	27 May 2012
82	Maringup	MARI	CPCWA	Manjimup	20 May 2008, 11 & 28 May 2011
83	Martinup	MART	CPCWA	Woodanilling	11 May 2011
84	McLarty	MCLA	CPCWA	Murray	21 May 2008
85	Mears	MEAR	CPCWA	Brookton	07 June 2010, 26 May 2012
86	Mettler	METT	CPCWA	Albany	21 May 2008
87	Miripin	MIRI	CPCWA	Woodanilling	17 May 2009
88	Moates	MOAT	CPCWA	Albany	21 May 2008
89	Mollerin	MOLL	CPCWA	Koorda	26 May 2012
90	Mortijinup	MORT	CPCWA	Esperance	16 May 2009

Table 8 continued.

No.	Wetland Name ¹	Code	Tenure ²	Local Government Authority	Date of Photography
91	Mount Le Grand	MLGR	CPCWA	Esperance	16 May 2009
92	Mt Marshall 26687	MTMA	CPCWA	Mt Marshall	26 May 2012
93	Muir	MUIR	CPCWA	Manjimup	20 & 24 May 2008
94	Mungala	MUNG	CPCWA	Gingin	06 June 2010
95	Murapin	MURA	CPCWA	Woodanilling	17 May 2009
96	Murray 24739	MURR	CPCWA	Murray	21 May 2008
97	Nambung	NAMB	CPCWA	Gingin	06 June 2010
98	Ngopitchup	NGOP	WRC	Broomehill	24 May 2008
99	Ninan	NINA	CPCWA	Wongan-Ballidu	27 May 2012
100	Nine Mile	NINE	CPCWA	Murray	19 May 2008
101	Nonalling	NONA	CPCWA	Corrigin	07 June 2010
102	Noobijup	NOOB	CPCWA	Cranbrook	24 May 2008
103	Noonying	NOON	CPCWA	Tammin	27 May 2012
104	North Parriup	NPAR	CPCWA	Ravensthorpe	16 May 2009
105	Owingup	OWIN	CPCWA	Denmark	20 May 2008
106	Pabelup South	PABE	CPCWA	Jerramungup	16 May 2009
107	Pallarup	PALL	CPCWA	Lake Grace	17 May 2009
108	Parkeyerring	PARK	CPCWA	Wagin	11 May 2011
109	Pillenorup	PILL	CPCWA	Plantagenet	21 May 2008, 28 May 2011
110	Pinjarrega	PINJ	CPCWA	Coorow	07 June 2010
111	Plantagenet 25386	PLAN	CPCWA	Plantagenet	21 May 2008
112	Pleasant View	PLEA	CPCWA	Albany	21 May 2008, 28 May 2011, 28 May 2012
113	Poorginup	POOR	CPCWA	Manjimup	20 May 2008
114	Powell	POWE	CPCWA	Albany	21 May 2008, 28 May 2011
115	Queerearrup	QUEE	LGA	Woodanilling	17 May 2009
116	Range Road Yate	RANG	MWR	Kent	17 May 2009
117	Red (Bruce Rock)	REDB	CPCWA	Bruce Rock	07 June 2010
118	Red (Manjimup)	REDM	UCL	Manjimup	24 May 2008
119	Ronnerup	RONN	CPCWA	Lake Grace	17 May 2009
120	Shark	SHAR	CPCWA	Esperance	16 May 2009
121	Shaster	SHAS	CPCWA	Ravensthorpe	16 May 2009
122	Station	STAT	CPCWA	Esperance	16 May 2009
123	Streets	STRE	Private	Moora	07 June 2010
124a	Taarblin North ⁷	TAAN	CPCWA	Narrogin	26 May 2010
124b	Taarblin South ⁷	TAAR	CPCWA	Narrogin	26 May 2010
125	Thomsons	THOM	CPCWA	Cockburn	06 June 2010
126	Toolibin	TOOL	CPCWA	Wickepin	26 May 2010, 07 Jun 2010
127	Tordit-Gurrup	TORD	CPCWA	Manjimup	20 May 2008 (limited), 11 (E) & 28 (W) May 2011
128	Towerrinning	TOWE	CPCWA	West Arthur	24 May 2008
129	Twin Swamps N-W	TWIN	CPCWA	Swan	06 June 2010
130	Unicup	UNIC	CPCWA	Cranbrook	11, 27 & 28 May 2011
131	Varley	VARL	CPCWA	Kulin	26 May 2010
132	Wagin 2088	WAGI	CPCWA	Wagin	17 May 2009
133	Walbyring	WALB	CPCWA	Wickepin	26 May 2010, 07 Jun 2010
134	Wallering	WALL	CPCWA	Gingin	06 June 2010
135	Walyormouring	WALY	CPCWA	Goomalling	27 May 2012

Table 8 continued.

No.	Wetland Name ¹	Code	Tenure ²	Local Government Authority	Date of Photography
136	Wannamal	WANN	CPCWA	Gingin	06 June 2010
137	Warden	WARD	CPCWA	Esperance	16 May 2009
138	Wardering	WARG	CPCWA	Woodanilling	11 May 2011
139	Warrinup	WARR	CPCWA	Cranbrook	24 May 2008
140	West Arthur 5456	WEST	CPCWA	West Arthur	11 & 27 May 2011
141	Wheatfield	WHEA	CPCWA	Esperance	16 May 2009
142	White (Albany)	WHIA	CPCWA	Albany	21 May 2008
143	White (Narrogin)	WHIN	CPCWA	Narrogin	26 May 2010, 07 Jun 2010
144	White Water	WHIW	CPCWA	Corrigin	07 June 2010
145	Wild Horse	WILD	CPCWA	West Arthur	19 May 2008
146	Wilson	WILS	CPCWA	Manjimup	20 May 2008
147	Yaalup	YAAL	CPCWA	Kent	17 May 2009
148	Yarnup	YARN	CPCWA	Cranbrook	24 May 2008, 27 May 2011
149	Yarra Yarra	YARR	CPCWA	Carnamah	26 May 2012
150	Yealering	YEAL	LGA	Wickepin	07 June 2010
151	Yellilup	YELL	Private	Jerramungup	21 May 2008, 28 May 2011
152	Yurine	YURI	CPCWA	Gingin	06 June 2010

Notes:

- 1. Wetlands without official names at the commencement of monitoring are identified by Local Government Authority and Reserve Number (e.g. Albany 26385).
- CPCWA (Conservation and Parks Commission of Western Australia); LGA (Local Government Authority); MWR (Minister for Water Resources); UCL (Unallocated Crown Land), WRC (Water & Rivers Commission). DBCA has management responsibility for wetlands vested in CPCWA.
- 3. The SWWMP wetlands shown in *italics* have been monitored under SWWMP at various times in the past, but are not currently monitored, not at least under SWWMP.
- 4. Wetlands not shown in italics are 'current' SWWMP wetlands being routinely monitored by the authors for surface water depth, salinity, pH and (until 2007) nutrients, under the State Salinity Strategy. These include the Intensively Monitored wetlands shown in bold.
- 5. Wetlands shown in **bold** are SWWMP wetlands that have been Intensively Monitored by other DEC/DPaW/DBCA scientific staff for potential changes in plant and animal communities, shallow groundwater levels and detailed water chemistry under the State Salinity Strategy. They are a subset of the 'current' wetlands.
- 6. Beverley Lakes is also known as Yenyenning Lakes; Boyup Brook 18239 as Kulicup Swamp; Corrigin 12900 as Paperbark Swamp and Kent 29020 as East Lake Bryde.
- 7. Taarblin North and Taarblin South refer to the northern and southern basins respectively of one wetland (Taarblin).
- 8. The only SWWMP wetlands not yet photographed are Big Boom (Esperance), Gingilup (Nannup), Kulunilup (Cranbrook), Mowen (Augusta Margaret River), Yeagarup (Manjimup) and Yeagarup South (Manjimup). These wetlands have only recently been added to SWWMP (Yeagarup and Yeagarup South in 2011, Big Boom and Gingilup in 2012, Kulunilup in 2014, Mowen in 2015).

Table 9. Number of SWWMP wetlands with 1, 2, 3, etc. years of September and/or¹ November depth, pH and salinity data as at November 2016.

	No. of curr	ently monitor	ed wetlands	No. of historically monitored wetlands		
Number of years of Sep and/or ¹ Nov data at Nov 2016	With Depth data	With pH data	With Salinity data	With Depth data	With pH data	With Salinity data
0					2	2
1		1	1		4	2
2	1	1	1	1	4	4
3	1	1	1	5	10	7
4				4	12	5
5	2	2	2	9	4	8
6	2	3	3	10		5
7				4	2	4
8		2	2		3	1
9		1			5	4
10			1	2	4	
11		2		3	1	5
12		1		3	1	2
13		3	1	8		2
14	1	1	2	3		1
15	2	2	1			
16	3	1	4			
17	7	6	7			
18	4	3	2			
19		1	1			
20	1	1			1	
21	2	3	2			1
22	2	5	5	1		
23	2	4	3			
24	4	4	1			
25	3	5	4			
26		3	5			
27 28	1	3 2	5			
29	3		3			
		3	2			
30 31	1	6	4			
31	6	5	3			
32	4	4	3 4			
33	5	10	1			
35	4	10	3			
36	6	2	8			
37	12	2	10			
38	16		7			
39	7		4			
		105				
Total Wetlands	105	105	105	53	53	53

SUMMARY

	No. of curr	ently monito	red wetlands	No. of historically monitored wetlands		
Number of years of Sep and/or¹ Nov data at Nov 2016	Depth With pH Sa		With Salinity data	With Depth data	With pH data	With Salinity data
≥ 10	99	94	95	20	7	11
≥ 20	82	74	76	1	1	1
≥ 30	63	41	46	0	0	0

^{1.} The objective is to monitor all SWWMP wetlands in both September *and* November each year. However, on occasions, circumstances may prevent data collection at one or a few wetlands in either Sept or Nov (rarely at same wetland in both months) of a particular year.

^{2.} More wetlands have 10+, 20+, 30+ years of depth data than salinity (or pH) data because in most years some wetlands are dry in Sept and/or Nov. Fewer wetlands have 10+, 20+, 30+ years of pH data than salinity data because routine pH monitoring began several years after depth and salinity monitoring.

^{3.} Taarblin North is not included in this Table. It has been monitored for a shorter period than Taarblin South, which is included. They are two connected basins of the same wetland (Lake Taarblin).

APPENDICES

APPENDIX 1. Reports, publications and databases in which use is made of SWWMP data.

- Adeney, J.A. (2001). Cyanobacterial issues in the Lake Powell / Torbay Inlet drainage system. CSIRO Land and Water, Perth, Technical Report 44/01.
- ANCA (1993). A Directory of Important Wetlands in Australia. [First edition]. Australian Nature Conservation Agency, Canberra. 719pp.
- ANCA (1996). A Directory of Important Wetlands in Australia, Second edition. Australian Nature Conservation Agency, Canberra. 964pp.
- Bari, M.A. & Ruprecht, J.K. (2003). *The salt and water balance modelling of Dumbleyung Lake, Western Australia*, In: *Hydro 2003*, Proceedings of 28th National Hydrology and Water Resources Symposium, 10-14 November 2003, Wollongong, NSW. The Institution of Engineers, Australia.
- Bartle, J., Graham, G., Lane, J. & Moore, S. (1987). Forrestdale Lake Nature Reserve: management plan, 1987-1992. WA Department of Conservation & Land Management, Management Plan 3. 122pp.
- Beggs, R. (2014). *Hydroclimatological change in Lake Clifton*. Master of Environmental Science Thesis. University of Western Australia. 45pp.
- Bennelongia (2008a). Waterbird monitoring of the Lake Warden and Lake Gore wetland systems, October 2007. Report 2008/18 prepared by Bennelongia Environmental Consultants for SCRIPT and WA Dept. of Environment & Conservation. 27pp.
- Bennelongia (2008b). Waterbird monitoring of the Lake Warden and Lake Gore wetland systems, February 2008. Report 2008/26 prepared by Bennelongia Environmental Consultants for Esperance Regional Forum. 29pp.
- Bennelongia (2009). Waterbird monitoring of the Lake Warden and Lake Gore wetland systems, November 2008. Report 2009/64 prepared by Bennelongia Environmental Consultants for Esperance Regional Forum Inc. 25pp.
- Brock, M.A. & Lane, J.A.K. (1983). The aquatic macrophyte flora of saline wetlands in Western Australia in relation to salinity and permanence. Hydrobiologia 105:63-76.
- Cake, J. (1998). A compilation of historical water level data for wetlands in the Perth metropolitan area. Unpublished report for WA Department of Conservation & Land Management.
- Cale, D.J. (2008). Wetland survey of the Lake Bryde natural diversity recovery catchment: waterbirds, aquatic invertebrates and water chemistry. WA Department of Environment & Conservation. 40pp.
- Cale, D.J. (2013). Wetland Biodiversity Monitoring Program: Towerrining Lake fauna and water chemistry datasets, 1997-2012. WA Department of Environment & Conservation, Perth. Accessed 10/06/2015 from Department of Parks & Wildlife Library in-house electronic 'Conservation Catalogue'.
- Cale, D.J. & Halse, S.A. (2004a-u). Salinity Action Plan Wheatbelt Wetlands Monitoring Programme: Altham, Ardath, Bennetts, Blue Gum, Bryde, Campion, Coomalbidgup, Coomelberrup, Coyrecup, Eganu, Fraser, Logue, Noobijup, Paperbark, Parkeyerring, Pleasant View, Ronnerup, Towerrinning, Walyormouring, Wheatfield and Yaalup waterbirds. A series of 21 waterbirds pamphlets published by WA Department of Environment & Conservation, Perth.
- Cale, D.J., Halse, S.A. & Walker, C.D. (2004). Wetland monitoring in the Wheatbelt of south-west Western Australia: site descriptions, waterbird, aquatic invertebrate and groundwater data. Conservation Science, W. Aust. 5(1):20-135.
- Cale, D., Lyons, M., McCormick, C., Pinder, A. & Walker, C. (2010). State Salinity Strategy wetland biodiversity monitoring report: Lake Eganu 1998 to 2007. WA Department of Environment & Conservation. 40pp.
- Cale, D.J., McCormick, C., Lyons, M.N. & Pinder, A.M. (2011) State Salinity Strategy wetland biodiversity monitoring report: Lake Wheatfield 1997 to 2009. WA Department of Environment & Conservation report. 62pp.
- Cale, D.J. & Pinder, A.M. (2014). *Understanding the responses of aquatic fauna to altered hydrology in Wheatbelt wetlands*. Information Sheet 80/2014. Science & Conservation Division, WA Department of Parks & Wildlife. 2pp. http://www.dpaw.wa.gov.au/images/documents/about/science/pubs/infosheets/sdis080.pdf
- Clarke, A.G. & Lane, J.A.K. (2003). A waterbird census of selected wetlands along the coastal margins of the Esperance District, Feb.-Mar. 2003: report. Department of Conservation & Land Management, Kensington, WA. 38 p.
- CALM (2000). Wetlands nominated by the Government of Western Australia for inclusion on the List of Wetlands of International Importance. Nominating document prepared by WA Department of Conservation & Land Management, November 2000.
- CALM (2003). Information Sheet on Ramsar Wetlands (RIS): Updated RIS's for the 'Forrestdale & Thomsons Lakes', 'Lake Gore', 'Muir-Byenup System', 'Peel-Yalgorup System', 'Toolibin Lake' and 'Lake Warden System' Ramsar Sites. http://www.naturebase.net/pdf/national_parks/wetlands/fact_sheets/lake_gore1.doc
- Clarke, A., Lane, J. & Jaensch, R. (2011). Surveys of waterbirds in selected wetlands of south-western Australia in spring-summer 2009-10, with further assessment of changes in habitat and waterbird usage over 2-3 decades. WA Department of Environment & Conservation report. 101pp.
- CCWA (2009). Yalgorup National Park Management Plan 1995-2005. Performance Assessment Report. Conservation Commission of Western Australia, CRMPPA 02/08. 33+pp.
- CCWA (2014). Salinity management in the south-west of Western Australia. Conservation Commission of Western Australia, Assessment number: IBPA-01/14. 37+pp.

- Davies, C.G. & McSweeney, S. (2012). Pre-Development Variable Density Groundwater Modelling Report- Preston Beach Town Site Strategy. Prepared for Preston Beach Development Joint Venture Pty Ltd.
- Davies, S. (2010). An investigation of the cause and effects of increased salinity in a freshwater coastal wetland: Lake Davies, Western Australia. Report submitted for unit ENV421 Environmental Science Project for Degree of Bachelor of Environmental Science, Murdoch University, May 2010.
- Davis, J.A., McGuire, M., Halse, S.A., Hamilton, D., Horwitz, P., McComb, A.J., Froend, R.H., Lyons, M. & Sim, L. (2003). What happens when you add salt?: predicting impacts of secondary salinisation on shallow aquatic ecosystems using an alternative states model. Australian Journal of Botany 51:715–724.
- DEC (2009). WetlandBase (an online State wetlands database). [www.dec.wa.gov.au/management-and-protection/wetlands/wetlandbase/view-wetlandbase-online in June 2009].
- DEC (2009). Ecological Character Description of the Lake Gore Ramsar Site: A Report by the Department of Environment and Conservation. Prepared by G. Watkins of the WA Dept. of Environment & Conservation. 139pp.
- DEC (2009). Ecological Character Description of the Lake Warden System Ramsar Site: A Report by the Department of Environment and Conservation. Prepared by G. Watkins of the WA Dept. of Environment & Conservation. 168pp.
- DEWHA (2009). Ramsar Sites. In Australian Wetlands Database, Department of the Environment, Water, Heritage and the Arts, Canberra. [www.environment.gov.au/water/publications/environmental/wetlands/database/ in June 2009].
- Doupe, R.G. & Horwitz, P. (1995). The value of macroinvertebrate assemblages for determining priorities in wetland rehabilitation: a case study from Lake Toolibin, Western Australia. J. Roy. Soc. West. Aust. 78:33-38.
- DoW (2006). *Upper Avon River Recovery Plan: Section 20 Yealering Lakes*. Report No. RRP 12. Prepared by Viv Read and Associates for WA Department of Water and the Avon Waterways Committee.
- Elscot, S.V., Lane, J.A.K., Clarke, A.G. & Muir, W.P. (2009). Nomination and improved documentation of nationally important wetlands in under-represented IBRA regions in Western Australia. WA Department of Conservation & Land Management. 77pp.
- Environment Australia (2001). A Directory of Important Wetlands in Australia, Third edition. Environment Australia, Canberra. [www.environment.gov.au/water/publications/environmental/wetlands/database/ in June 2009].
- EPA (2007). State of the environment report, Western Australia, 2007: Inland waters. Report by the Environmental Protection Authority of Western Australia. www.soe.wa.gov.au/report/inland-waters/loss-or-degradation-of-wetlands.html
- Farrell, C. & Cook, B. (2009). Ecological Character Description of the Muir-Byenup System Ramsar Site South-west Western Australia: Report prepared for the WA Department of Environment and Conservation, CENRM085. Centre of Excellence in Natural Resource Management, University of WA.
- Frodsham, T. (2007). Wetland conservation in the Jerdacuttup-Ravensthorpe area, WA. Management of the Lake Shaster and Jerdacuttup wetland suites: Assessment and recommendations. Report by Green Skills for the South Coast NRM Team. c.35pp.
- Froend, R.H. (1986). *Preliminary study of the water quality at Lake Towerrinning*. Report to the Lake Towerrinning Committee, Shire of West Arthur. Department of Botany and Centre for Water Research. University of WA, Nedlands. 28pp.
- Froend, R.H., Halse, S.A. & Storey, A.W. (1997). *Planning for the recovery of Lake Toolibin*. Wetlands Ecology and Management 5:73-85.
- Froend, R.H. & Loomes, R. (2001). Relationships between water level, salinity and the emergent and fringing vegetation of Byenup-Muir wetlands. Report to WA Department of Conservation & Land Management. Edith Cowan University, Centre for Ecosystem Management, 26pp.
- Froend, R.H. & McComb, A.J. (1991). An account of the decline of Lake Towerrinning, a wheatbelt wetland. J. Roy. Soc. West. Aust. 73(4):123-128.
- Froend, R.H. & Storey, A.W. (1996). Monitoring design and data analysis, Toolibin Lake and catchment. Part 1: Review and analysis of monitoring data. Report prepared for WA Department of Conservation & Land Management.
- Gautam, B., William, D., McSweeney, S. & Davies, C.G. (2012). Pre-Development Groundwater and Nutrient Modelling Report Preston Beach Town Site Strategy. Prepared for the Preston Beach Development Joint Venture Pty Ltd.
- George, R. & Bennett, D. (1992). Lake Towerrinning catchment rediversion and waterway. May 1992 Working Notes. Appendix 2. Submission to NPNCA. West Arthur Land Conservation District, Towerrinning Catchment Group. West. Aust. Dept. of Agriculture, Division of Resource Management.
- George, R. & Bennett, D. (1994). Lake Towerrinning hydrology. p.15 in Lake Towerrinning Landcare Group: Looking forward to a productive future. Information notes for meeting and catchment tour, Duranillin Hall, 22 September 1994.
- Gibson, N. & Keighery, G.J. (2000). Assessment of the nature conservation values of the Byenup-Muir peat swamp system, south western Australia: flora and vegetation. Unpublished report for Environment Australia prepared by Department of Conservation & Land Management., Perth [makes significant use of SWWMP photography].
- Gibson, N. & Keighery, G.J. (2000). Flora and vegetation of the Byenup-Muir reserve system, south-west Western Australia. CALMScience 3(3):323-402.
- Gibson, N., Keighery, G.J. & Lane, J.A.K. (2004). Five years monitoring of the wetlands in the Lake Muir-Unicup system, south-western Australia. J. Roy. Soc. West. Aust. 87:29-33.
- Goodsell, J.T. (1990). Distribution of waterbird broods relative to wetland salinity and pH in south-western Australia. Australian Wildlife Research 17:219-229.

- Government of Western Australia (1996). Salinity: a situation statement for Western Australian. Report to the Minister for Primary Industry and the Minister for the Environment prepared by the Chief Executive Officers of Agriculture Western Australia, the Department of Conservation & Land Management, the Department of Environmental Protection and Water and Rivers Commission, November 1996.
- Halse, S.A. (1981). Faunal assemblages of some saline lakes near Marchagee, Western Australia. Australian Journal of Marine and Freshwater Research 32:133-142.
- Halse, S.A. (1987). Probable effect of increased salinity on the waterbirds of Lake Toolibin. Technical Report No.15. WA Department of Conservation & Land Management, Perth.
- Halse, S.A. & Jaensch, R.P. (1989). Breeding seasons of waterbirds in south-western Australia: the importance of rainfall. Emu 89:232-249.
- Halse, S.A., Jaensch, R.P., Munro, D.R. & Pearson, G.B. (1990). *Annual waterfowl counts in south-western Australia 1988/89*. WA Department of Conservation & Land Management Technical Report No.25. 43pp.
- Halse, S.A., Pearson, G.B., McRae, J.M. & Shiel, R.J. (2000). Monitoring aquatic invertebrates and waterbirds at Toolibin and Walbyring lakes in the Western Australian wheatbelt. J. Roy. Soc. West. Aust. 83:17-28.
- Halse, S.A., Pearson, G.B. & Patrick, G.B. (1993). Vegetation of depth-gauged wetlands in nature reserves of south-west Western Australia. Technical Report 30. Department of Conservation & Land Management, Perth.
- Halse, S.A., Ruprecht, J.K. & Pinder, A.M. (2003). Salinisation and prospects for biodiversity in rivers and wetlands of south-west Western Australia. Australian Journal of Botany 51:673–688.
- Halse, S.A., Williams, M.R., Jaensch, R.P. & Lane, J.A.K. (1993). Wetland characteristics and waterbird use of wetlands in southwestern Australia. Wildlife Research 20:103-126.
- Hopkinson, K. (2004). Wetland conservation at Albany WA: Catchment management of the wetlands of the Two Peoples Bay Nature Reserve. Report prepared by Green Skills for WA Department of Environment and WA Department of Conservation & Land Management and the Natural Heritage Trust. 22pp., plus appendices.
- Jaensch, R.P., Clarke, A.G. & Lane, J.A.K. (2009). Surveys of waterbirds in selected wetlands of south-western Australia in springsummer 2008-9, with an assessment of changes to habitat and waterbird usage over 2-3 decades. Report by Wetlands International -Oceania, Brisbane, to WA Department of Environment & Conservation.
- Jaensch, R.P & Vervest, R.M (1988). Waterbirds in the eastern Muir wetlands, 1986-1987. Royal Australasian Ornithologists Union Report 47. 21pp.
- Jaensch, R.P & Vervest, R.M (1989). Breeding colonies of the Great Egret in Western Australia, 1986-88. Royal Australasian Ornithologists Union Report 33. 23pp.
- Jaensch, R.P., Vervest, R.M. & Hewish, M.J. (1988). Waterbirds in nature reserves of south-western Australia 1981-1985: Reserve accounts. Royal Australasian Ornithologists Union Report 30. 290pp.
- JDA (1996). Lake Bryde LCDC: Feasibility of drainage modifications. Consultant's report by Jim Davies and Associates, Ref. J262a.
- JDA (2002). Environmental impact assessment of surface water management proposals within Lake Bryde Recovery Catchment: Water and salt balance modelling. Report by JDA Consulting Hydrologists for Viv Read & Associates, Perth (Appendix 1 of VRA 2002).
- JDA (2011). Living Lakes Project Stage 1: Part 1 Report. Feasibility Study in the Wheatbelt and Adjoining Regions. Report by JDA Consultant Hydrologists with Advanced Choice Economics Pty Ltd, Land Assessment Pty Ltd and Woodgis Environmental Assessment and Management, for the WA Dept. of Regional Development & Lands. 92+pp.
- JDA (2012). Living lakes Project Stage 1: Part 2 Report. Feasibility study of Lakes Towerrinning, Ewlyamartup and Yealering. Report by JDA Consulting Hydrologists with Land Assessment Pty Ltd, Woodgis Environmental Assessment and Management and Advanced Choice Economics Pty Ltd for the WA Department of Regional Development and Lands. 231pp.
- Jones, S., Pinder, A., Sim, L. & Halse, S. (2008). Evaluating the conservation significance of basin and granite outcrop wetlands within the Avon Natural Resource Management region: Stage one assessment method. WA Department of Environment and Conservation.
- Jones, S.M., Pinder, A.M., Sim, L.L. & Halse, S.A. (2009). Evaluating the conservation significance of basin wetlands within the Avon Natural Resource Management Region: Stage Three Assessment Method. WA Dept. of Environment & Conservation. 100pp.
- Knott, B., Bruce, L., Lane, J., Konishi, Y. & Burke, C. (2003). Is the salinity of Lake Clifton (Yalgorup National Park) increasing? J. Roy. Soc. West. Aust. 86:119-122.
- Land Assessment Pty Ltd & Woodgis Environmental Consultants (2102). Living Lakes Feasibility Study Environmental Report. Prepared for JDA Consultant Hydrologists on behalf of WA Department of Regional Development & Lands. 107pp.
- Landform Research (2003). Proposed Shark Lake industrial park to provide a land port for the bulk storage of goods for the South East Region, WA. Part 2: Hydrological and geotechnical assessment. Report prepared for the Shire of Esperance and Esperance Port Authority.
- Lane, J.A.K. (1985). Important aspects of duck hunting in Australia, with particular reference to Western Australia. In: Proceedings of the Birds and Man Symposium held in Johannesburg, 10-15 April 1983. Witwatersrand Bird Club, Johannesburg. pp. 281-307.
- Lane, J.A.K. (1986). 1987 duck shooting season South West and Eucla Land Divisions. Report for WA Department of Conservation & Land Management, 12pp.
- Lane, J.A.K. (1987). *Duck shooting seasons* 1988. Preliminary report of November 19th, 1987 for WA Department of Conservation & Land Management, 9pp. [A full report was to be presented on November 30th].

- Lane, J.A.K. (1989). Consideration of possible duck shooting seasons in Western Australia in 1990. Report for WA Department of Conservation & Land Management, 22pp.
- Lane, J.A.K. (1994). The Yenyenning Lakes system: a report on experimental management of outflows at Qualandary crossing from 1985-1990 and recommendations for future management. Report for WA Department of Conservation & Land Management. 36pp.
- Lane, J., Clarke, A. & Jaensch, R. (2016). Surveys of waterbirds in selected wetlands of south-western Australia in spring-summer 2010-11, with further assessment of changes in habitat and waterbird usage over 2-3 decades. WA Department of Parks & Wildlife report. 103pp.
- Lane, J.A.K., Clarke, A.G., Winchcombe, Y.C., Pearson, G.B., Muir, W.P., Johnson, B.W. & Elscot, S.V. (2009a). South West Wetlands Monitoring Program Report 1977-2007. WA Department of Environment & Conservation, Busselton. 331pp.
- Lane, J.A.K., Clarke, A.G., Winchcombe, Y.C., Pearson, G.B., Muir, W.P., Johnson, B.W. & Elscot, S.V. (2009b). *South West Wetlands Monitoring Program Report 1977-2008*. WA Department of Environment & Conservation, Busselton. 142pp.
- Lane, J.A.K., Clarke, A.G. & Winchcombe, Y.C. (2010). South West Wetlands Monitoring Program Report 1977-2009. WA Department of Environment & Conservation, Busselton. 148pp.
- Lane, J.A.K., Clarke, A.G. & Winchcombe, Y.C. (2011). South West Wetlands Monitoring Program Report 1977-2010. WA Department of Environment & Conservation, Busselton. 156pp.
- Lane, J.A.K., Clarke, A.G. & Winchcombe, Y.C. (2013a). South West Wetlands Monitoring Program Report 1977-2011. WA Department of Environment & Conservation, Busselton. 158pp.
- Lane, J.A.K., Clarke, A.G. & Winchcombe, Y.C. (2013b). South West Wetlands Monitoring Program Report 1977-2012. WA Department of Parks & Wildlife, Busselton. 168pp.
- Lane, J.A.K., Clarke, A.G. & Winchcombe, Y.C. (2015a). South West Wetlands Monitoring Program Report 1977-2013. WA Department of Parks & Wildlife, Busselton. 174pp.
- Lane, J.A.K., Clarke, A.G. & Winchcombe, Y.C. (2015b). South West Wetlands Monitoring Program Report 1977-2014. WA Department of Parks & Wildlife, Busselton. 181pp.
- Lane, J.A.K., Clarke, A.G. & Winchcombe, Y.C. (2016a). Water levels and rainfalls of 14 south-western Australian wetlands: Continuous recordings from 2009-2015. WA Department of Parks & Wildlife, Busselton. 46pp.
- Lane, J.A.K., Clarke, A.G. & Winchcombe, Y.C. (2016b). South West Wetlands Monitoring Program Report 1977-2015. WA Department of Parks & Wildlife, Busselton. 181pp.
- Lane, J.A.K. & Munro, D.R. (1981). 1980 review of rainfall and wetlands in the south-west of Western Australia. WA Department of Fisheries & Wildlife, Report 47. 23pp.
- Lane, J.A.K. & Munro, D.R. (1982). 1981 review of rainfall and wetlands in the south-west of Western Australia. WA Department of Fisheries & Wildlife, Report 56. 38pp.
- Lane, J.A.K. & Munro, D.R. (1983). 1982 review of rainfall and wetlands in the south-west of Western Australia. WA Department of Fisheries & Wildlife, Report 58. 41pp.
- Lane, J.A.K. & Munro, D.R. (1983). 1983 review of rainfall and wetlands in the south-west of Western Australia. Report for WA Department of Fisheries & Wildlife. 20pp.
- Lane, J.A.K. & Munro, D.R. (1984). 1984 review of rainfall and wetlands in the south-west of Western Australia. Report for WA Department of Conservation & Land Management. 23pp.
- Lane, J.A.K. & Munro, D.R. (1985). 1985 review of rainfall and wetlands in the south-west of Western Australia. Report for WA Department of Conservation & Land Management. 19pp.
- Lane, J.A.K., Pearson, G.B., Clarke, A.G., Winchcombe, Y.C. & Munro, D.R. (2004). *Depths and salinities of wetlands in south-western Australia:* 1977-2000. WA Department of Conservation & Land Management, Busselton. 129pp.
- Lane, J.A.K., Winchcombe, Y.C. & Clarke, A.G. (2015c). Thirty year (1981-2010) trends in depths and rainfalls of south-western Australian wetlands. WA Department of Parks & Wildlife, Busselton. 108pp.
- Lane, J.A.K., Winchcombe, Y.C. & Clarke, A.G. (2016c). Salinity profiling of Lake Jasper, south-western Australia, in November 2015. WA Department of Parks & Wildlife, Busselton. 26pp.
- Lizamore, J., Simons, J., Davies, S., Pinder, A. & Vogwill, R. (2013). *Managing and adapting to secondary salinity and altered hydrology in a Ramsar listed lake suite: Lake Warden wetland system case study*. Abstract of paper presented at the WA State Coastal Conference, Balancing communities and coasts, Esperance, 2013. WA Department of Parks & Wildlife. pp.1-2.
- Lyons, M.N., Halse, S.A., Gibson, N., Cale, D.J., Lane, J.A.K., Walker, C.D., Mickle, D.A & Froend, R.H. (2007). *Monitoring wetlands in a salinizing landscape: case studies from the wheatbelt region of Western Australia*. Hydrobiologia 591:147–164.
- McLernon, C. (1996). N311 Management of aquatic systems. Assignment 4. Wetland project (final report). [concerns Lakes Warden and Mullet, Esperance]. Murdoch University, Perth.
- McLure, N. & Horwitz, P. (2009). An investigation of aquatic macroinvertebrate occurrence & water quality at Lake Chandala, Western Australia. School of Natural Sciences, Edith Cowan University report. 36pp.
- McSweeney, S., Davies, C.G., Gautam, B. & Hewitt, S. (2011). *Hydrogeological Conceptualisation Report Preston Beach Town Site Strategy*. Prepared for Preston Beach Developments Joint Venture Pty Ltd.

- New, C.E.S., Smith, R.A., Hearn, R.W. & Wheeler, I.B. (2004). *Groundwater-lake interactions in the Lake Muir Unicup Recovery Catchment*. 1st National Salinity Engineering Conference, 9-12 November 2004, Perth, Western Australia.
- Nowicki, A., Kern, S., Pinder, A. & Daniel, G. (2008). Resource condition report for significant Western Australian wetland: Lake Guraga. Report of WA Department of Environment & Conservation. 34pp.
- Nowicki, A., Kern, S., Pinder, A. & Daniel, G. (2009). Resource condition report for significant Western Australian wetland: Coyrecup Lake. Report of WA Department of Environment & Conservation. 32pp.
- Peck, A.J. (2000). Salt lake hydrology: potential impact of drainage schemes. Paper presented at Hydro 2000, 3rd International Hydrology and Water Resources Symposium, 20-23 November 2000, Perth, Western Australia.
- Pennifold, M. & Cale, D (2007). Wetland monitoring of three lakes in the Wheatbelt. Abstract (MS2007-169) of conference presentation.
- Pennifold, M. & Cale, D (2008). Wetland monitoring of three lakes in the Wheatbelt. Conference poster presentation.
- Pickering. R. (2011). Bitterns in the west. Page 7 in: The Bittern Chronicle, Birds Australia, Issue 3 Sept 2011.
- Pickering, R. (2013). Australasian Bittern in Southwest Australia. BirdLife Australia publication. 120pp.Pickering, R. (2013). Australasian Bittern in Southwest Australia. Report on investigations supported principally by Birdlife Western Australia, WA Department of Environment & Conservation and LotteryWest. 120pp.
- Pinder, A., Cale, D., Halse, S. & Leung, A. (2012). Waterbird monitoring of the Warden and Gore wetlands in November 2010 and February 2011. WA Department of Environment & Conservation. 39+pp.
- Pinder, A., Cale, D., Halse, S. & Quinlan, K. (2012). Waterbird monitoring of the Warden and Gore wetlands in December 2011 and February 2012. WA Department of Environment & Conservation. 48+pp.
- Pinder, A.M., Cale, D.J., Lane, J.A.K. & Lyons, M.N. (2010). A review of the State Salinity Strategy wetland monitoring program 1996 to 2007. WA Department of Environment & Conservation.
- Pinder, A., Cale, D., Leung, A. & Halse, S. (2010). Waterbird and invertebrate monitoring of the Warden and Gore wetlands in November 2009 and February 2010. WA Department of Environment & Conservation. 43+pp.
- Pinder, A., Cale, D. & Lizamore, J. (2013). Restore it and they will come? Hydrology and waterbirds in the Lake Warden wetlands. WA Department of Parks & Wildlife, 2013. Abstract of paper presented at: WA State Coastal Conference, Balancing communities and coasts, Esperance, 2013.
- Pinder, A., Cale, D. & Quinlan, K. (2015). 2015 update on monitoring of waterbirds of the Warden and Gore Wetland systems (2006 to 2015). WA Department of Parks & Wildlife. 23pp.
- Pinder, A., Lane, J., Lyons, M. & Cale, D. (2015). Aquatic fauna of the seasonal wetlands in Wandoo National Park. Digital presentation at the Clay-Based Wetlands Workshop, held at the Margaret Forrest Centre, John Forrest National Park, on 13 Nov 2015.
- Pinder, A. & Lizamore, J. (2012). Change in waterbird communities of the Warden wetlands. WA South Coast Shorebird Network Newsletter 4, pp.2-3.
- Robertson, D. & Massenbauer, T. (2005). Applying hydrological thresholds to wetland management for waterbirds, using bathymetric surveys and GIS. MODSIM Conference Proceedings, Melbourne.
- Sim, L.L. (2005). *Transitions between ecological regimes in salinising wetlands*. Thesis for the degree of Doctor of Philosophy. School of Environmental Science, Murdoch University, Perth.
- Sim, L., Nowicki, A., Pinder, A., Prideaux, C., Cale, D. & Coote, M. (2008). *Trialling a framework and indicators for wetland extent, distribution and condition in Western Australia: final report to the National Land and Water Resource Audit.* WA Department of Environment & Conservation. 81pp.
- Smith, M.D., Goater, S.E., Reichwaldt, E.S., Knott, B. & Ghadouani, A. (2010). Effects of recent increases in salinity and nutrient concentrations on the microbialite community of Lake Clifton (Western Australia): are the thrombolites at risk? Hydrobiologia 649(1):207-216
- Smith, R.A. (2003). *Hydrogeology of the Muir-Unicup catchments*. Water and Rivers Commission, Perth. Salinity and Land Use Impacts Report SLUI 22.
- Storey, A.W., Lane, J.A.K. & Davies, P.M. (1997). Monitoring the ecological character of Australia's wetlands of International importance (Ramsar Convention). WA Department of Conservation & Land Management, 115pp.
- Susac, R., Nowicki, A., Kern, S., Pinder, A. & Daniel, G. (2008). Resource condition report for a significant Western Australian wetland: Lake Logue. Report of WA Department of Environment & Conservation. 38pp.
- URS (2002). Feasibility of engineering works to improve water quality in Lake Mears. Report prepared for WA Department of Conservation & Land Management, Narrogin, by URS Australia Pty Ltd, Perth.
- VRA (2002). Impact assessment of surface water management proposal for the Lake Bryde Recovery Catchment. Report prepared by Viv Read and Associates for the WA Department of Conservation & Land Management.
- Watkins, D. & McNee, S. (1985). Typha at Lake Forrestdale. Unpublished report to WA Department of Fisheries & Wildlife. 54pp.
- WRC (2002). Yenyenning Lakes Management Strategy 2002-2012. Water and Rivers Commission, Water Resource Management Series, No. WRM 32.
- WRC & Hopkinson, K. (1999). Draft recommendations for the management of the Bremer wetlands: Swamp Rd catchment, Gairdner Study Group catchment, Devils Swamp catchment. Water and Rivers Commission, Albany.

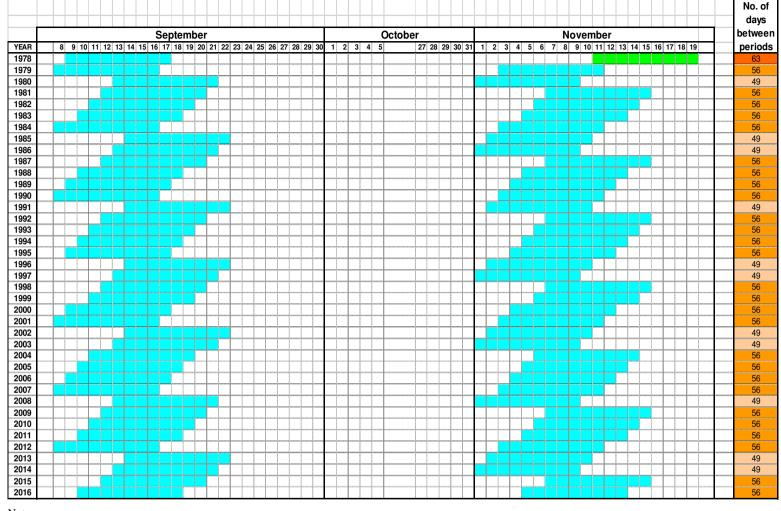
APPENDIX 2. Recreation and SWWMP wetlands.

APPENDIX 3. 'Waterbird Spectaculars'.

APPENDIX 4. Threatened species in SWWMP wetlands

Readers are referred to the 2014 annual SWWMP report (Lane $\it et~al.~2015b$) for these Appendices.

This is an updated version of Appendix 93 of Lane et al. (2015c)

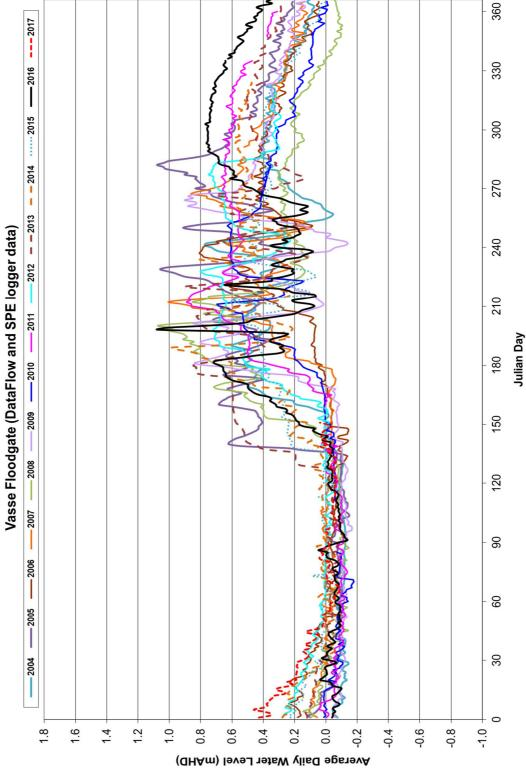


Notes:

- 1. While SWWMP monitoring began (at only four wetlands) in 1977, routine September and November monitoring periods were not adopted until 1978.
- 2. The routine September monitoring period is the nine day period commencing on the second Saturday of the month.
- 2. The routine November monitoring period is the nine day period commencing on the first Saturday of the month.
- 3. In 1978 only, the routine November monitoring period began on the second Saturday of the month (not on the first Saturday as in all subsequent Novembers).
- 4. 'No. of days between periods' is number of days from start of routine September monitoring period until start of routine November monitoring period each year.
- 5. The day (1-9) of monitoring of *individual wetlands* was variable within monitoring periods. For example, a wetland could have been monitored on the first day of a monitoring period on one occasion and the last day of the monitoring period on another.

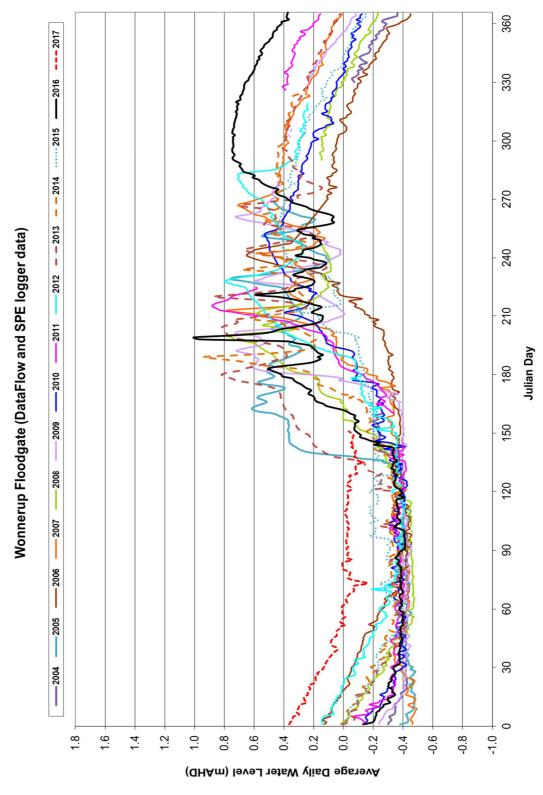
APPENDIX 6a. Vasse estuary water levels, 2004-2016.

Water levels of Vasse estuary, a key component of the Vasse Wonnerup Ramsar Site, are managed by operation of floodgates on its exit channel (Lane *et al.* 1997). SWWMP personnel maintain continuous water level monitoring equipment on Vasse estuary as an adjunct to SWWMP. Water level management is a critical factor in maintenance of Vasse-Wonnerup's internationally significant waterbird populations (Government of Western Australia 1990, 2000; Lane 1990; Lane *et al.* 2007).



APPENDIX 6b. Wonnerup estuary water levels, 2004-2016.

Water levels of Wonnerup estuary, a key component of the Vasse-Wonnerup Ramsar Site, are managed by operation of floodgates on its exit channel (Lane *et al.* 1997). SWWMP personnel maintain continuous water level monitoring equipment on Wonnerup estuary as an adjunct to SWWMP. Water level management is a critical factor in maintenance of Vasse-Wonnerup's internationally significant waterbird populations (Government of Western Australia 1990, 2000; Lane 1990; Lane *et al.* 2007).



GRAPHS

Depth, salinity and pH graphs are presented on the following pages for all 105 currently monitored SWWMP wetlands.

Graphs are arranged in the same order (alphabetical by wetland name) as in Table 1, where coordinates, tenure and location (by Local Government Authority) are provided.

Filled symbols indicate data collected during the September and November routine monitoring periods.

Empty symbols indicate data collected during the January, March, May and July routine monitoring periods. Monitoring in these four periods was conducted routinely until May 1985 (the end of a four-year assessment of waterbird use of South West Wetland Nature Reserves; Jaensch *et al.* 1988) and has been occasional and opportunistic since that time.

Notes beneath graphs indicate:

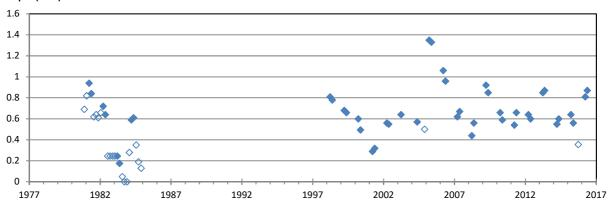
- The 25 wetlands Intensively Monitored by DEC/DPaW/DBCA scientific staff for additional biological and physico-chemical attributes (see second-last paragraph of Section 3 and Note 10 of Table 1).
- Listing as a Wetland of International Importance under the 'Ramsar' *Convention on Wetlands* (Government of Western Australia 1990, 2000; Ramsar Secretariat 2013) and listing in 'A *Directory of Important Wetlands in Australia*' (ANCA 1996; Environment Australia 2001; Elscot *et al.* 2009).
- Inclusion in a current or former Natural Diversity Recovery Catchment (Government of Western Australia 1996a; Wallace & Lloyd 2008).

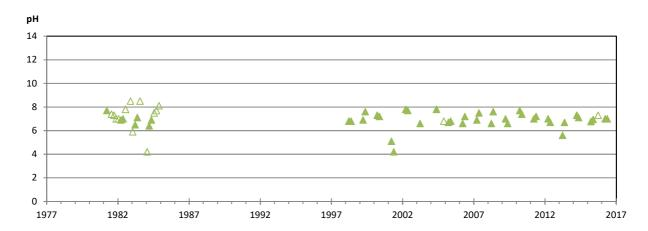
Data collected (mainly opportunistically) *outside* the six routine (nine-day) monitoring periods of September, November, January, March, May and July each year are not shown.

Nutrient (Total N & P) data from most currently-monitored wetlands, and water level, salinity, pH and nutrient data from historically-monitored SWWMP wetlands, may be found in Lane *et al.* (2009a).

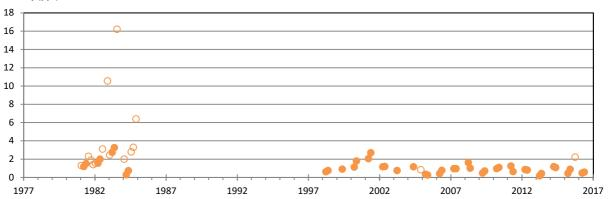
ALBANY 26385







Salinity (ppt)



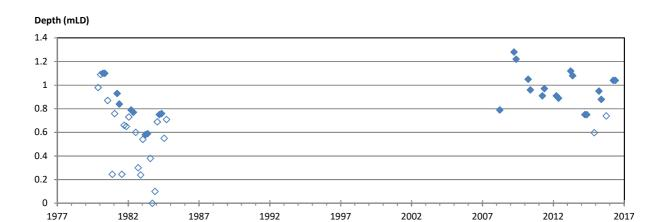
Notes:

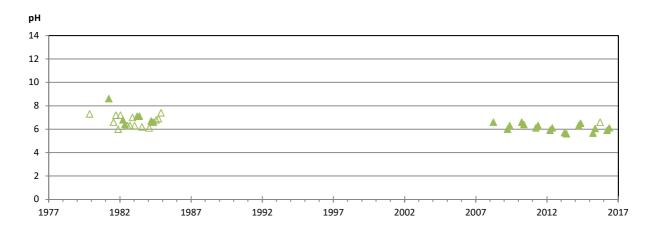
- 1. Year labels are positioned at 1st July each year.
- 2. Data are from Sept and Nov (filled symbols) and Jan, Mar, May & July (empty symbols) routine monitoring periods only.

Albany 26385 is a component of the 'Lake Pleasant View System', which is listed in the 'Directory of Important Wetlands in Australia'.

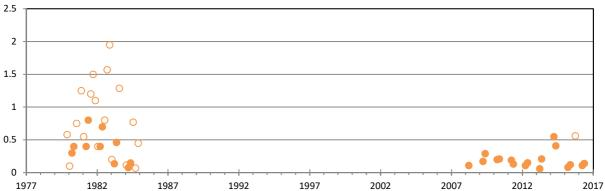
Albany 26385 is in the Albany District of the South Coast DBCA Region.

ALBANY 27157









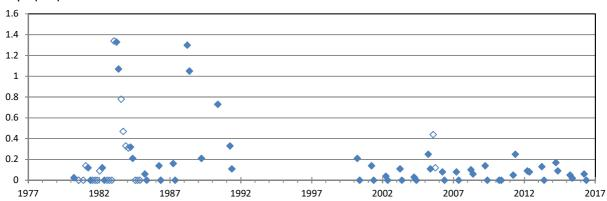
Notes:

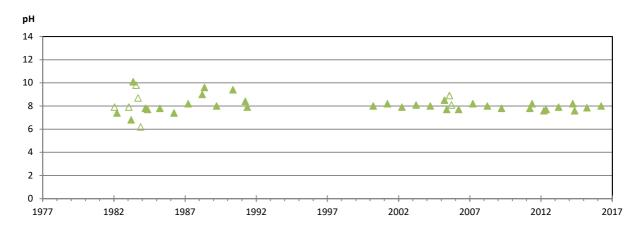
- 1. Year labels are positioned at 1st July each year.
- 2. Data are from Sept and Nov (filled symbols) and Jan, Mar, May & July (empty symbols) routine monitoring periods only.

Albany 27157 is in the Albany District of the South Coast DBCA Region.

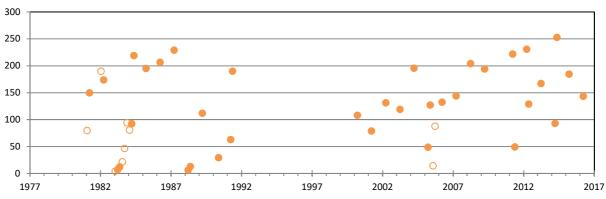
ALTHAM IM

Depth (mLD)





Salinity (ppt)



Notes:

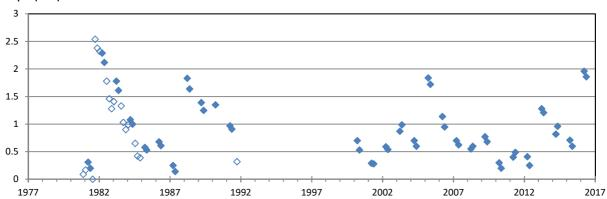
- $1. \ ^{IM} indicates this is one of 25 wetlands Intensively Monitored for additional biological and physico-chemical attributes.$
- 2. Year labels are positioned at 1st July each year.
- $3. \ Data\ are\ from\ Sept\ and\ Nov\ (filled\ symbols)\ and\ Jan,\ Mar,\ May\ \&\ July\ (empty\ symbols)\ routine\ monitoring\ periods\ only.$

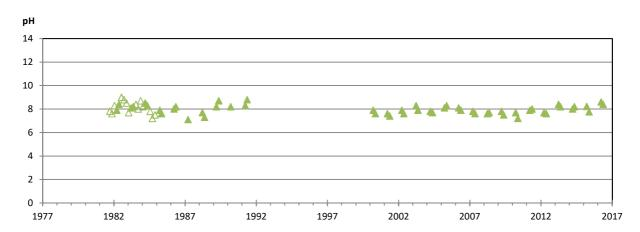
Altham is a component of the 'Lake Grace System', which is listed in the 'Directory of Important Wetlands in Australia'.

Altham is in the Southern Wheatbelt geographical area (headquartered in Narrogin) of the Wheatbelt DBCA Region.

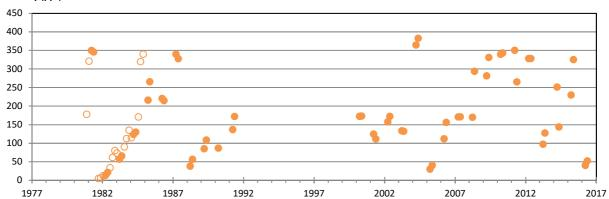
ANDERSON

Depth (mLD)





Salinity (ppt)



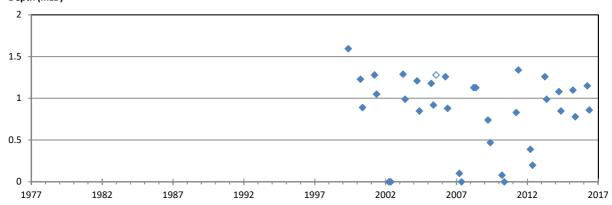
Notes:

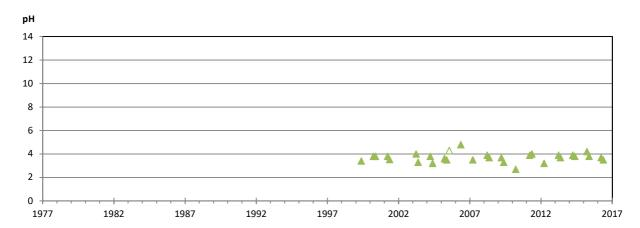
- 1. Year labels are positioned at 1st July each year.
- 2. Data are from Sept and Nov (filled symbols) and Jan, Mar, May & July (empty symbols) routine monitoring periods only.

Anderson is in the Southern Wheatbelt geographical area (headquartered in Narrogin) of the Wheatbelt DBCA Region.

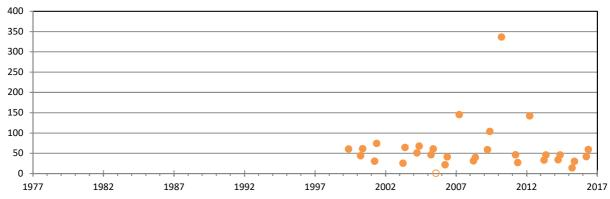
ARDATH IM

Depth (mLD)





Salinity (ppt)

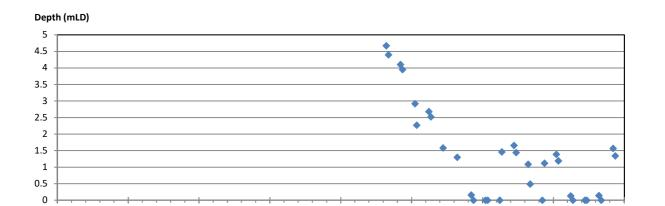


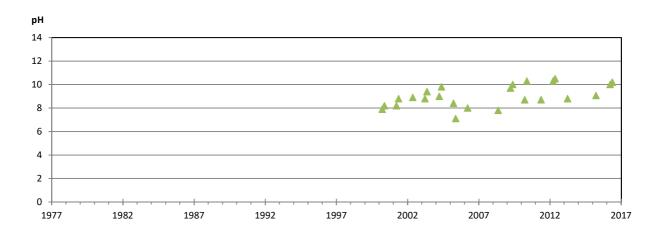
Notes:

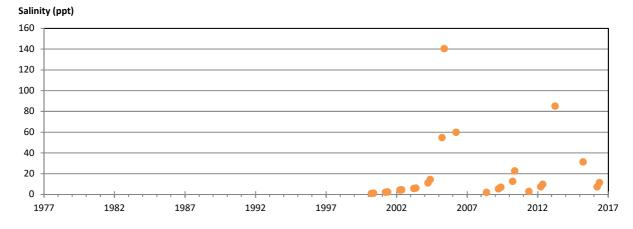
- $1. \ ^{IM} indicates this is one of 25 wetlands Intensively Monitored for additional biological and physico-chemical attributes.$
- 2. Year labels are positioned at 1st July each year.
- 3. Data are from Sept and Nov (filled symbols) and Jan, Mar, May & July (empty symbols) routine monitoring periods only.

Ardath is in the Central District (headquartered in Merredin) of the Wheatbelt DBCA Region.

ATKINS YATE







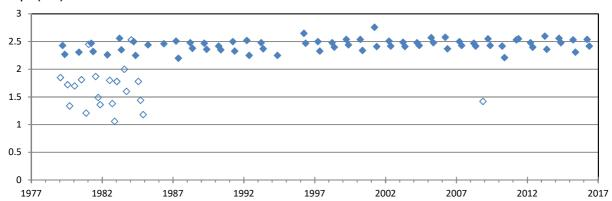
Notes:

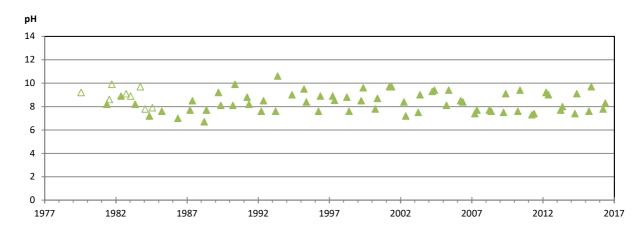
- 1. Year labels are positioned at 1st July each year.
- 2. Data are from September and November routine monitoring periods only.

Atkins Yate is in the Southern Wheatbelt geographical area (headquartered in Narrogin) of the Wheatbelt DBCA Region.

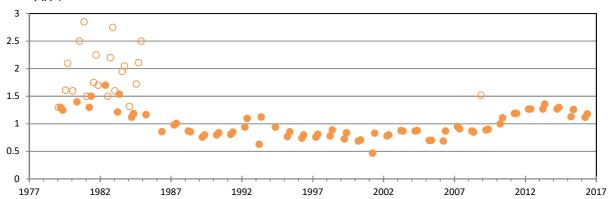
BAMBUN

Depth (mLD)





Salinity (ppt)



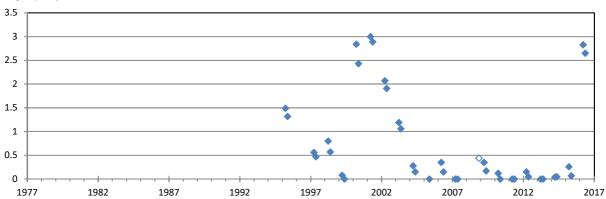
Notes:

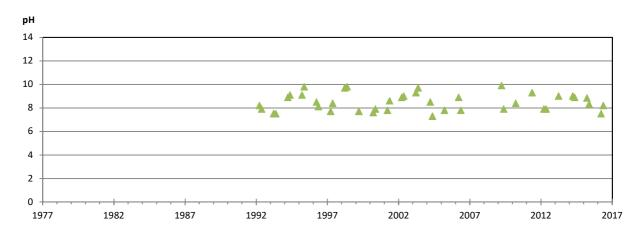
- 1. Year labels are positioned at 1st July each year.
- 2. Data are from Sept and Nov (filled symbols) and Jan, Mar, May & July (empty symbols) routine monitoring periods only.

Bambun is in the Swan Coastal District (headquartered in Wanneroo) of the Swan DBCA Region.

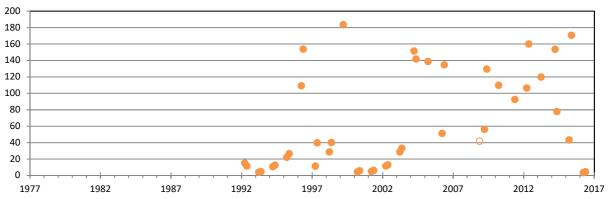
BENNETTS IM

Depth (mLD)





Salinity (ppt)



Notes:

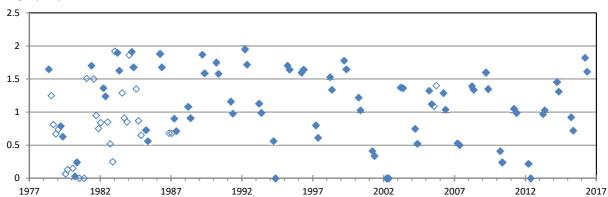
- 1. IM indicates this is one of 25 wetlands Intensively Monitored for additional biological and physico-chemical attributes.
- 2. Year labels are positioned at 1st July each year.
- 3. Data are from Sept and Nov (filled symbols) and Jan, Mar, May & July (empty symbols) routine monitoring periods only.

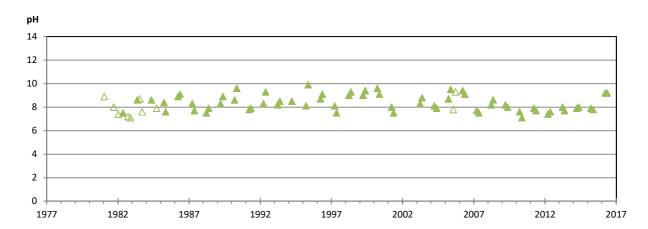
Bennetts Lake has been nominated for listing in the 'Directory of Important Wetlands in Australia' (Elscot et al. 2009).

Bennetts is in the Southern Wheatbelt geographical area (headquartered in Narrogin) of the Wheatbelt DBCA Region.

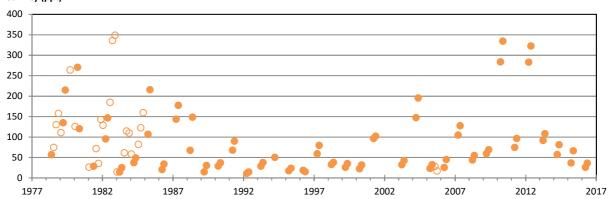
BEVERLEY

Depth (mLD)





Salinity (ppt)



Notes

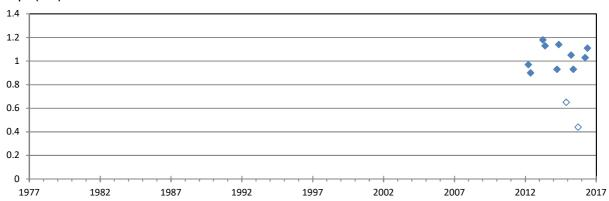
- 1. Year labels are positioned at 1st July each year.
- 2. Data are from Sept and Nov (filled symbols) and Jan, Mar, May & July (empty symbols) routine monitoring periods only.
- 3. Deduct 8.16m from Department of Water gauge readings to convert to SWWMP depths.

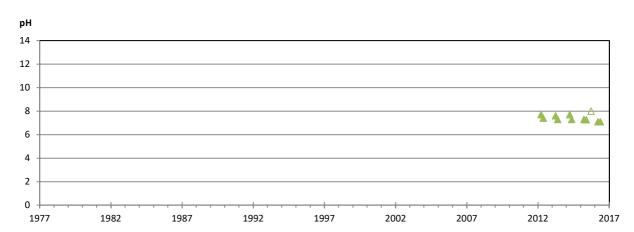
Beverley Lakes is also known as Yenyenning Lakes.

Beverley is in the Central District (headquartered in Merredin) of the Wheatbelt DBCA Region.

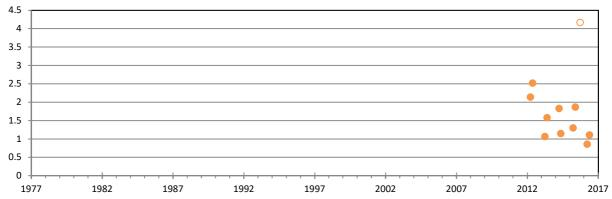
BIG BOOM

Depth (mLD)





Salinity (ppt)

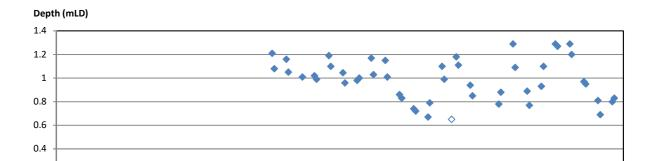


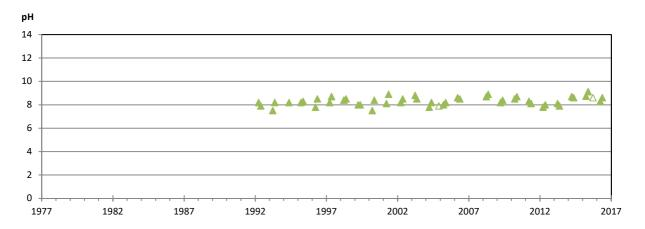
Notes:

- 1. Year labels are positioned at 1st July each year.
- 2. Data are from Sept and Nov (filled symbols) and Jan, Mar, May & July (empty symbols) routine monitoring periods only.

Big Boom is in the Esperance District of the South Coast DBCA Region.

BOAT HARBOUR 1





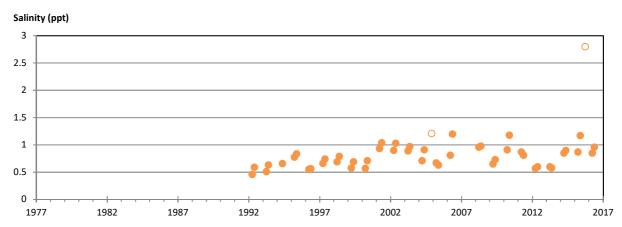
1997

2002

2007

2012

2017



Notes:

0.2

1977

1982

1987

1992

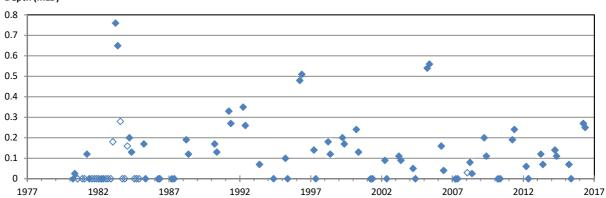
- 1. Year labels are positioned at 1st July each year.
- 2. Data are from Sept and Nov (filled symbols) and Jan, Mar, May & July (empty symbols) routine monitoring periods only.

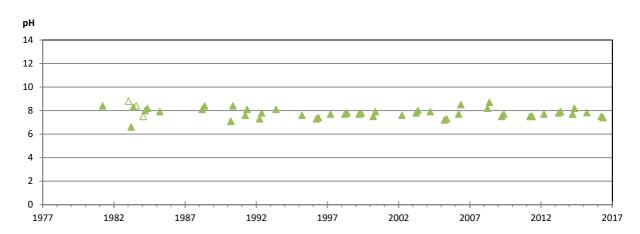
Boat Harbour 1 is a component of the 'Owingup Swamp System', which is listed in the 'Directory of Important Wetlands in Australia'.

Boat Harbour 1 is in the Frankland District (headquartered in Walpole) of the Warren DBCA Region.

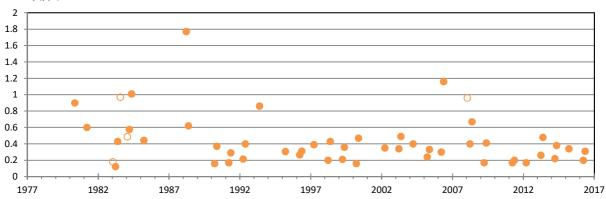
BOYUP BROOK 18239 IM

Depth (mLD)





Salinity (ppt)



Notes:

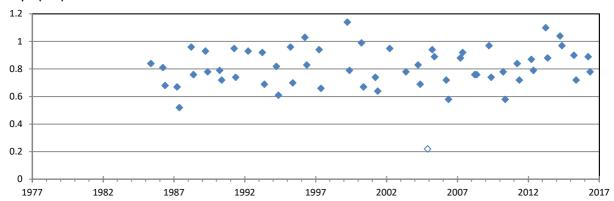
- $1. \ ^{IM} indicates this is one of 25 wetlands Intensively \ Monitored for additional biological \ and \ physico-chemical \ attributes.$
- 2. Year labels are positioned at 1st July each year.
- 3. Data are from Sept and Nov (filled symbols) and Jan, Mar, May & July (empty symbols) routine monitoring periods only.

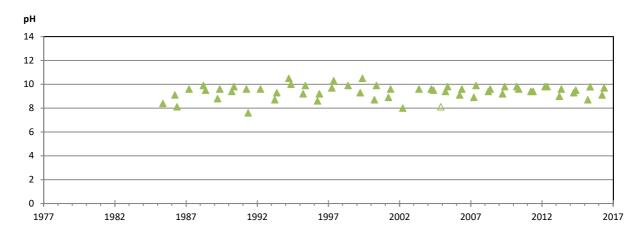
Boyup Brook 18239 is also known as Kulicup Swamp.

Boyup Brook 18239 is in the Blackwood District (headquartered in Busselton) of the South West DBCA Region.

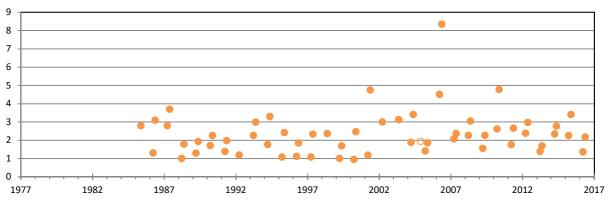
BROADWATER

Depth (mLD)





Salinity (ppt)



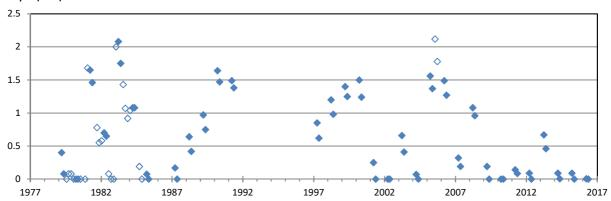
Notes:

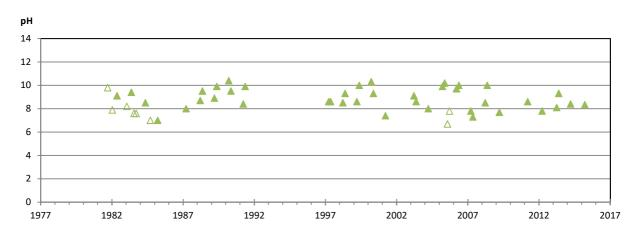
- 1. Year labels are positioned at 1st July each year.
- 2. Data are from Sept and Nov (filled symbols) and Jan, Mar, May & July (empty symbols) routine monitoring periods only.

Broadwater is in the Blackwood District (headquartered in Busselton) of the South West DBCA Region.

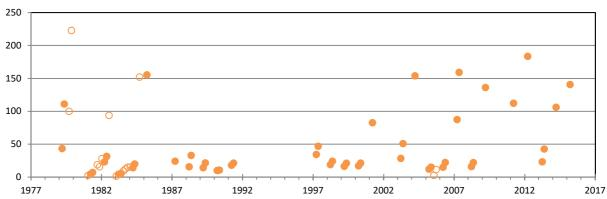
BROWN

Depth (mLD)





Salinity (ppt)



Notes:

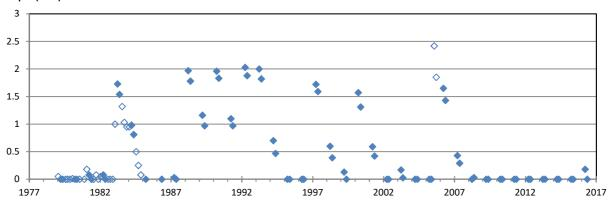
- 1. Year labels are positioned at 1st July each year.
- 2. Data are from Sept and Nov (filled symbols) and Jan, Mar, May & July (empty symbols) routine monitoring periods only.

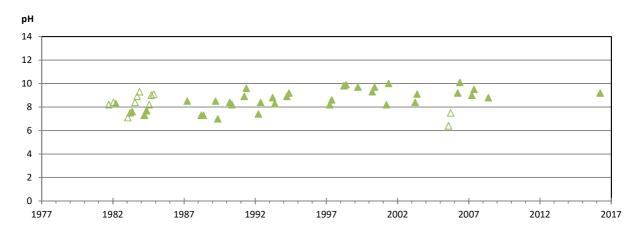
Brown is a component of the 'Yealering Lakes System', which is listed in the 'Directory of Important Wetlands in Australia'.

Brown is in the Southern Wheatbelt geographical area (headquartered in Narrogin) of the Wheatbelt DBCA Region.

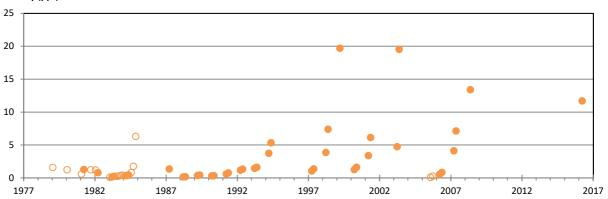
BRYDE IM

Depth (mLD)





Salinity (ppt)



Notes:

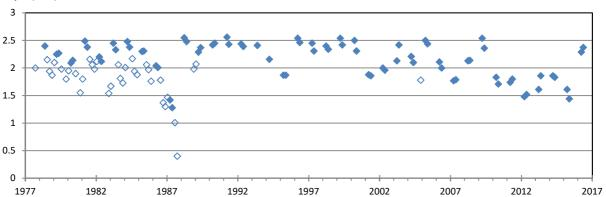
- 1. IM indicates this is one of 25 wetlands Intensively Monitored for additional biological and physico-chemical attributes.
- 2. Year labels are positioned at 1st July each year.
- 3. Data are from Sept and Nov (filled symbols) and Jan, Mar, May & July (empty symbols) routine monitoring periods only.

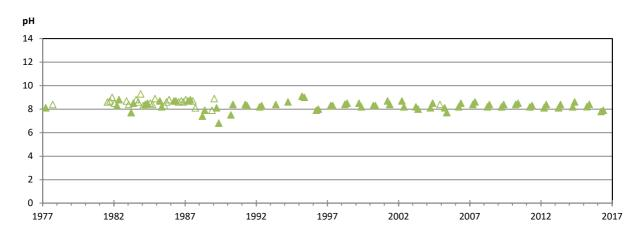
Bryde is part of the 'Lake Bryde – East Lake Bryde System' listed in the 'Directory of Important Wetlands in Australia'.

Bryde is within the Lake Bryde Natural Diversity Recovery Catchment and is in the Southern Wheatbelt geographical area (headquartered in Narrogin) of the Wheatbelt DBCA Region.

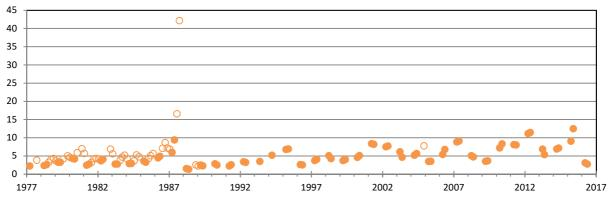
BYENUP (with Salinity axis 0-45 ppt)

Depth (mLD)





Salinity (ppt)



Notes:

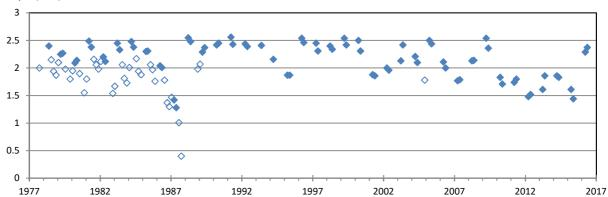
- 1. Year labels are positioned at 1st July each year.
- 2. Data are from Sept and Nov (filled symbols) and Jan, Mar, May & July (empty symbols) routine monitoring periods only.


Byenup is a component of the 'Muir-Byenup System', which is listed as a Wetland of International Importance under the 'Ramsar' Convention on Wetlands, and is also part of the 'Byenup Lagoon System' listed in the 'Directory of Important Wetlands in Australia'.

Byenup is within the former Muir-Unicup Natural Diversity Recovery Catchment and is in the Donnelly District (headquartered in Pemberton) of the Warren DBCA Region.

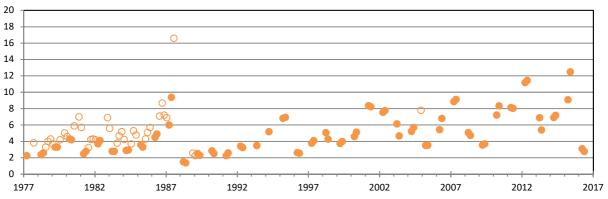
BYENUP (with Salinity axis 0-20 ppt)

Depth (mLD)





Salinity (ppt)



Notes:

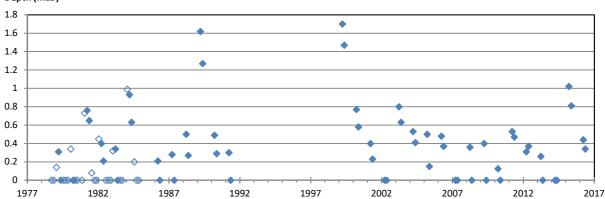
- 1. Year labels are positioned at 1st July each year.
- 2. Data are from Sept and Nov (filled symbols) and Jan, Mar, May & July (empty symbols) routine monitoring periods only.

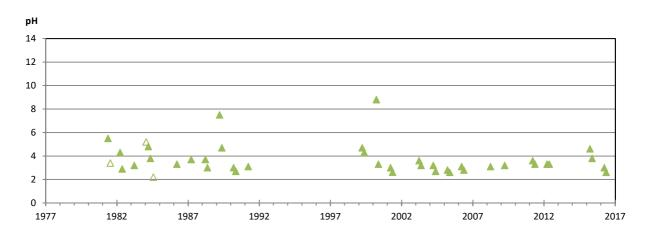
Byenup is a component of the 'Muir-Byenup System', which is listed as a Wetland of International Importance under the 'Ramsar' Convention on Wetlands, and is also part of the 'Byenup Lagoon System' listed in the 'Directory of Important Wetlands in Australia'.

Byenup is within the former Muir-Unicup Natural Diversity Recovery Catchment and is in the Donnelly District (headquartered in Pemberton) of the Warren DBCA Region.

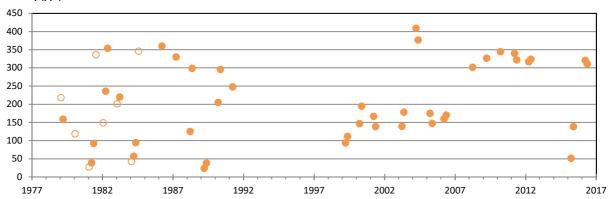
CAMPION IM

Depth (mLD)





Salinity (ppt)



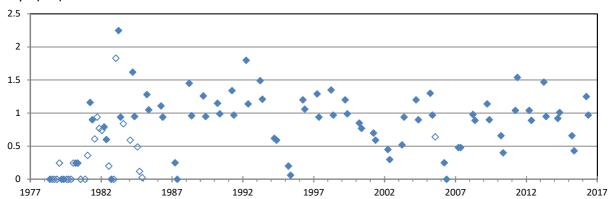
Notes:

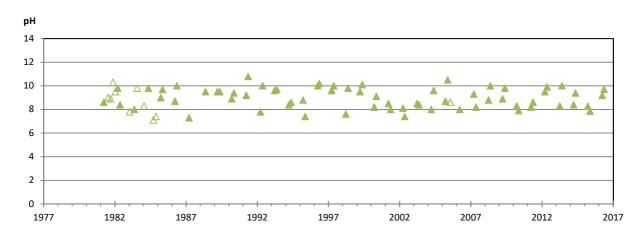
- $1. \ ^{IM} indicates this is one of 25 wetlands Intensively Monitored for additional biological and physico-chemical attributes.$
- 2. Year labels are positioned at 1st July each year.
- 3. Data are from Sept and Nov (filled symbols) and Jan, Mar, May & July (empty symbols) routine monitoring periods only.

Campion is in the Central District (headquartered in Merredin) of the Wheatbelt DBCA Region.

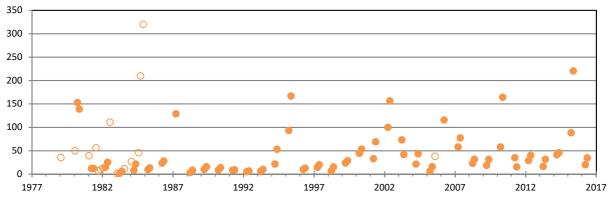
CASUARINA

Depth (mLD)





Salinity (ppt)



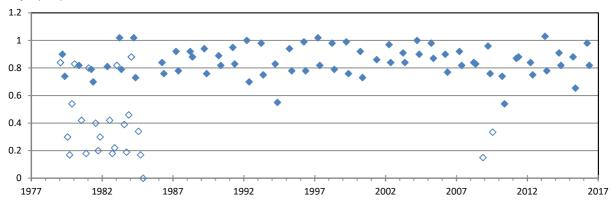
Notes:

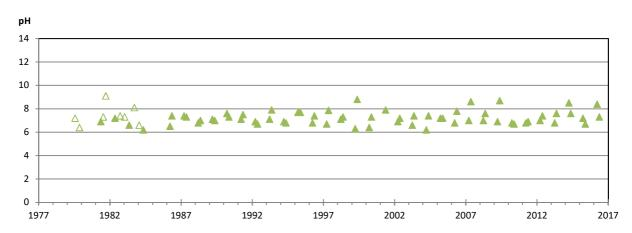
- 1. Year labels are positioned at 1st July each year.
- 2. Data are from Sept and Nov (filled symbols) and Jan, Mar, May & July (empty symbols) routine monitoring periods only.

 $Casuarina\ is\ in\ the\ Southern\ Wheatbelt\ geographical\ area\ (head quartered\ in\ Narrogin)\ of\ the\ Wheatbelt\ DBCA\ Region.$

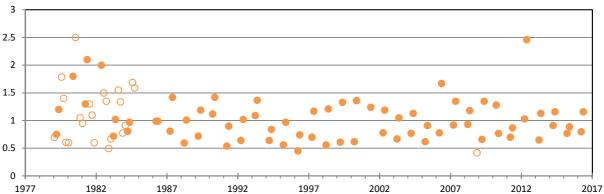
CHANDALA

Depth (mLD)





Salinity (ppt)



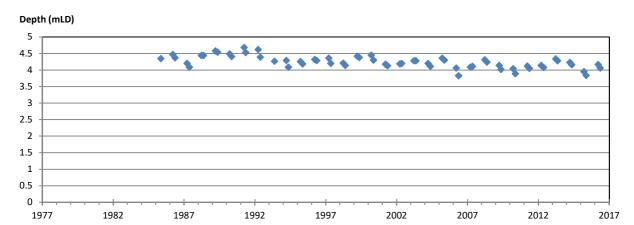
Notes:

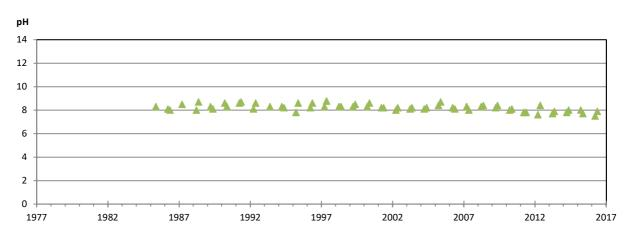
- 1. Year labels are positioned at 1st July each year.
- 2. Data are from Sept and Nov (filled symbols) and Jan, Mar, May & July (empty symbols) routine monitoring periods only.

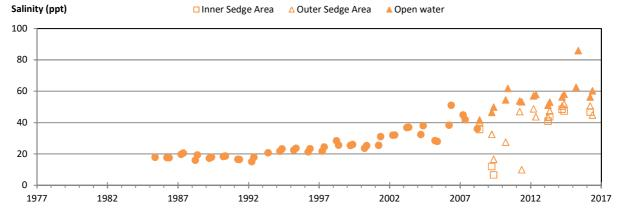
Chandala Swamp is listed in the 'Directory of Important Wetlands in Australia'.

Chandala is in the Perth Hills District (headquartered in Mundaring) of the Swan DBCA Region.

CLIFTON (with Depth axis 0-5m)







Notes:

- 1. Year labels are positioned at 1st July each year.
- 2. Data are from September and November routine monitoring periods only.

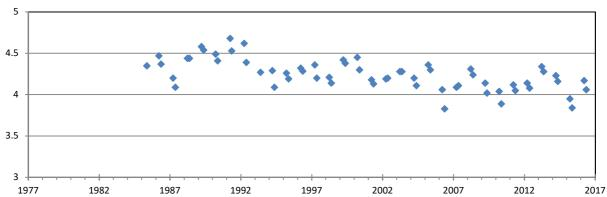
Clifton is a component of the 'Peel-Yalgorup System', which is listed as a Wetland of International Importance under the 'Ramsar' Convention on Wetlands.

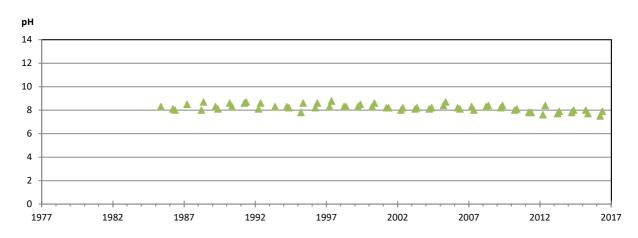
Clifton is also a component of the 'Yalgorup Lakes System', which is listed in the 'Directory of Important Wetlands in Australia'.

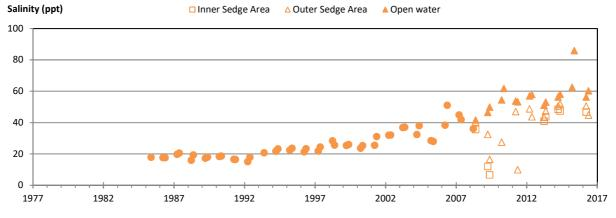
Clifton is in the Swan Coastal District (headquartered in Wanneroo) of the Swan DBCA Region.

CLIFTON (with Depth axis 3-5m)









Notes:


- 1. Year labels are positioned at 1st July each year.
- 2. Data are from September and November routine monitoring periods only.

Clifton is a component of the 'Peel-Yalgorup System', which is listed as a Wetland of International Importance under the 'Ramsar' Convention on Wetlands.

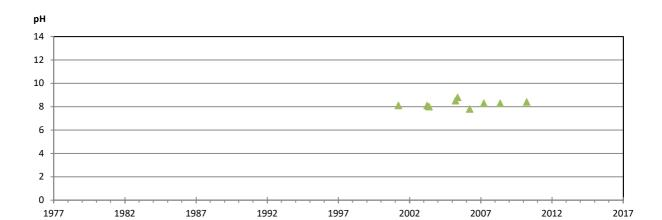
Clifton is also a component of the 'Yalgorup Lakes System', which is listed in the 'Directory of Important Wetlands in Australia'

Clifton is in the Swan Coastal District (headquartered in Wanneroo) of the Swan DBCA Region.

COLLETS ROAD



1992



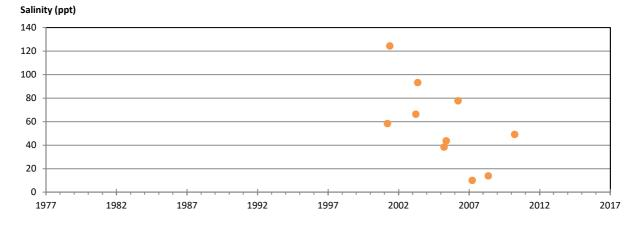
1997

2002

2007

2012

2017



Notes:

0.1

0.05

0 ↓ 1977

1982

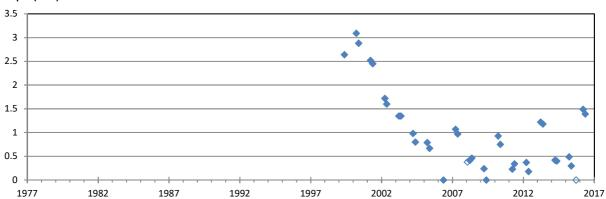
1987

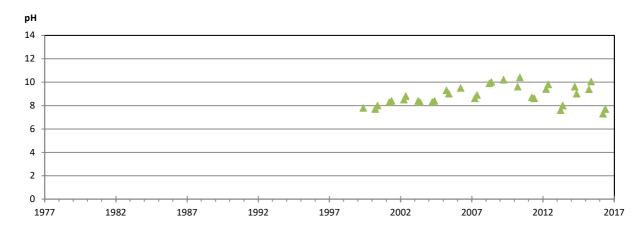
- 1. Year labels are positioned at 1st July each year.
- 2. Data are from September and November routine monitoring periods only.

Colletts Road Swamp is in the Albany District of the South Coast DBCA Region

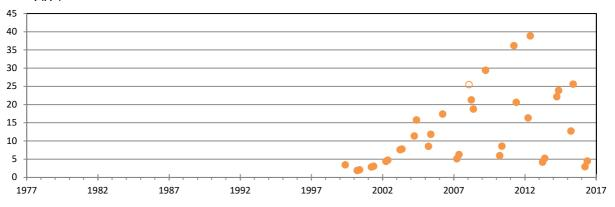
COOMALBIDGUP IM

Depth (mLD)





Salinity (ppt)



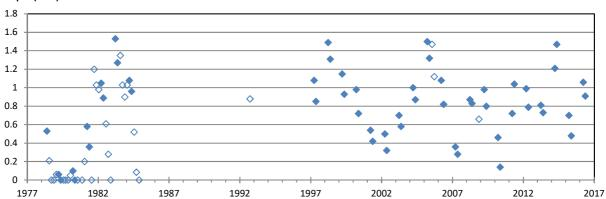
Notes:

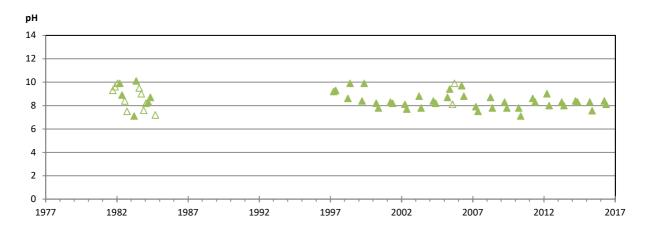
- $1. \ ^{IM} indicates this is one of 25 wetlands Intensively Monitored for additional biological and physico-chemical attributes.$
- 2. Year labels are positioned at 1st July each year.
- 3. Data are from Sept and Nov (filled symbols) and Jan, Mar, May & July (empty symbols) routine monitoring periods only.

Coomalbidgup is in the Esperance District of the South Coast DBCA Region.

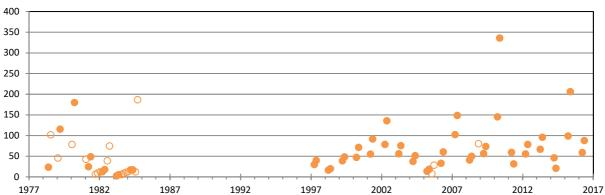
COOMELBERRUP IM

Depth (mLD)





Salinity (ppt)



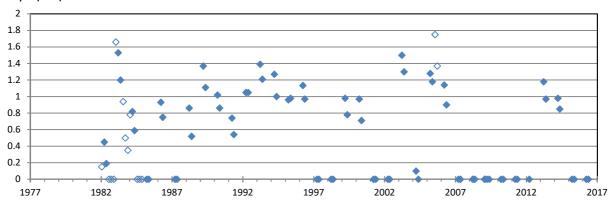
Notes:

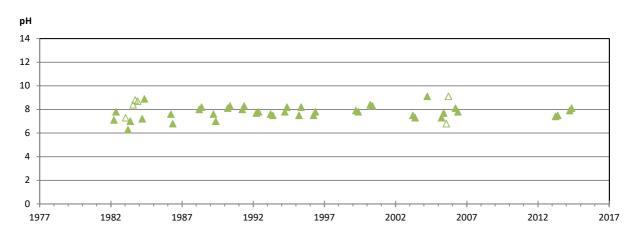
- 1. IM indicates this is one of 25 wetlands Intensively Monitored for additional biological and physico-chemical attributes.
- 2. Year labels are positioned at 1^{st} July each year.
- 3. Data are from Sept and Nov (filled symbols) and Jan, Mar, May & July (empty symbols) routine monitoring periods only.

Coomelberrup is in the Southern Wheatbelt geographical area (headquartered in Narrogin) of the Wheatbelt DBCA Region.

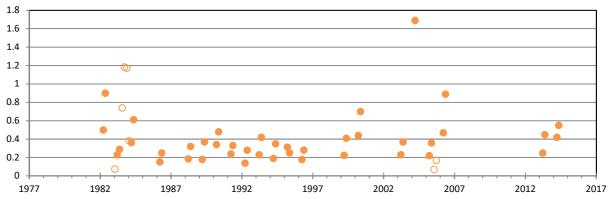
CORRIGIN 12900 IM

Depth (mLD)





Salinity (ppt)



Notes:

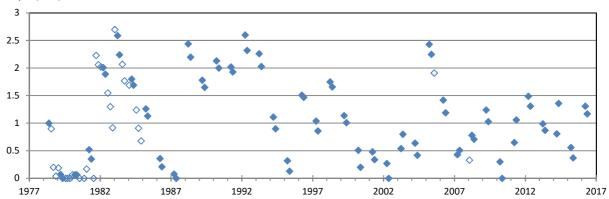
- $1. \ ^{\mathrm{IM}}$ indicates this is one of 25 wetlands Intensively Monitored for additional biological and physico-chemical attributes.
- 2. Year labels are positioned at 1st July each year.
- 3. Data are from Sept and Nov (filled symbols) and Jan, Mar, May & July (empty symbols) routine monitoring periods only.

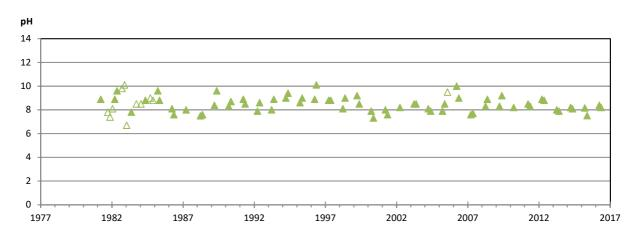
Corrigin 12900 (also known as Paperbark Swamp) has been nominated for listing in the 'Directory of Important Wetlands in Australia' (Elscot *et al.* 2009).

Corrigin 12900 is in the Southern Wheatbelt geographical area (headquartered in Narrogin) of the Wheatbelt DBCA Region.

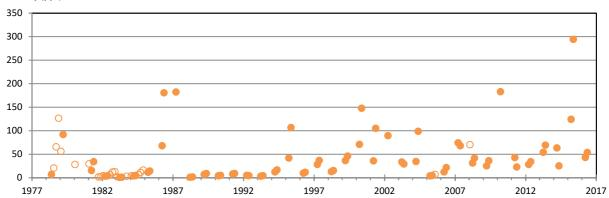
COYRECUP IM

Depth (mLD)





Salinity (ppt)



Notes:

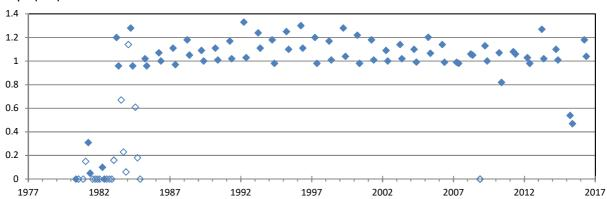
- $1. \ ^{IM} indicates \ this \ is \ one \ of \ 25 \ wetlands \ Intensively \ Monitored \ for \ additional \ biological \ and \ physico-chemical \ attributes.$
- 2. Year labels are positioned at 1st July each year.
- 3. Data are from Sept and Nov (filled symbols) and Jan, Mar, May & July (empty symbols) routine monitoring periods only.

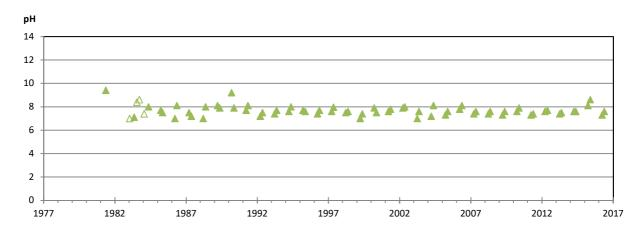
Coyrecup Lake is listed in the 'Directory of Important Wetlands in Australia'.

Coyrecup is in the Southern Wheatbelt geographical area (headquartered in Narrogin) of the Wheatbelt DBCA Region.

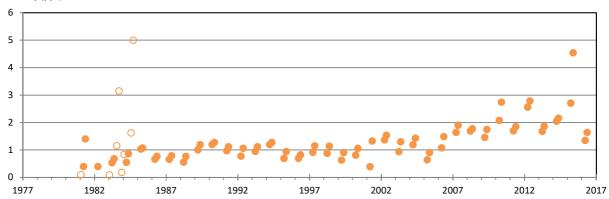
CRACKERS

Depth (mLD)





Salinity (ppt)



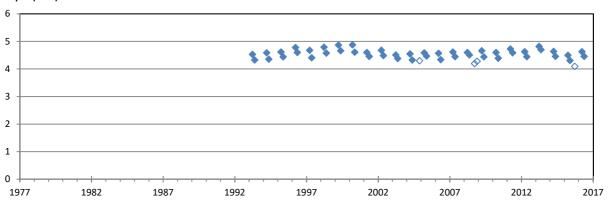
Notes:

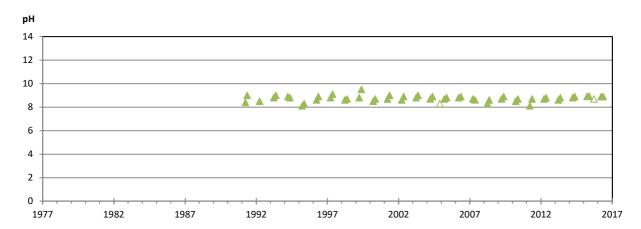
- 1. Year labels are positioned at 1st July each year.
- 2. Data are from Sept and Nov (filled symbols) and Jan, Mar, May & July (empty symbols) routine monitoring periods only.

Crackers is in the Moora District (headquartered in Jurien Bay) of the Midwest DBCA Region.

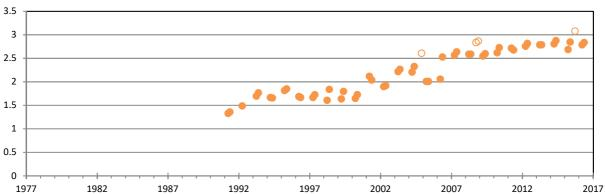
DAVIES (with Depth axis 0-6m)

Depth (mLD)





Salinity (ppt)



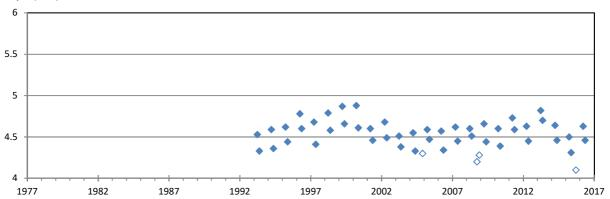
Notes:

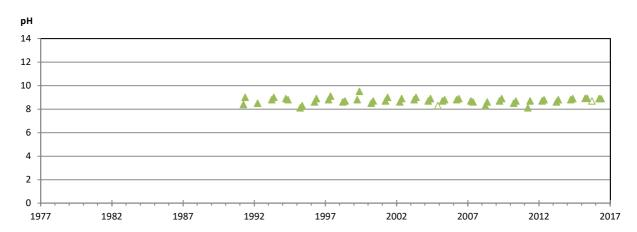
- 1. Year labels are positioned at 1st July each year.
- 2. Data are from Sept and Nov (filled symbols) and Jan, Mar, May & July (empty symbols) routine monitoring periods only.

Davies is in the Blackwood District (headquartered in Busselton) of the South West DBCA Region.

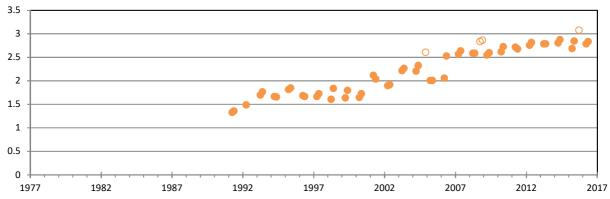
DAVIES (with Depth axis 4-6m)

Depth (mLD)





Salinity (ppt)



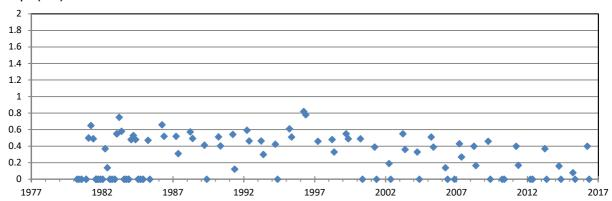
Notes:

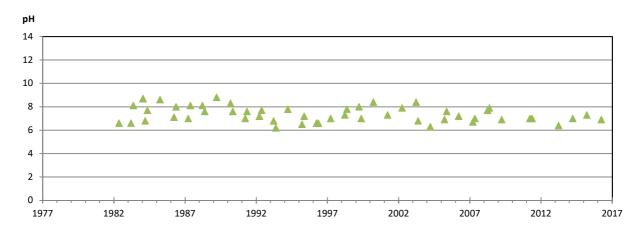
- 1. Year labels are positioned at 1st July each year.
- 2. Data are from Sept and Nov (filled symbols) and Jan, Mar, May & July (empty symbols) routine monitoring periods only.

Davies is in the Blackwood District (headquartered in Busselton) of the South West DBCA Region.

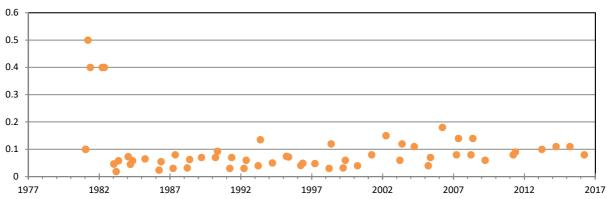
DOBADERRY

Depth (mLD)





Salinity (ppt)



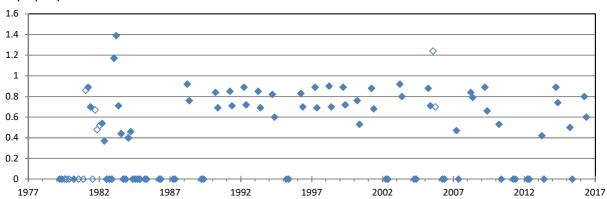
Notes:

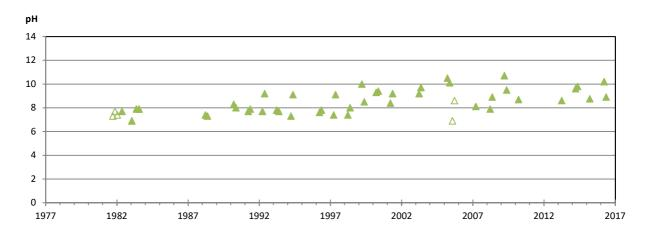
- 1. Year labels are positioned at 1st July each year.
- 2. Data are from Sept and Nov (filled symbols) and Jan, Mar, May & July (empty symbols) routine monitoring periods only.

Dobaderry is in the Perth Hills District (headquartered in Mundaring) of the Swan DBCA Region.

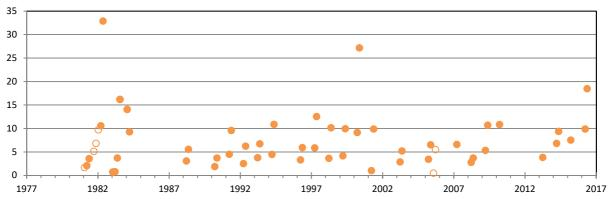
DULBINNING

Depth (mLD)





Salinity (ppt)



Notes:

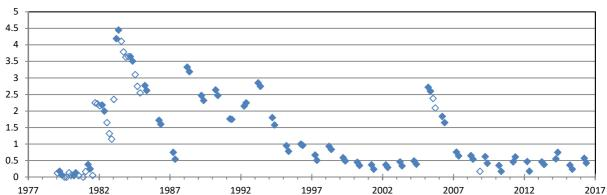
- 1. Year labels are positioned at 1st July each year.
- 2. Data are from Sept and Nov (filled symbols) and Jan, Mar, May & July (empty symbols) routine monitoring periods only.

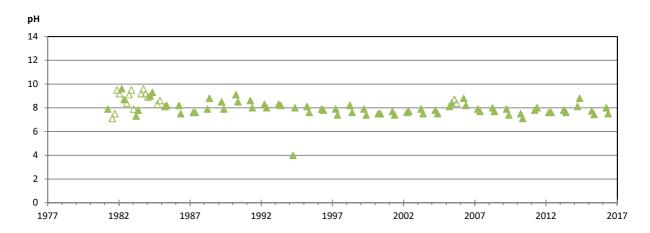
Dulbinning is within the Toolibin Lake Natural Diversity Recovery Catchment.

Dulbinning is in the Southern Wheatbelt geographical area (headquartered in Narrogin) of the Wheatbelt DBCA Region.

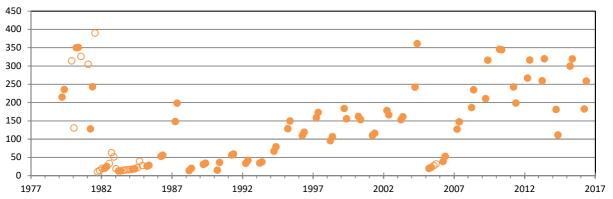
DUMBLEYUNG IM

Depth (mLD)





Salinity (ppt)



Notes:

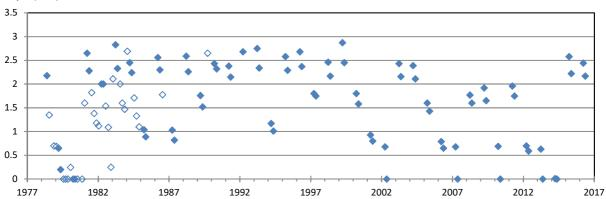
- $1. \ ^{IM} indicates this is one of 25 wetlands Intensively Monitored for additional biological and physico-chemical attributes.$
- 2. Year labels are positioned at 1st July each year.
- 3. Data are from Sept and Nov (filled symbols) and Jan, Mar, May & July (empty symbols) routine monitoring periods only.

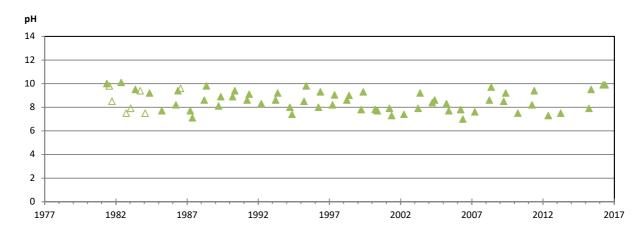
Dumbleyung Lake is listed in the 'Directory of Important Wetlands in Australia'.

Dumbleyung is in the Southern Wheatbelt geographical area (headquartered in Narrogin) of the Wheatbelt DBCA Region.

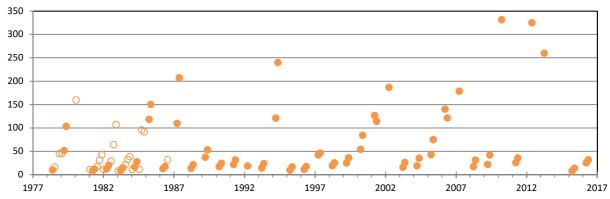
EGANU IM

Depth (mLD)





Salinity (ppt)

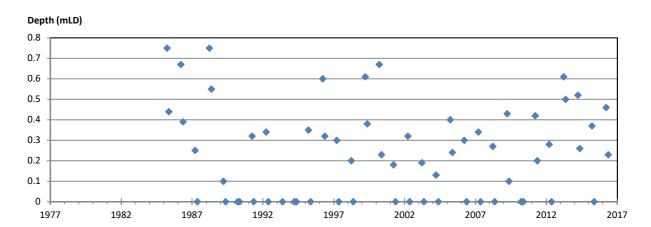


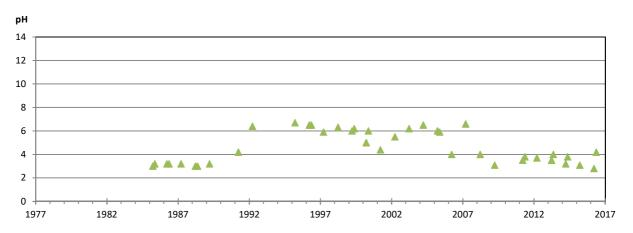
Notes:

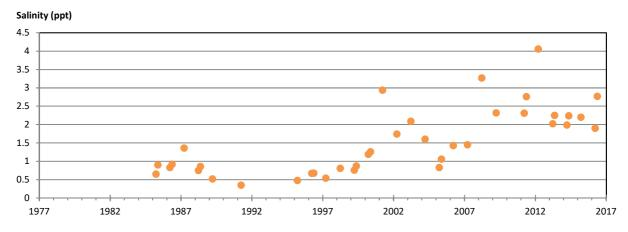
- $1. \ ^{IM} indicates this is one of 25 wetlands Intensively \ Monitored for additional biological \ and \ physico-chemical \ attributes.$
- 2. Year labels are positioned at 1^{st} July each year.
- 3. Data are from Sept and Nov (filled symbols) and Jan, Mar, May & July (empty symbols) routine monitoring periods only.

Eganu is in the Moora District (headquartered in Jurien Bay) of the Midwest DBCA Region.

EGRET







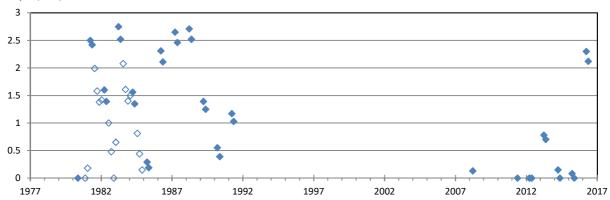
Notes:

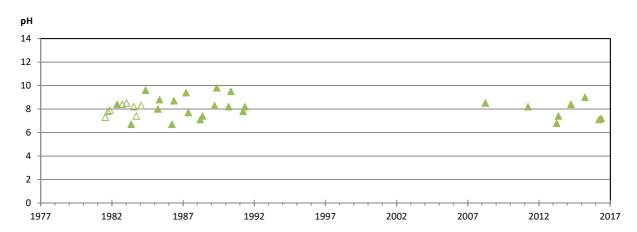
- 1. Year labels are positioned at 1st July each year.
- 2. Data are from September and November routine monitoring periods only.

Egret is in the Wellington District (headquartered in Collie) of the South West DBCA Region.

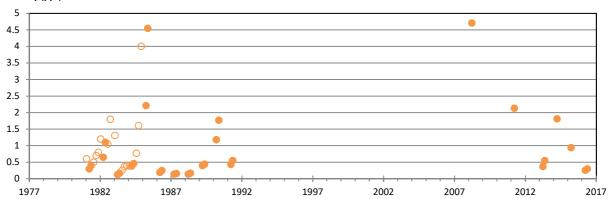
ENEMINGA







Salinity (ppt)

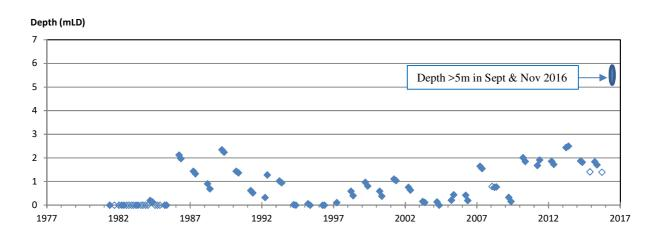


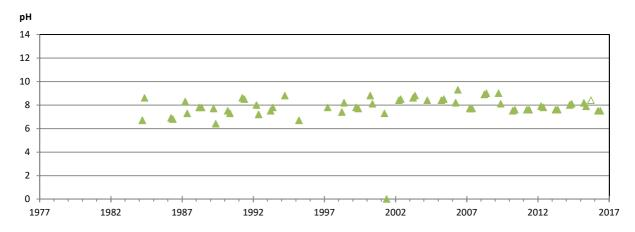
Notes:

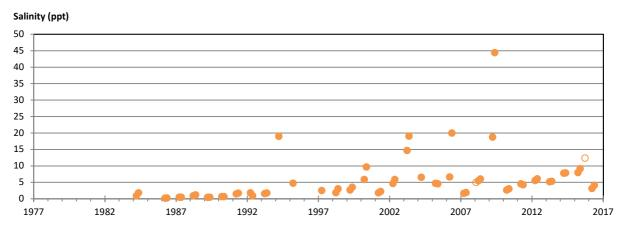
- 1. Year labels are positioned at 1st July each year.
- 2. Data are from Sept and Nov (filled symbols) and Jan, Mar, May & July (empty symbols) routine monitoring periods only.

Eneminga is in the Moora District (headquartered in Jurien Bay) of the Midwest DBCA Region.

ESPERANCE 26410







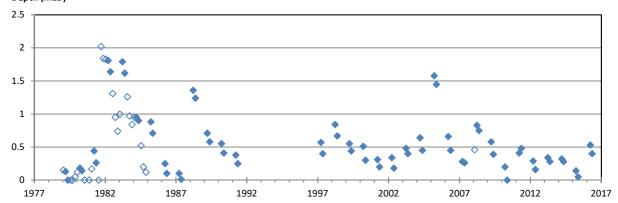
Notes:

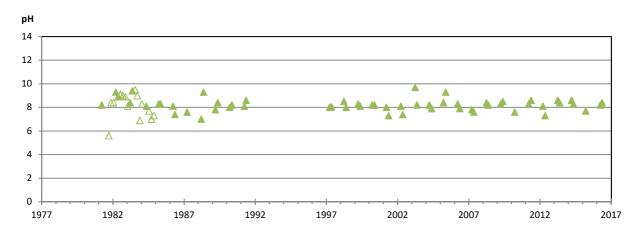
- 1. Year labels are positioned at 1st July each year.
- 2. Data are from Sept and Nov (filled symbols) and Jan, Mar, May & July (empty symbols) routine monitoring periods only.

Esperance 26410 is in the Esperance District of the South Coast DBCA Region.

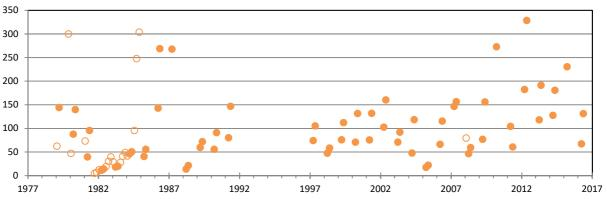
FLAGSTAFF

Depth (mLD)





Salinity (ppt)



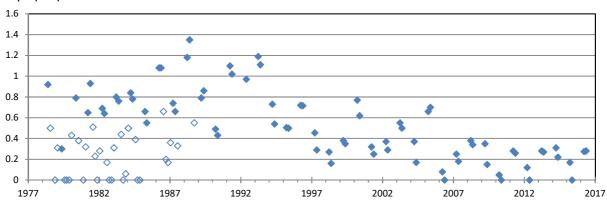
Notes:

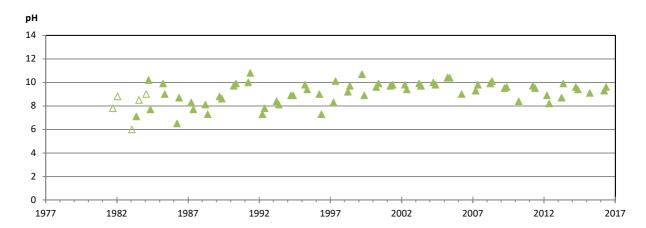
- 1. Year labels are positioned at 1st July each year.
- 2. Data are from Sept and Nov (filled symbols) and Jan, Mar, May & July (empty symbols) routine monitoring periods only.

Flagstaff is in the Southern Wheatbelt geographical area (headquartered in Narrogin) of the Wheatbelt DBCA Region.

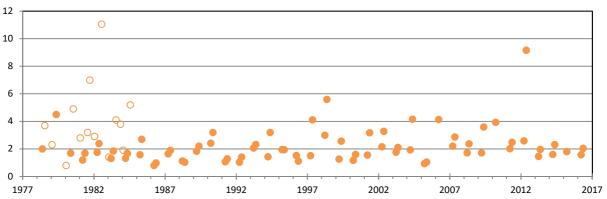
FORRESTDALE

Depth (mLD)





Salinity (ppt)



Notes:

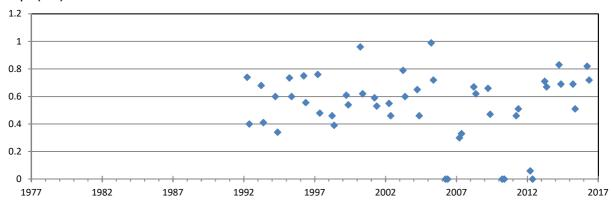
- 1. Year labels are positioned at 1st July each year.
- 2. Data are from Sept and Nov (filled symbols) and Jan, Mar, May & July (empty symbols) routine monitoring periods only.
- 3. Deduct 21.63m from Department of Water gauge readings to convert to SWWMP depths.

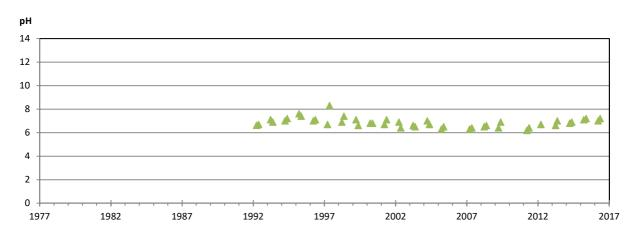
Forrestdale Lake is a component of the 'Forrestdale and Thomsons Lakes' system, which is listed as a Wetland of International Importance under the 'Ramsar' Convention on Wetlands, and is also listed in the 'Directory of Important Wetlands in Australia'.

Forrestdale is in the Swan Coastal District (headquartered in Wanneroo) of the Swan DBCA Region.

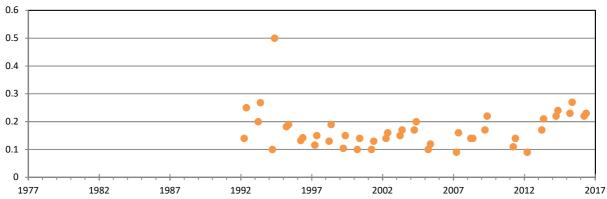
GIBBS

Depth (mLD)





Salinity (ppt)



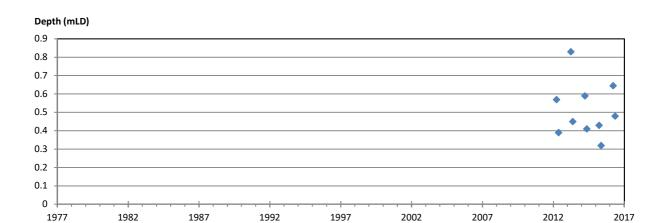
Notes:

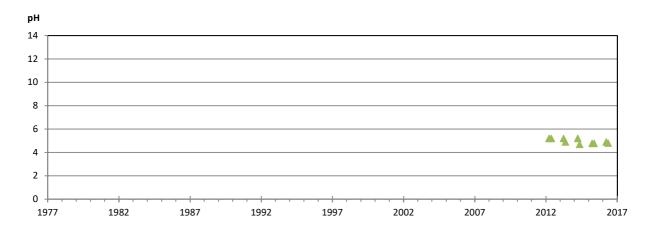
- 1. Year labels are positioned at 1st July each year.
- 2. Data are from September and November routine monitoring periods only.
- 3. Deduct 23.84m from Department of Water gauge readings to convert to SWWMP depths.

Gibbs is a component of the 'Gibbs Road Swamp System', which is listed in the 'Directory of Important Wetlands in Australia'.

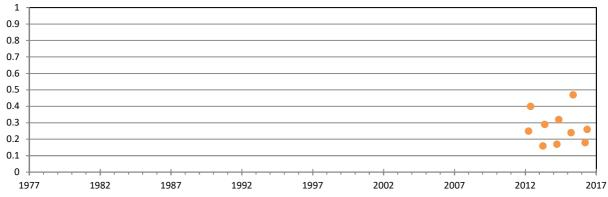
Gibbs is in the Swan Coastal District (headquartered in Wanneroo) of the Swan DBCA Region.

GINGILUP









Notes:

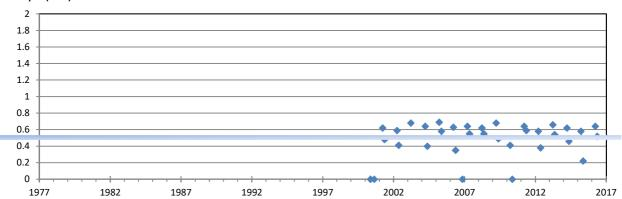
- 1. Year labels are positioned at 1st July each year.
- 2. Data are from September and November routine monitoring periods only.

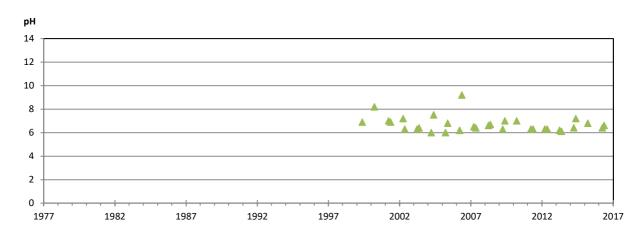
Gingilup is a component of the 'Gingilup-Jasper Wetland System', which is listed in the 'Directory of Important Wetlands in Australia'.

Gingilup is in the Blackwood District (headquartered in Busselton) of the South West DBCA Region.

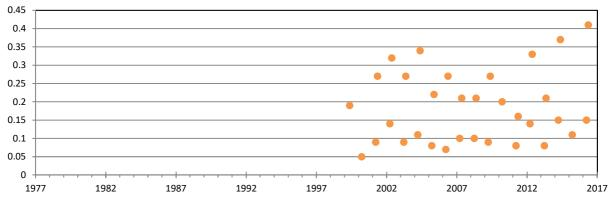
GOONAPING IM

Depth (mLD)





Salinity (ppt)



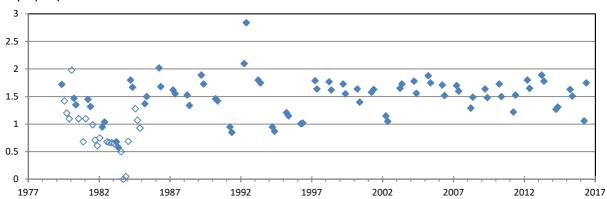
Notes:

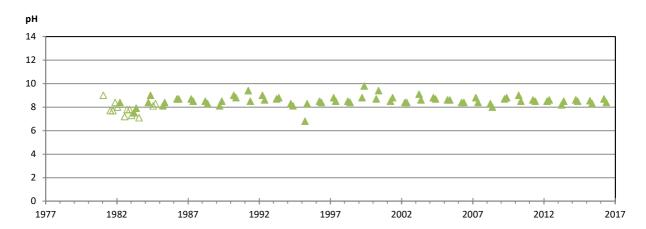
- $1.\,^{\mathrm{IM}}$ indicates this is one of 25 wetlands Intensively Monitored for additional biological and physico-chemical attributes.
- 2. Year labels are positioned at 1st July each year.
- 3. Data are from September and November routine monitoring periods only.
- 4. The Goonaping depth gauge is located in a small, and occasionally pig-populated, \approx 0.50 m deep depression near the centre of the wetland. Inundation of Goonaping's extensive bed does not commence until a gauge reading of \geq \approx 0.50m is achieved (level determined by observation and measurement by JL on 09Nov2013).

Goonaping is in the Perth Hills District (headquartered in Mundaring) of the Swan DBCA Region.

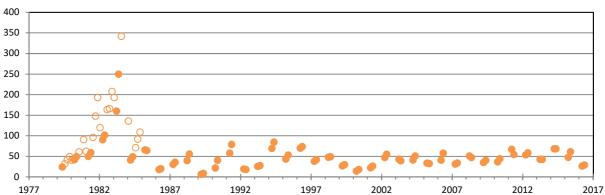
GORE

Depth (mLD)





Salinity (ppt)



Notes:

- 1. Year labels are positioned at 1st July each year.
- 2. Data are from Sept and Nov (filled symbols) and Jan, Mar, May & July (empty symbols) routine monitoring periods only.

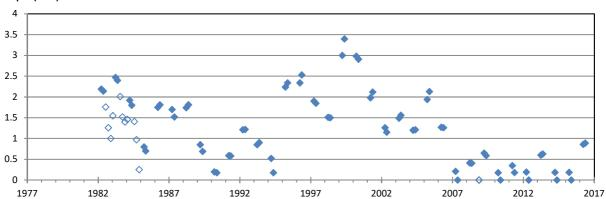
Lake Gore is listed as a Wetland of International Importance under the 'Ramsar' Convention on Wetlands.

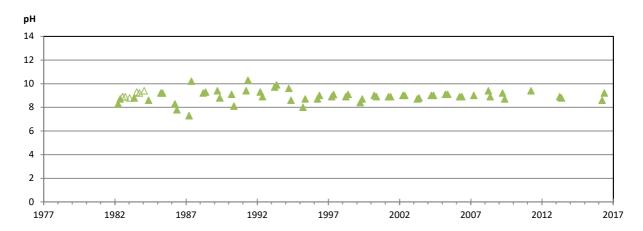
Lake Gore is also a component of the 'Lake Gore System', which is listed in the 'Directory of Important Wetlands in Australia'.

Gore is in the Esperance District of the South Coast DBCA Region.

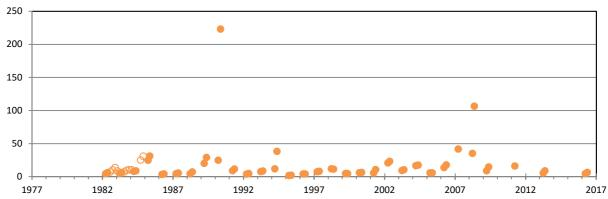
GURAGA (with Salinity axis 0-250 ppt)







Salinity (ppt)



Notes:

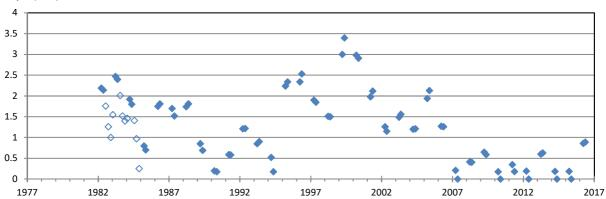
- 1. Year labels are positioned at 1st July each year.
- 2. Data are from Sept and Nov (filled symbols) and Jan, Mar, May & July (empty symbols) routine monitoring periods only.

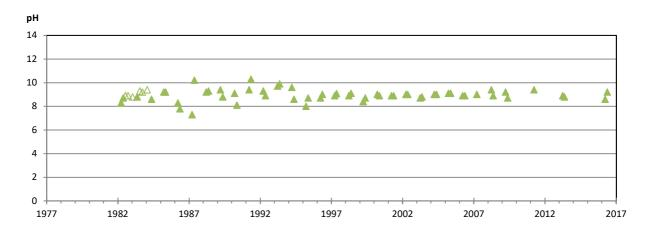
Guraga Lake is listed in the 'Directory of Important Wetlands in Australia'.

Guraga is in the Moora District (headquartered in Jurien Bay) of the Midwest DBCA Region.

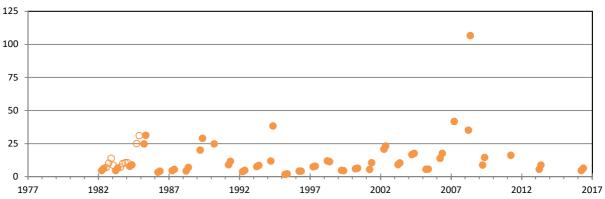
GURAGA (with Salinity axis 0-125 ppt)

Depth (mLD)





Salinity (ppt)



Notes:

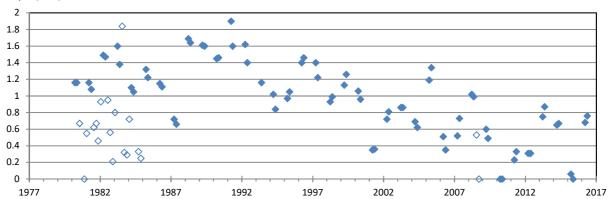
- 1. Year labels are positioned at 1st July each year.
- 2. Data are from Sept and Nov (filled symbols) and Jan, Mar, May & July (empty symbols) routine monitoring periods only.

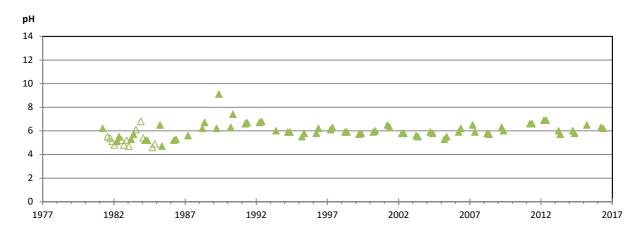
Guraga Lake is listed in the 'Directory of Important Wetlands in Australia'.

Guraga is in the Moora District (headquartered in Jurien Bay) of the Midwest DBCA Region.

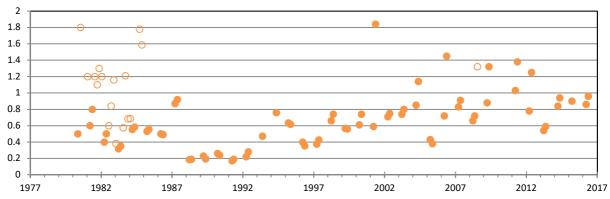
HARVEY 12632

Depth (mLD)





Salinity (ppt)



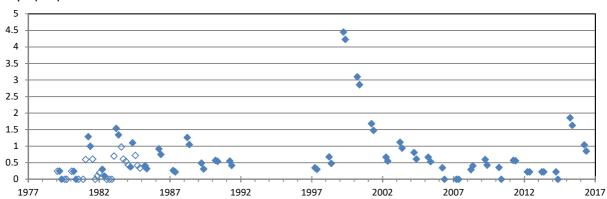
Notes:

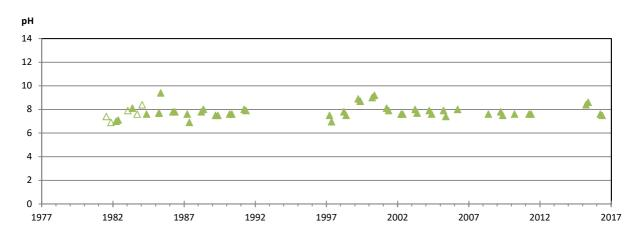
- 1. Year labels are positioned at 1st July each year.
- 2. Data are from Sept and Nov (filled symbols) and Jan, Mar, May & July (empty symbols) routine monitoring periods only.

Harvey 12632 is in the Wellington District (headquartered in Collie) of the South West DBCA Region.

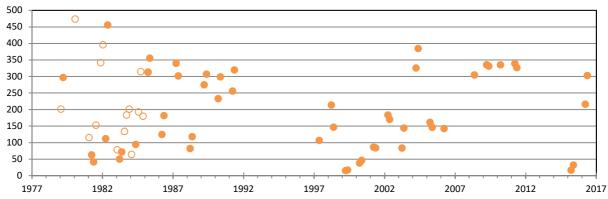
HINDS

Depth (mLD)





Salinity (ppt)

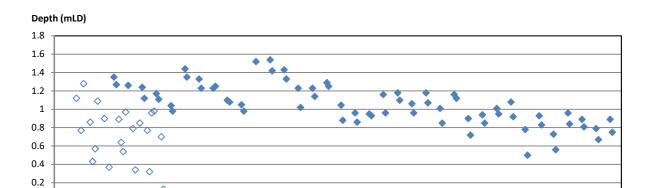


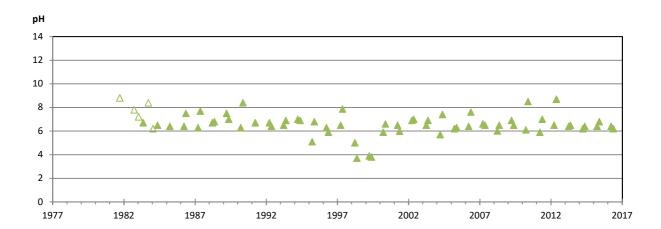
Notes:

- 1. Year labels are positioned at 1st July each year.
- 2. Data are from Sept and Nov (filled symbols) and Jan, Mar, May & July (empty symbols) routine monitoring periods only.

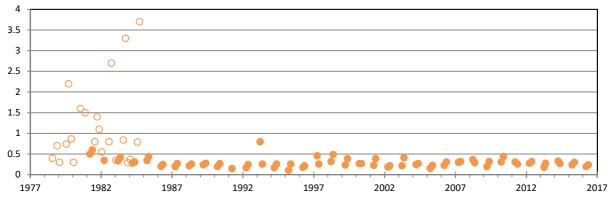
Hinds is in the Central District (headquartered in Merredin) of the Wheatbelt DBCA Region.

JANDABUP (with salinity axis 0-4 ppt)









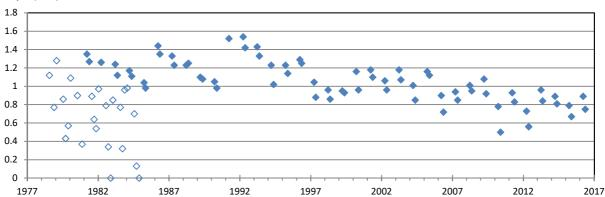
Notes:

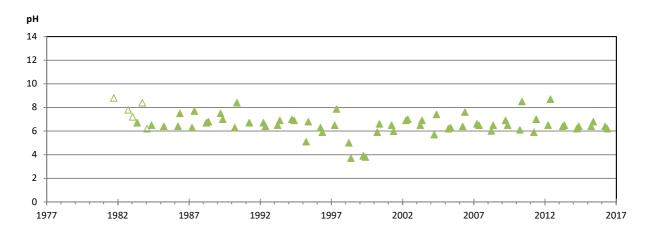
- 1. Year labels are positioned at 1st July each year.
- 2. Data are from Sept and Nov (filled symbols) and Jan, Mar, May & July (empty symbols) routine monitoring periods only.
- 3. Deduct 43.76m from Department of Water gauge readings to convert to SWWMP depths.

Jandabup is in the Swan Coastal District (headquartered in Wanneroo) of the Swan DBCA Region.

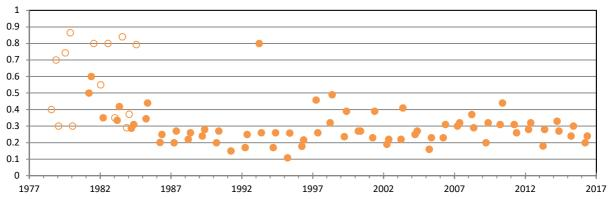
JANDABUP (with salinity axis 0-1 ppt)

Depth (mLD)





Salinity (ppt)

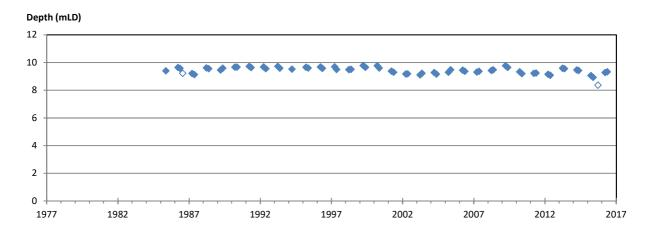


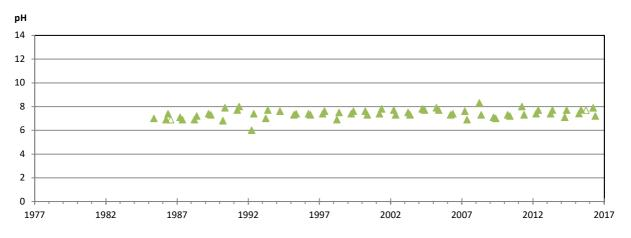
Notes:

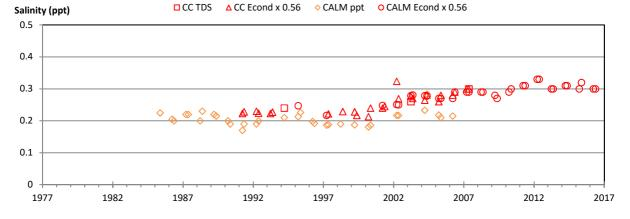
- 1. Year labels are positioned at 1st July each year.
- 2. Data are from Sept and Nov (filled symbols) and Jan, Mar, May & July (empty symbols) routine monitoring periods only.
- 3. Deduct 43.76m from Department of Water gauge readings to convert to SWWMP depths.

Jandabup is in the Swan Coastal District (headquartered in Wanneroo) of the Swan DBCA Region.

JASPER (with Depth axis 0-12m)







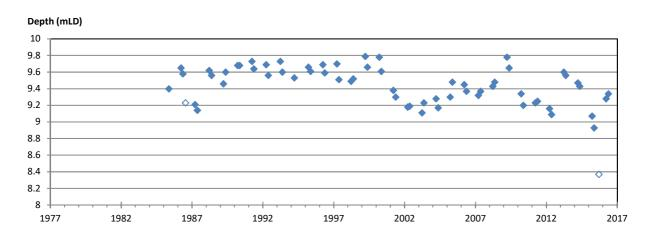
Notes:

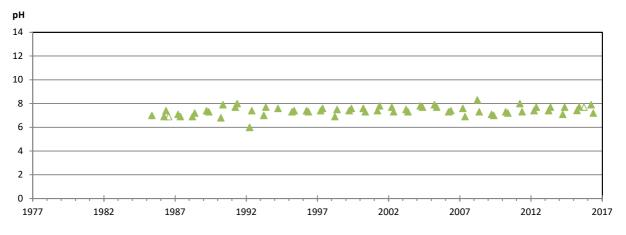
- 1. Year labels are positioned at 1st July each year.
- 2. Depth and pH data are from Sept and Nov (filled symbols) and Jan, Mar, May & July (empty symbols) routine monitoring periods only.
- 3. Salinity data are from September and November routine monitoring periods only.

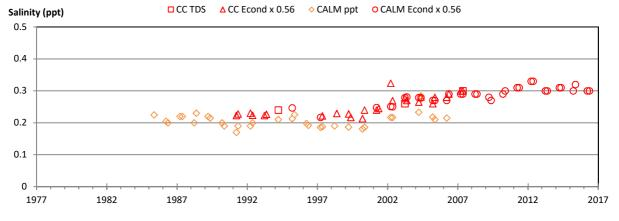
Jasper is a component of the 'Gingilup-Jasper Wetland System', which is listed in the 'Directory of Important Wetlands in Australia'.

Jasper is in the Donnelly District (headquartered in Pemberton) of the Warren DBCA Region.

JASPER (with Depth axis 8-10m)







Notes:

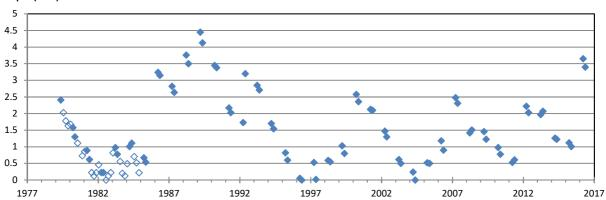
- 1. Year labels are positioned at 1st July each year.
- 2. Depth and pH data are from Sept and Nov (filled symbols) and Jan, Mar, May & July (empty symbols) routine monitoring periods only.
- 3. Salinity data are from September and November routine monitoring periods only.

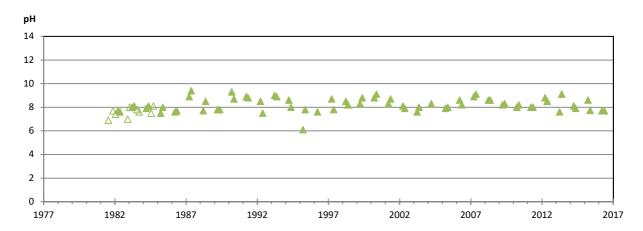
Jasper is a component of the 'Gingilup-Jasper Wetland System', which is listed in the 'Directory of Important Wetlands in Australia'.

Jasper is in the Donnelly District (headquartered in Pemberton) of the Warren DBCA Region.

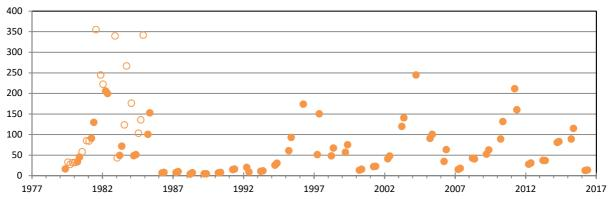
JERDACUTTUP

Depth (mLD)





Salinity (ppt)



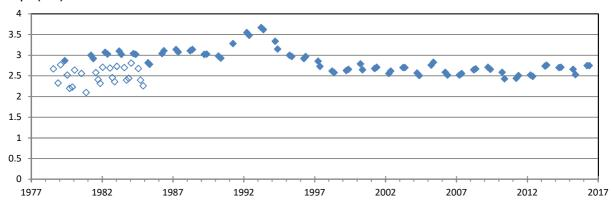
Notes:

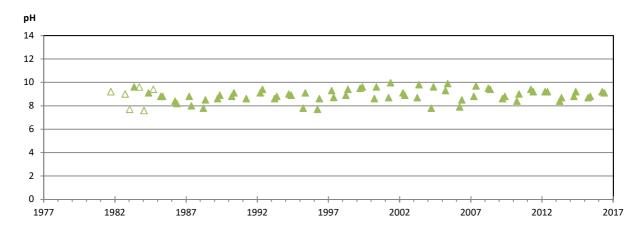
- 1. Year labels are positioned at 1st July each year.
- 2. Data are from Sept and Nov (filled symbols) and Jan, Mar, May & July (empty symbols) routine monitoring periods only.

Jerdacuttup is in the Albany District of the South Coast DBCA Region

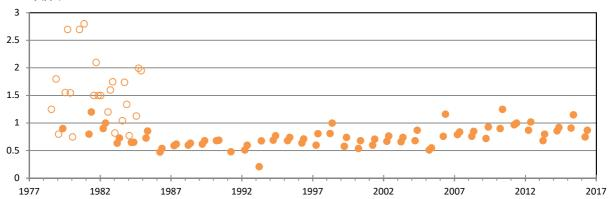
JOONDALUP

Depth (mLD)





Salinity (ppt)



Notes:

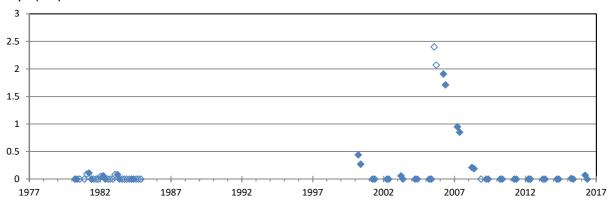
- 1. Year labels are positioned at 1st July each year.
- 2. Data are from Sept and Nov (filled symbols) and Jan, Mar, May & July (empty symbols) routine monitoring periods only.
- $3. \ \ Deduct\ 14.25m\ from\ Department\ of\ Water\ gauge\ readings\ to\ convert\ to\ SWWMP\ depths.$

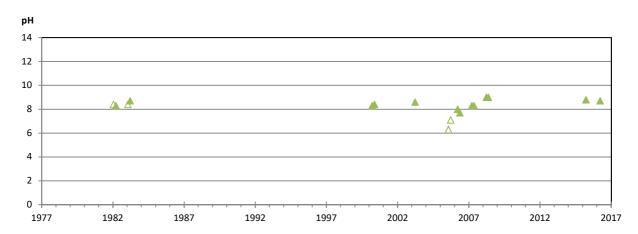
Joondalup Lake is listed in the 'Directory of Important Wetlands in Australia'.

Joondalup is in the Swan Coastal District (headquartered in Wanneroo) of the Swan DBCA Region.

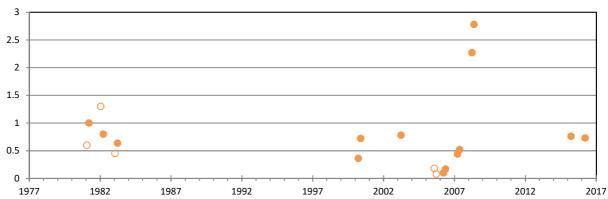
KENT 29020

Depth (mLD)





Salinity (ppt)



Notes:

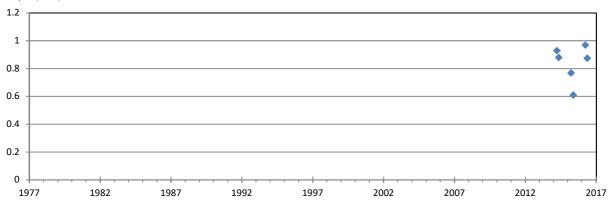
- 1. Year labels are positioned at 1st July each year.
- 2. Data are from Sept and Nov (filled symbols) and Jan, Mar, May & July (empty symbols) routine monitoring periods only.

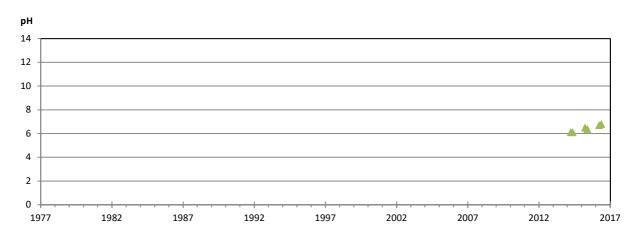
 $Kent\ 29020\ (also\ known\ as\ East\ Lake\ Bryde)\ is\ a\ component\ of\ the\ `Lake\ Bryde-East\ Lake\ Bryde\ System',\ which\ is\ listed\ in\ the\ `Directory\ of\ Important\ Wetlands\ in\ Australia'.$

Kent 29020 is within the Lake Bryde Natural Diversity Recovery Catchment and is in the Southern Wheatbelt geographical area (headquartered in Narrogin) of the Wheatbelt DBCA Region.

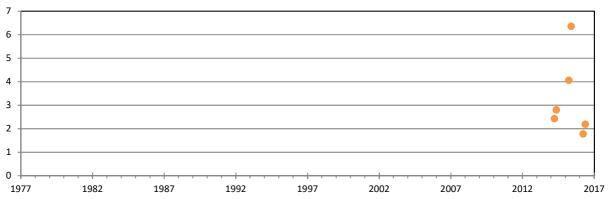
KULUNILUP

Depth (mLD)





Salinity (ppt)



Notes:

- 1. Year labels are positioned at 1st July each year.
- 2. Data are from September and November routine monitoring periods only.
- 3. The depth gauge at Kulunilup is 'uncalibrated', as it has yet to be surveyed to the deepest point in this wetland.

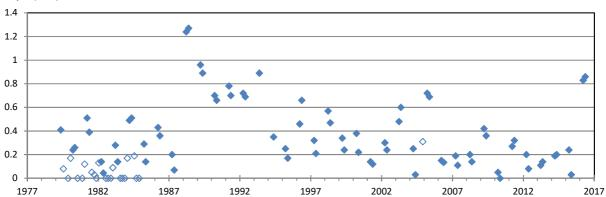
Kulunilup is a component of the 'Byenup Lagoon System', which is listed in the 'Directory of Important Wetlands in Australia'.

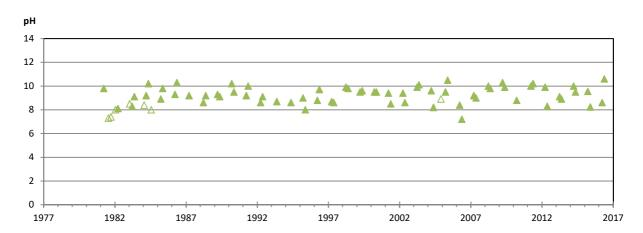
Kulunilup is within the former Muir-Unicup Natural Diversity Recovery Catchment.

Kulunilup is in the Donnelly District (headquartered in Pemberton) of the Warren DBCA Region.

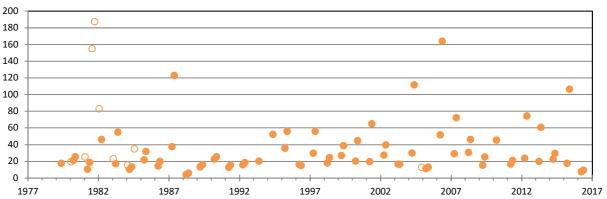
KWORNICUP

Depth (mLD)





Salinity (ppt)



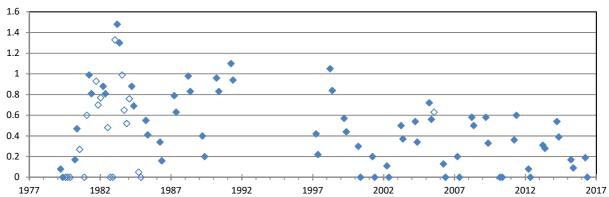
Notes:

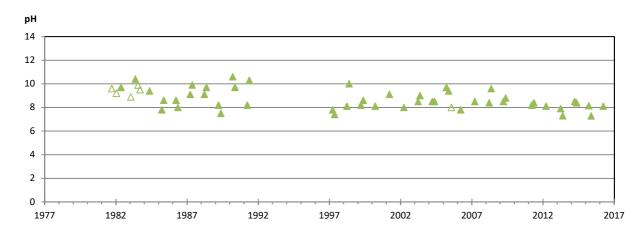
- 1. Year labels are positioned at 1st July each year.
- 2. Data are from Sept and Nov (filled symbols) and Jan, Mar, May & July (empty symbols) routine monitoring periods only.

Kwornicup is in the Frankland District (headquartered in Walpole) of the Warren DBCA Region.

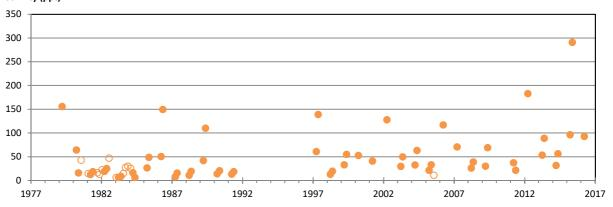
LITTLE WHITE

Depth (mLD)





Salinity (ppt)



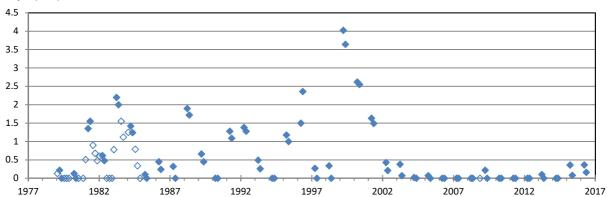
Notes:

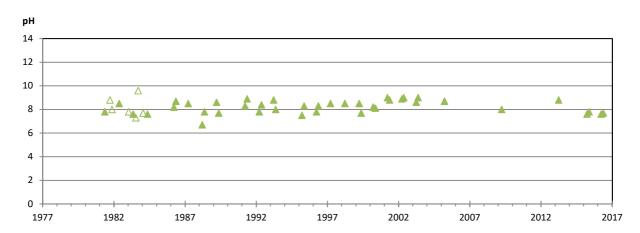
- 1. Year labels are positioned at 1st July each year.
- 2. Data are from Sept and Nov (filled symbols) and Jan, Mar, May & July (empty symbols) routine monitoring periods only.

Little White is in the Southern Wheatbelt geographical area (headquartered in Narrogin) of the Wheatbelt DBCA Region.

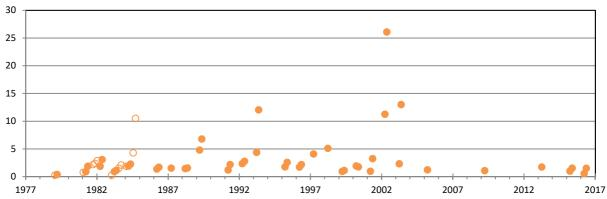
LOGUE IM

Depth (mLD)





Salinity (ppt)



Notes:

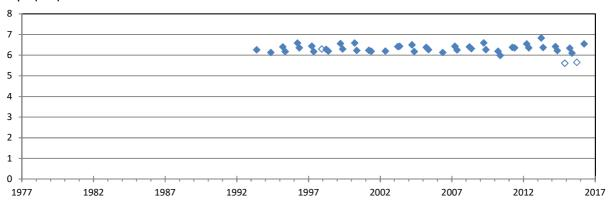
- $1. \ ^{IM} indicates this is one of 25 wetlands Intensively Monitored for additional biological and physico-chemical attributes.$
- 2. Year labels are positioned at 1st July each year.
- 3. Data are from Sept and Nov (filled symbols) and Jan, Mar, May & July (empty symbols) routine monitoring periods only.

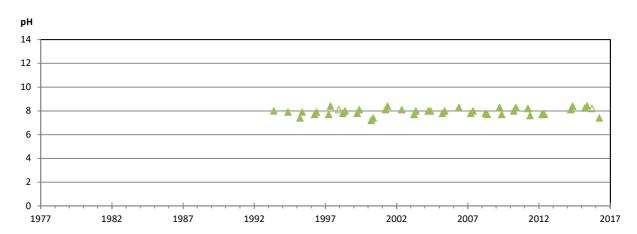
Logue is a component of the 'Lake Logue-Indoon System', which is listed in the 'Directory of Important Wetlands in Australia'.

Logue is in the Moora District (headquartered in Jurien Bay) of the Midwest DBCA Region.

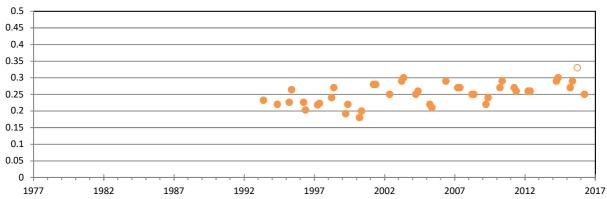
MARINGUP (with Depth axis 0-8m)

Depth (mLD)





Salinity (ppt)



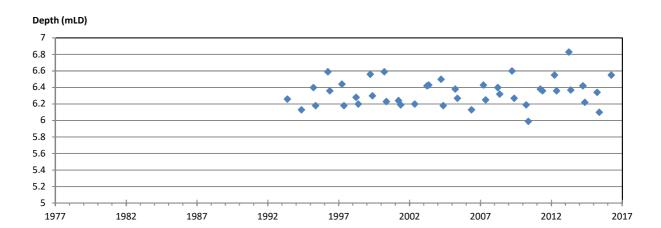
Notes:

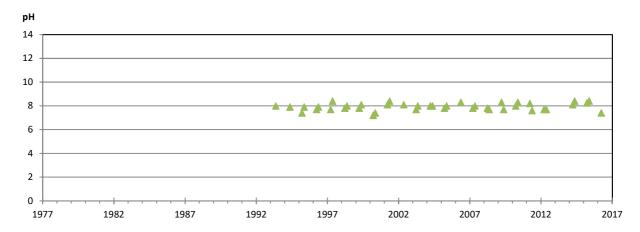
- 1. Year labels are positioned at 1st July each year.
- 2. Data are from Sept and Nov (filled symbols) and Jan, Mar, May & July (empty symbols) routine monitoring periods only.

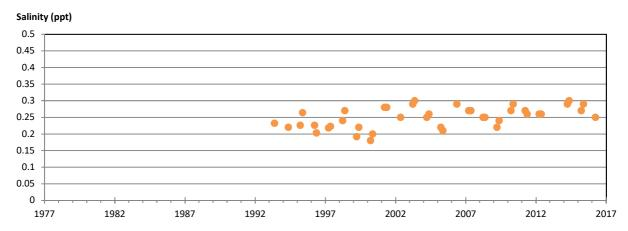
Maringup Lake is listed in the 'Directory of Important Wetlands in Australia'.

Maringup is in the Donnelly District (headquartered in Pemberton) of the Warren DBCA Region.

MARINGUP (with Depth axis 5-7m)







Notes:

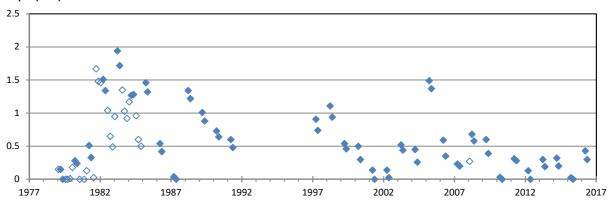
- 1. Year labels are positioned at 1st July each year.
- 2. Data are from September and November routine monitoring periods only.

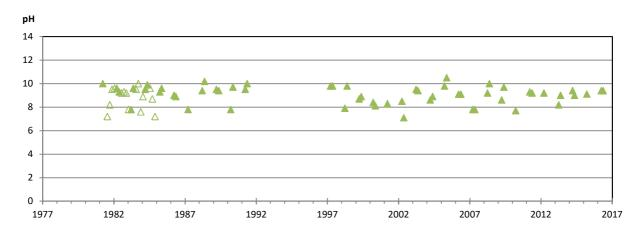
Maringup Lake is listed in the 'Directory of Important Wetlands in Australia'.

Maringup is in the Donnelly District (headquartered in Pemberton) of the Warren DBCA Region.

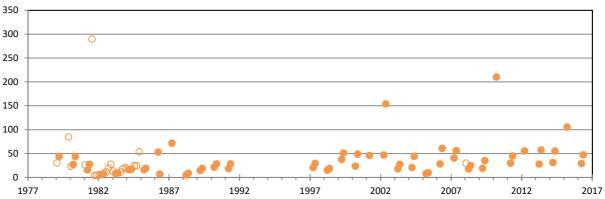
MARTINUP

Depth (mLD)





Salinity (ppt)



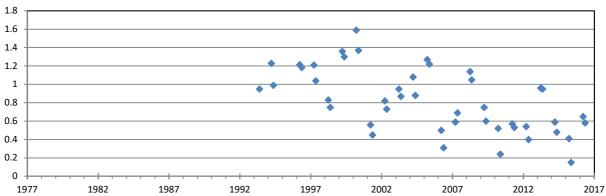
Notes:

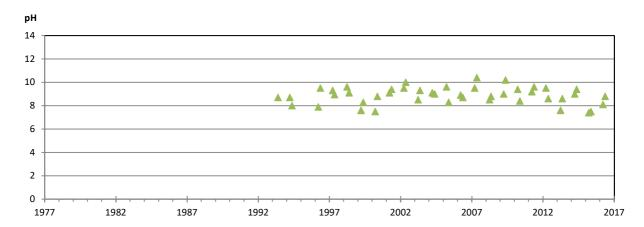
- 1. Year labels are positioned at 1st July each year.
- 2. Data are from Sept and Nov (filled symbols) and Jan, Mar, May & July (empty symbols) routine monitoring periods only.

Martinup is in the Southern Wheatbelt geographical area (headquartered in Narrogin) of the Wheatbelt DBCA Region.

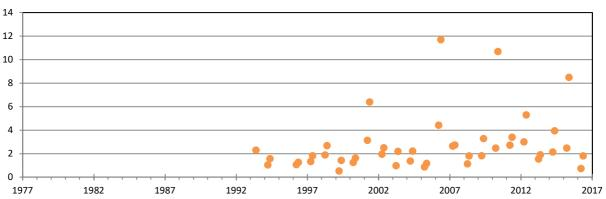
McLARTY







Salinity (ppt)



Notes:

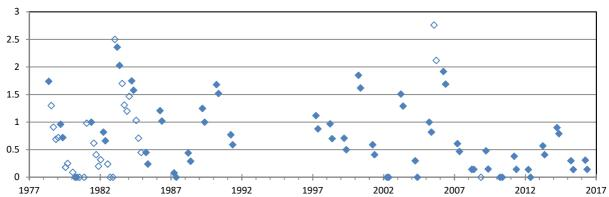
- 1. Year labels are positioned at 1st July each year.
- 2. Data are from September and November routine monitoring periods only.

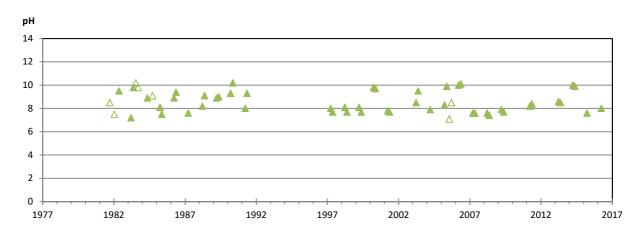
McLarty is a component of the 'Peel-Yalgorup System', which is listed as a Wetland of International Importance under the 'Ramsar' Convention on Wetlands, and is also a component of the 'Lake McLarty System' listed in the 'Directory of Important Wetlands in Australia'.

McLarty is in the Swan Coastal District (headquartered in Wanneroo) of the Swan DBCA Region.

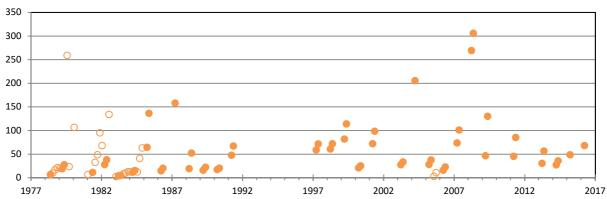
MEARS







Salinity (ppt)



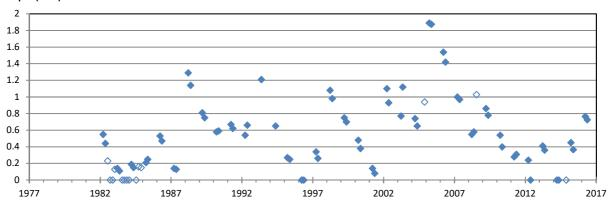
Notes:

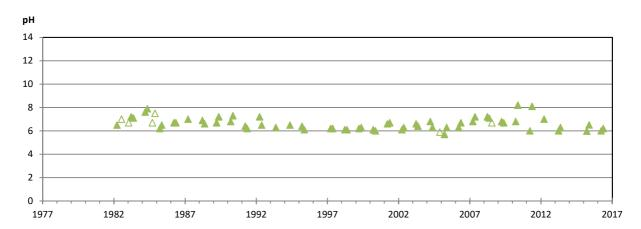
- 1. Year labels are positioned at 1st July each year.
- 2. Data are from Sept and Nov (filled symbols) and Jan, Mar, May & July (empty symbols) routine monitoring periods only.

Mears is in the Southern Wheatbelt geographical area (headquartered in Narrogin) of the Wheatbelt DBCA Region.

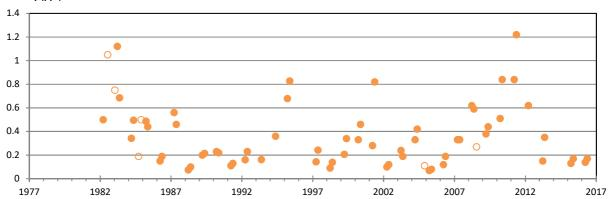
METTLER

Depth (mLD)





Salinity (ppt)



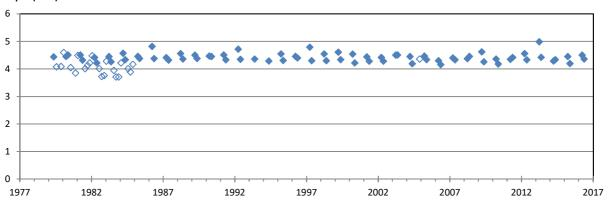
Notes:

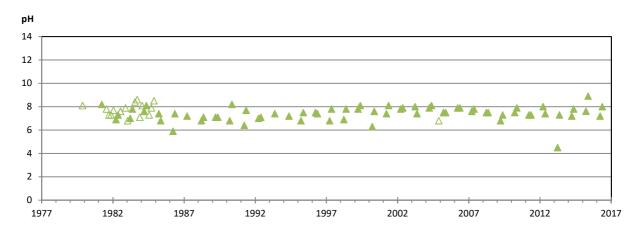
- 1. Year labels are positioned at 1st July each year.
- 2. Data are from Sept and Nov (filled symbols) and Jan, Mar, May & July (empty symbols) routine monitoring periods only.

Mettler is in the Albany District of the South Coast DBCA Region

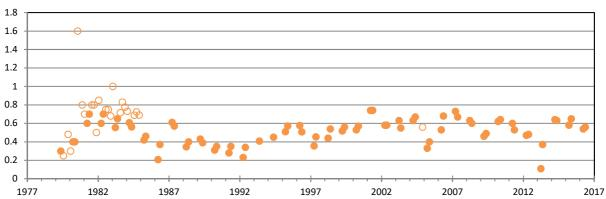
MOATES (with Depth axis 0-6m)

Depth (mLD)





Salinity (ppt)



Notes:

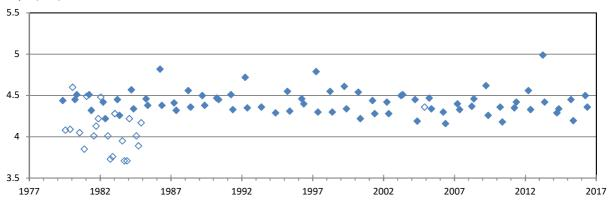
- 1. Year labels are positioned at 1st July each year.
- 2. Data are from Sept and Nov (filled symbols) and Jan, Mar, May & July (empty symbols) routine monitoring periods only.

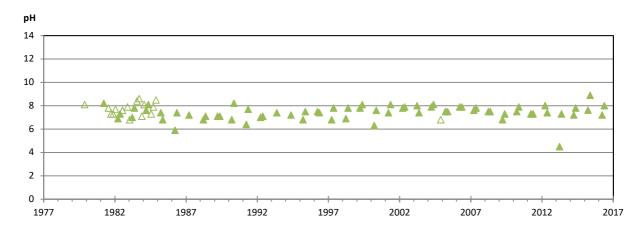
 $Moates\ is\ a\ component\ of\ the\ `Moates\ Lake\ System',\ which\ is\ listed\ in\ the\ `Directory\ of\ Important\ Wetlands\ in\ Australia'.$

Moates is in the Albany District of the South Coast DBCA Region

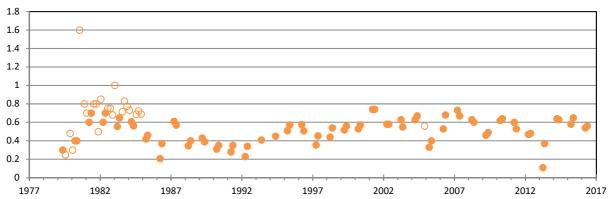
MOATES (with Depth axis 3.5-5.5m)

Depth (mLD)





Salinity (ppt)



Notes:

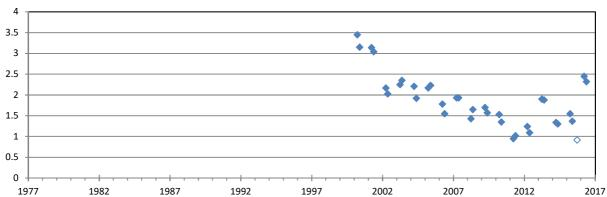
- 1. Year labels are positioned at 1st July each year.
- 2. Data are from Sept and Nov (filled symbols) and Jan, Mar, May & July (empty symbols) routine monitoring periods only.

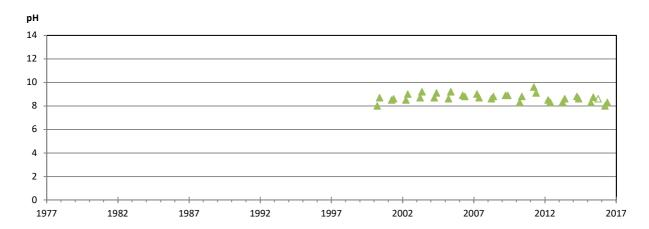
Moates is a component of the 'Moates Lake System', which is listed in the 'Directory of Important Wetlands in Australia'.

Moates is in the Albany District of the South Coast DBCA Region

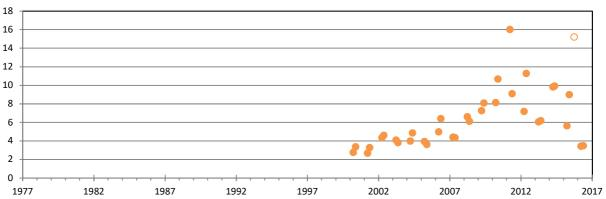
MORTIJINUP

Depth (mLD)





Salinity (ppt)



Notes:

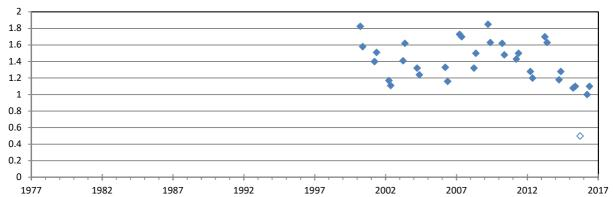
- 1. Year labels are positioned at 1st July each year.
- 2. Data are from Sept and Nov (filled symbols) and Jan, Mar, May & July (empty symbols) routine monitoring periods only.

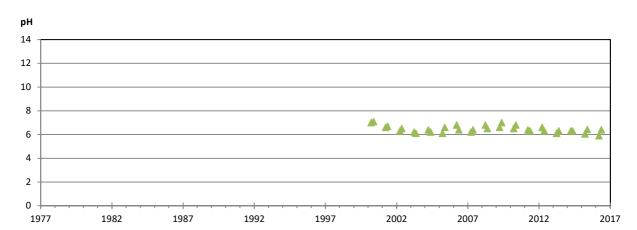
Mortijinup is a component of the 'Mortijinup Lake System', which is listed in the 'Directory of Important Wetlands in Australia'.

Mortijinup is in the Esperance District of the South Coast DBCA Region.

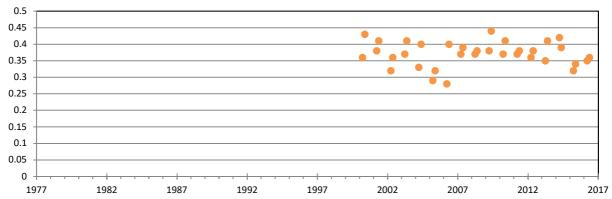
MOUNT LE GRAND

Depth (mLD)





Salinity (ppt)



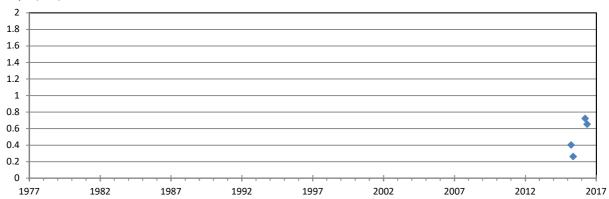
Notes:

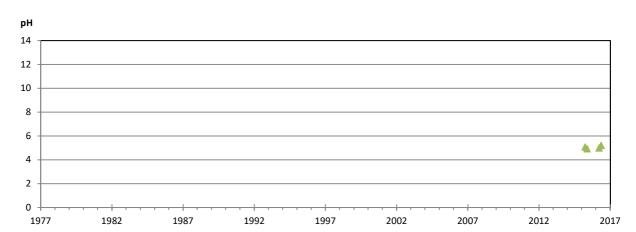
- 1. Year labels are positioned at 1st July each year.
- 2. Data are from Sept and Nov (filled symbols) and Jan, Mar, May & July (empty symbols) routine monitoring periods only.

Mount Le Grand is in the Esperance District of the South Coast DBCA Region.

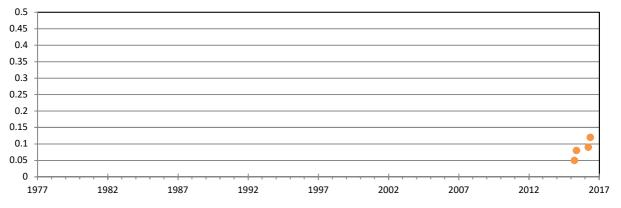
MOWEN

Depth (mLD)





Salinity (ppt)



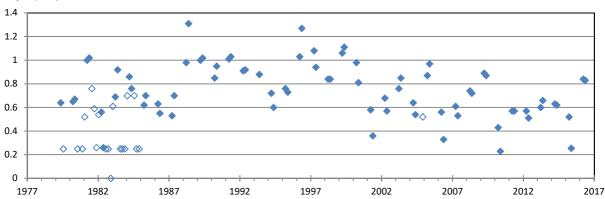
Notes:

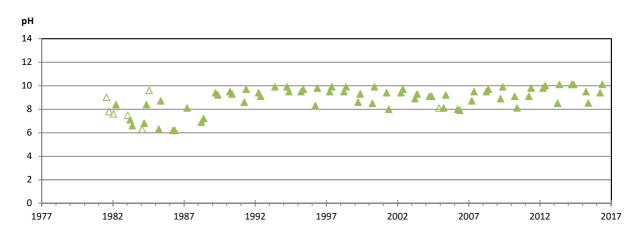
- 1. Year labels are positioned at 1st July each year.
- 2. Data are from September and November routine monitoring periods only.

Mowen is in the Blackwood District of the South West DBCA Region.

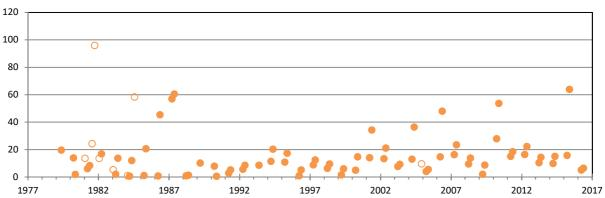
MUIR

Depth (mLD)





Salinity (ppt)



Notes:

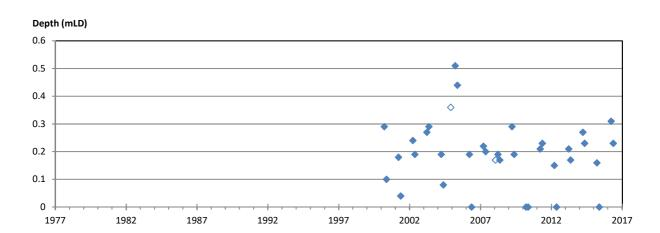
- 1. Year labels are positioned at 1st July each year.
- 2. Data are from Sept and Nov (filled symbols) and Jan, Mar, May & July (empty symbols) routine monitoring periods only.

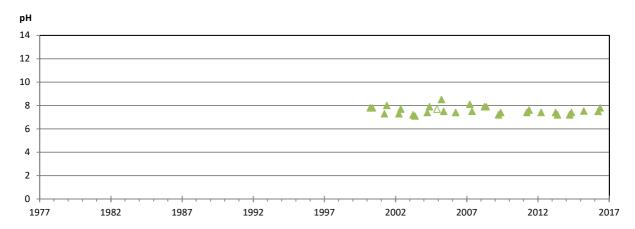
Lake Muir is a component of the 'Muir-Byenup System', which is listed as a Wetland of International Importance under the 'Ramsar' Convention on Wetlands.

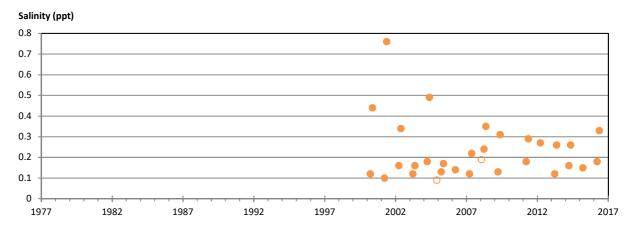
Lake Muir is also listed in the 'Directory of Important Wetlands in Australia'.

Muir is within the former Muir-Unicup Natural Diversity Recovery Catchment and is in the Donnelly District (headquartered in Pemberton) of the Warren DBCA Region.

NGOPITCHUP







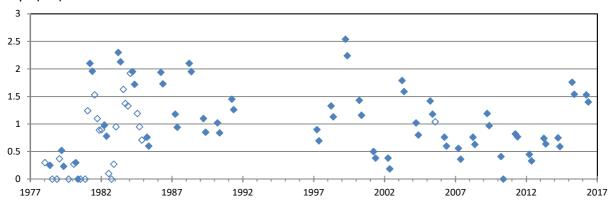
Notes:

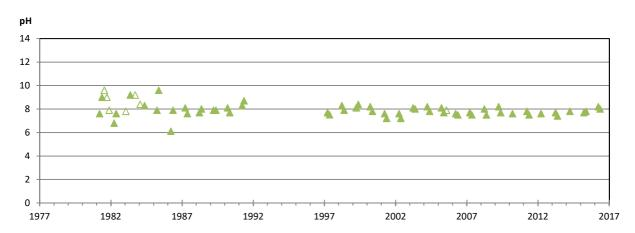
- 1. Year labels are positioned at 1st July each year.
- 2. Data are from Sept and Nov (filled symbols) and Jan, Mar, May & July (empty symbols) routine monitoring periods only.

Ngopitchup is in the Southern Wheatbelt geographical area (headquartered in Narrogin) of the Wheatbelt DBCA Region.

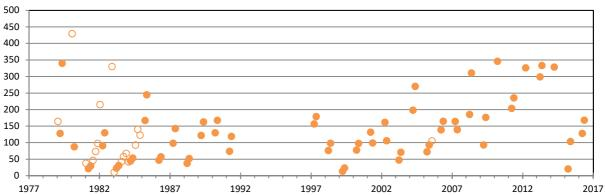
NINAN

Depth (mLD)





Salinity (ppt)



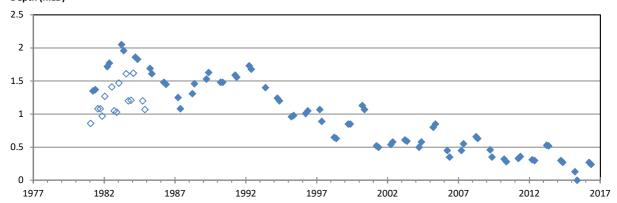
Notes:

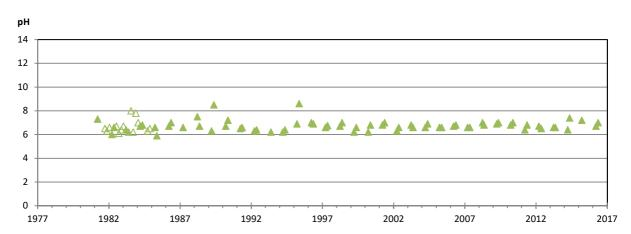
- 1. Year labels are positioned at 1st July each year.
- 2. Data are from Sept and Nov (filled symbols) and Jan, Mar, May & July (empty symbols) routine monitoring periods only.

Ninan is in the Central District (headquartered in Merredin) of the Wheatbelt DBCA Region.

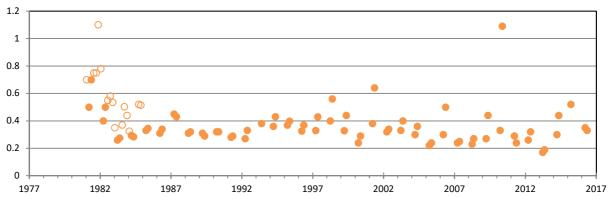
NINE MILE

Depth (mLD)





Salinity (ppt)



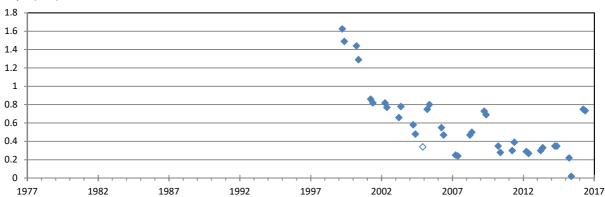
Notes:

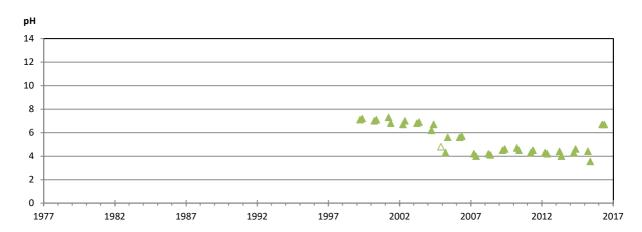
- 1. Year labels are positioned at 1st July each year.
- 2. Data are from Sept and Nov (filled symbols) and Jan, Mar, May & July (empty symbols) routine monitoring periods only.

Nine Mile is in the Swan Coastal District (headquartered in Wanneroo) of the Swan DBCA Region.

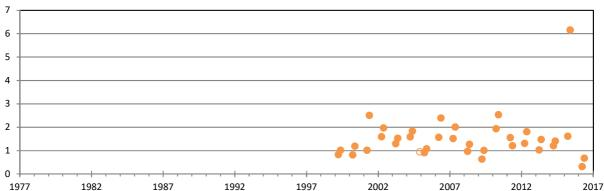
NOOBIJUP IM

Depth (mLD)





Salinity (ppt)



Notes

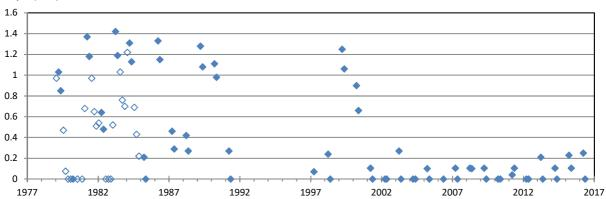
- $1. \ ^{IM} indicates this is one of 25 wetlands Intensively \ Monitored for additional biological \ and \ physico-chemical \ attributes.$
- 2. Year labels are positioned at $1^{\rm st}$ July each year.
- 3. Data are from Sept and Nov (filled symbols) and Jan, Mar, May & July (empty symbols) routine monitoring periods only.

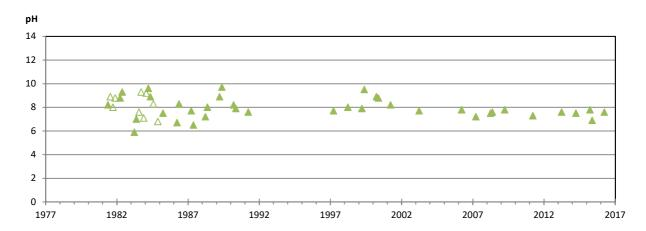
Noobijup is a component of the 'Byenup Lagoon System', which is listed in the 'Directory of Important Wetlands in Australia'.

Noobijup is within the former Muir-Unicup Natural Diversity Recovery Catchment and is in the Donnelly District (headquartered in Pemberton) of the Warren DBCA Region.

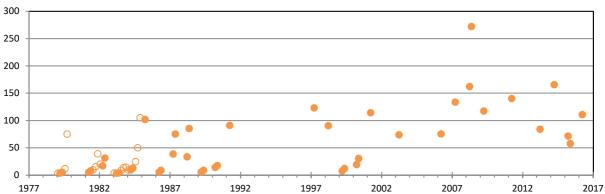
NOONYING







Salinity (ppt)



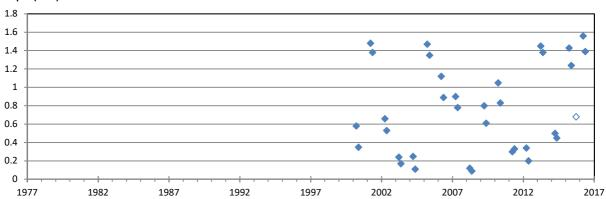
Notes:

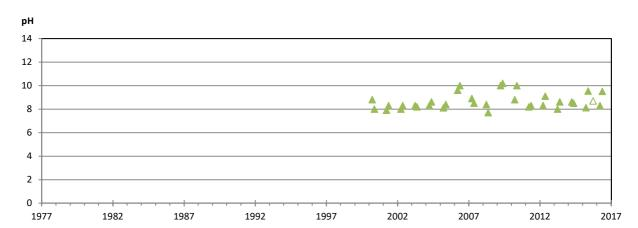
- 1. Year labels are positioned at 1st July each year.
- 2. Data are from Sept and Nov (filled symbols) and Jan, Mar, May & July (empty symbols) routine monitoring periods only.

Noonying is in the Central District (headquartered in Merredin) of the Wheatbelt DBCA Region.

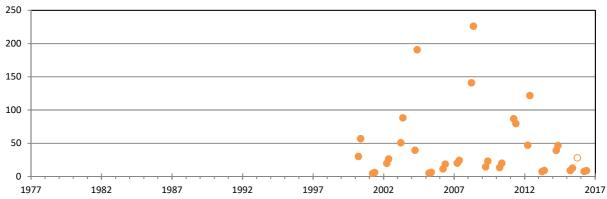
NORTH PARRIUP

Depth (mLD)





Salinity (ppt)



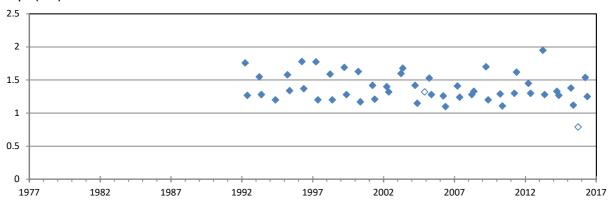
Notes:

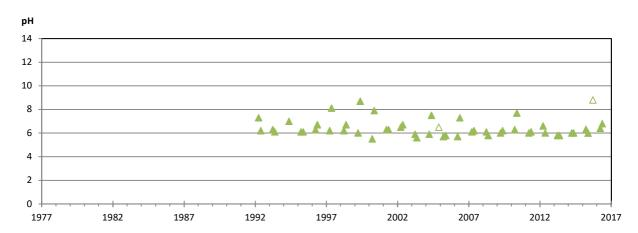
- 1. Year labels are positioned at 1st July each year.
- 2. Data are from Sept and Nov (filled symbols) and Jan, Mar, May & July (empty symbols) routine monitoring periods only.

North Parriup is in the Esperance District of the South Coast DBCA Region.

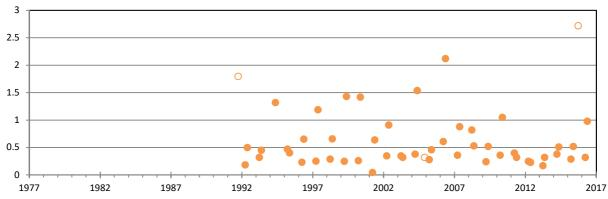
OWINGUP

Depth (mLD)





Salinity (ppt)



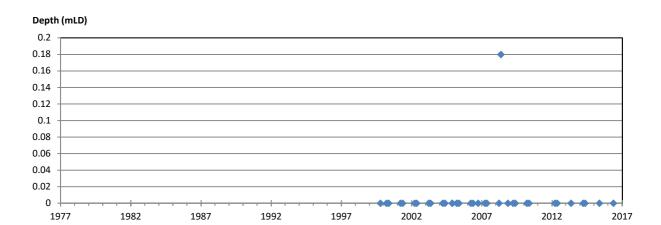
Notes:

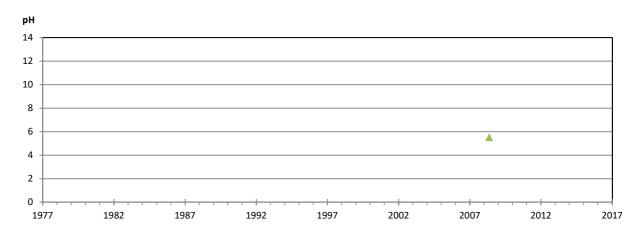
- 1. Year labels are positioned at 1st July each year.
- 2. Data are from Sept and Nov (filled symbols) and Jan, Mar, May & July (empty symbols) routine monitoring periods only.

Owingup is a component of the 'Owingup Swamp System', which is listed in the 'Directory of Important Wetlands in Australia'.

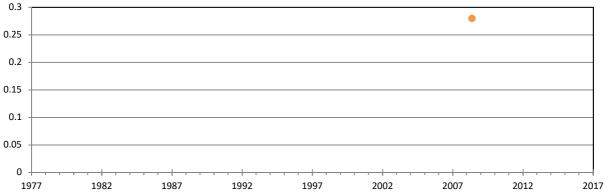
Owingup is in the Frankland District (headquartered in Walpole) of the Warren DBCA Region.

PABELUP SOUTH









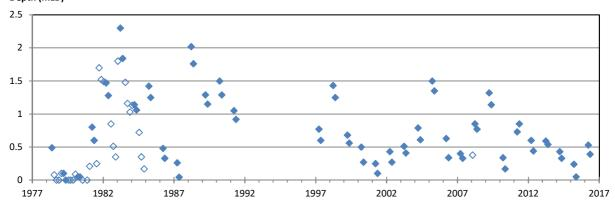
Notes:

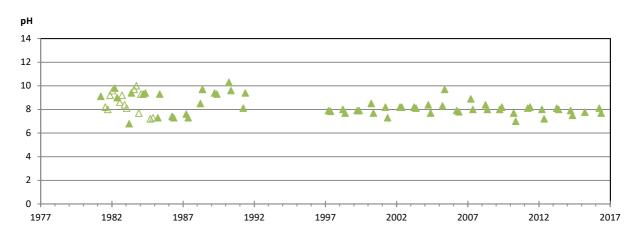
- 1. Year labels are positioned at 1st July each year.
- 2. Data are from September and November routine monitoring periods only.

Pabelup South is in the Albany District of the South Coast DBCA Region

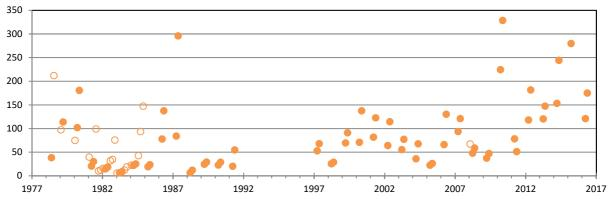
PARKEYERRING IM

Depth (mLD)





Salinity (ppt)



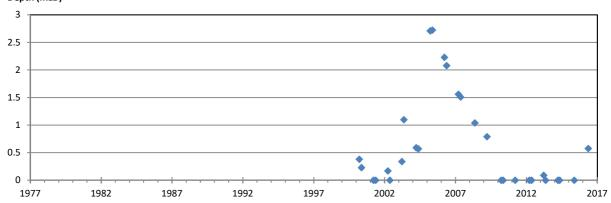
Notes:

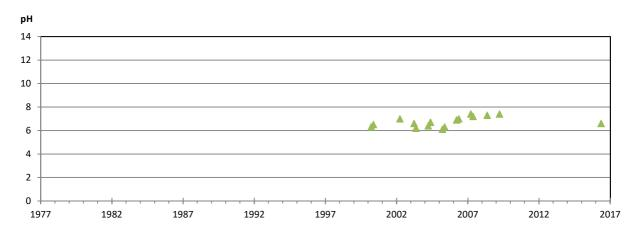
- 1. IM indicates this is one of 25 wetlands Intensively Monitored for additional biological and physico-chemical attributes.
- 2. Year labels are positioned at 1^{st} July each year.
- 3. Data are from Sept and Nov (filled symbols) and Jan, Mar, May & July (empty symbols) routine monitoring periods only.

Parkeyerring is in the Southern Wheatbelt geographical area (headquartered in Narrogin) of the Wheatbelt DBCA Region.

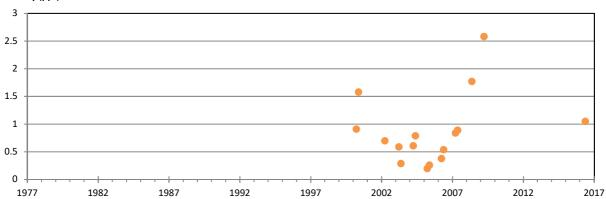
PILLENORUP

Depth (mLD)





Salinity (ppt)



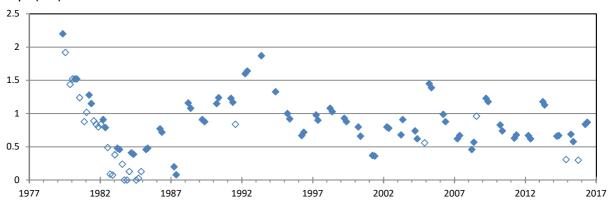
Notes:

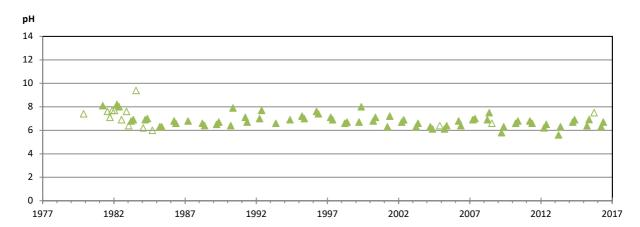
- 1. Year labels are positioned at 1st July each year.
- 2. Data are from September and November routine monitoring periods only.

Pillenorup is in the Albany District of the South Coast DBCA Region

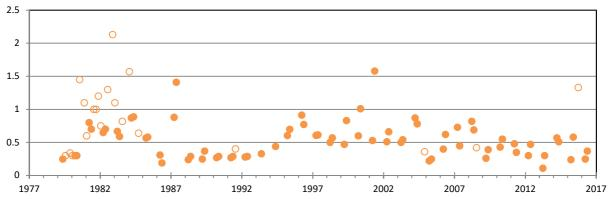
PLEASANT VIEW IM

Depth (mLD)





Salinity (ppt)



Notes:

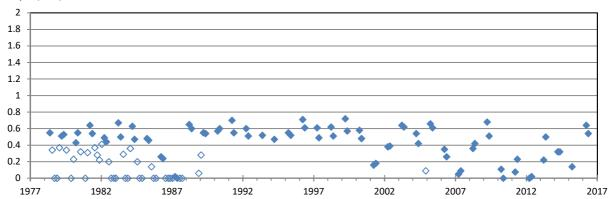
- $1. \ ^{IM} indicates this is one of 25 wetlands Intensively Monitored for additional biological and physico-chemical attributes.$
- 2. Year labels are positioned at 1st July each year.
- 3. Data are from Sept and Nov (filled symbols) and Jan, Mar, May & July (empty symbols) routine monitoring periods only.

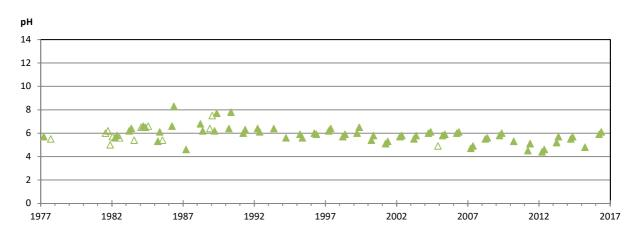
Pleasant View is a component of the 'Lake Pleasant View System', which is listed in the 'Directory of Important Wetlands in Australia'.

Pleasant View is in the Albany District of the South Coast DBCA Region

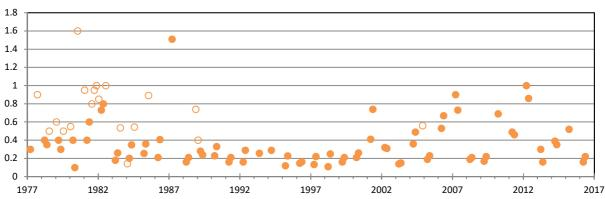
POORGINUP

Depth (mLD)





Salinity (ppt)



Notes:

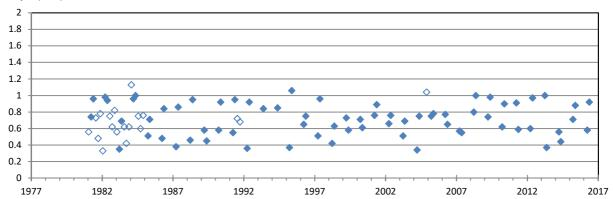
- 1. Year labels are positioned at 1st July each year.
- 2. Data are from Sept and Nov (filled symbols) and Jan, Mar, May & July (empty symbols) routine monitoring periods only.

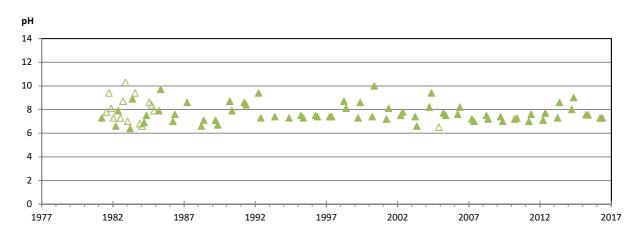
Poorginup is a component of the 'Muir-Byenup System', which is listed as a Wetland of International Importance under the 'Ramsar' Convention on Wetlands, and is also a component of the 'Byenup Lagoon System', which is listed in the 'Directory of Important Wetlands in Australia'.

Poorginup is within the former Muir-Unicup Natural Diversity Recovery Catchment and is in the Donnelly District (headquartered in Pemberton) of the Warren DBCA Region.

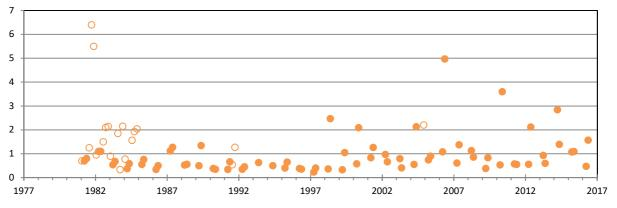
POWELL

Depth (mLD)





Salinity (ppt)



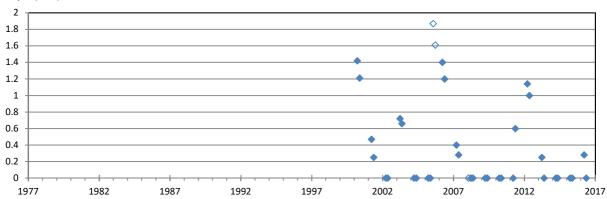
Notes:

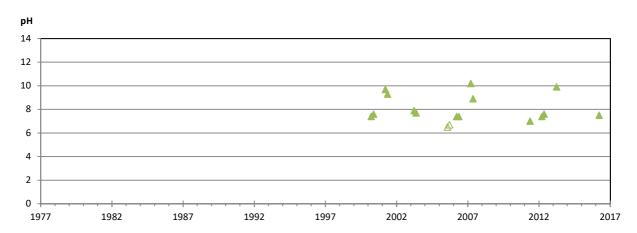
- 1. Year labels are positioned at 1st July each year.
- 2. Data are from Sept and Nov (filled symbols) and Jan, Mar, May & July (empty symbols) routine monitoring periods only.

Powell is in the Albany District of the South Coast DBCA Region

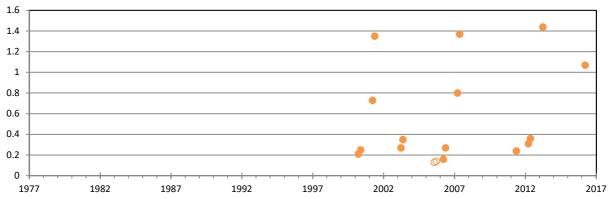
RANGE ROAD YATE

Depth (mLD)





Salinity (ppt)



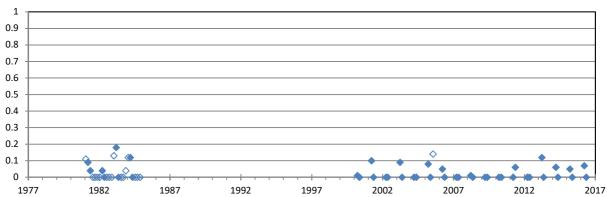
Notes:

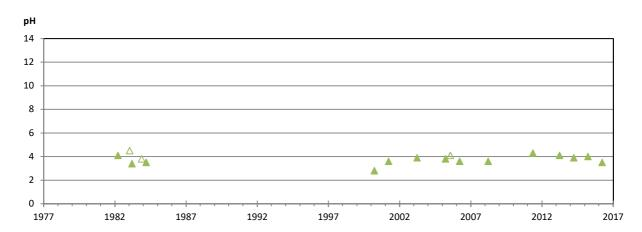
- 1. Year labels are positioned at 1st July each year.
- 2. Data are from Sept and Nov (filled symbols) and Jan, Mar, May & July (empty symbols) routine monitoring periods only.

Range Road Yate is in the Southern Wheatbelt geographical area (headquartered in Narrogin) of the Wheatbelt DBCA Region.

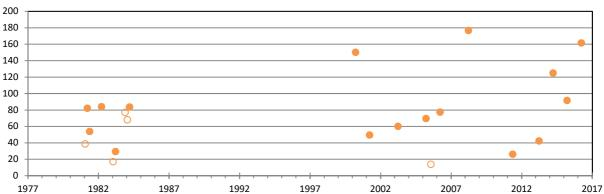
RED (BRUCE ROCK)

Depth (mLD)





Salinity (ppt)



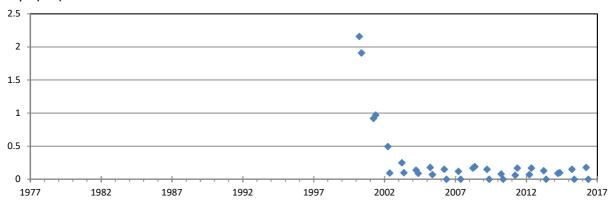
Notes:

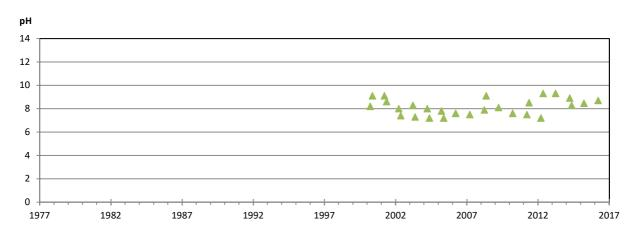
- 1. Year labels are positioned at 1st July each year.
- 2. Data are from Sept and Nov (filled symbols) and Jan, Mar, May & July (empty symbols) routine monitoring periods only.

Red (Bruce Rock) is in the Central District (headquartered in Merredin) of the Wheatbelt DBCA Region.

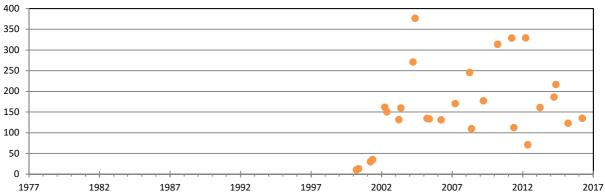
$RONNERUP^{\ IM}$

Depth (mLD)









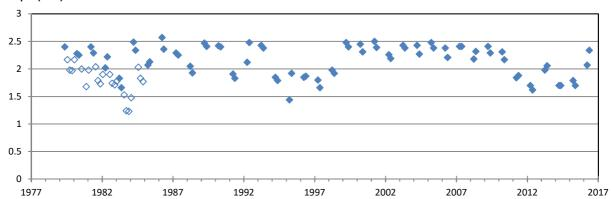
Notes:

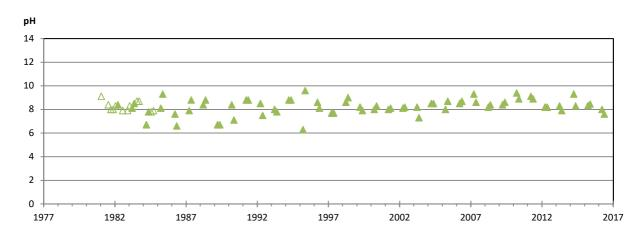
- $1. \ ^{IM} indicates this is one of 25 wetlands Intensively \ Monitored for additional biological \ and \ physico-chemical \ attributes.$
- 2. Year labels are positioned at 1^{st} July each year.
- 3. Data are from September and November routine monitoring periods only.

Ronnerup is in the Southern Wheatbelt geographical area (headquartered in Narrogin) of the Wheatbelt DBCA Region.

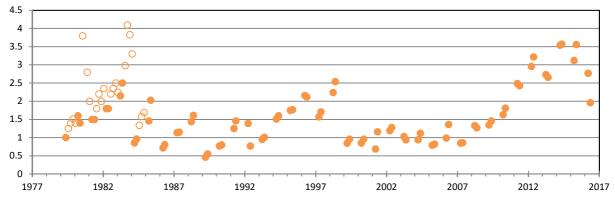
SHARK

Depth (mLD)





Salinity (ppt)



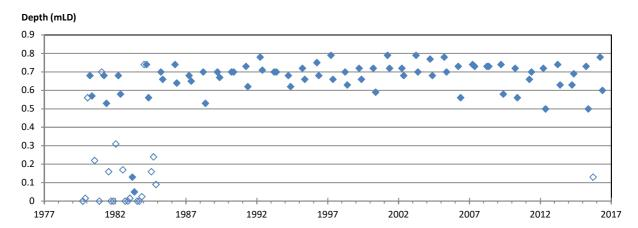
Notes:

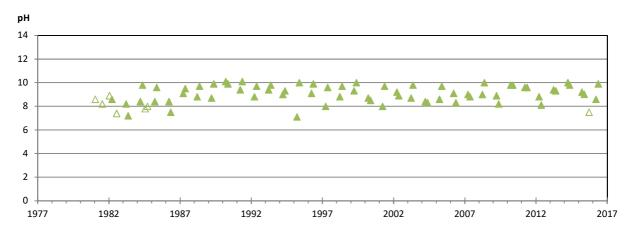
- 1. Year labels are positioned at 1st July each year.
- 2. Data are from Sept and Nov (filled symbols) and Jan, Mar, May & July (empty symbols) routine monitoring periods only.

Shark is within the former Esperance Lakes Natural Diversity Recovery Catchment.

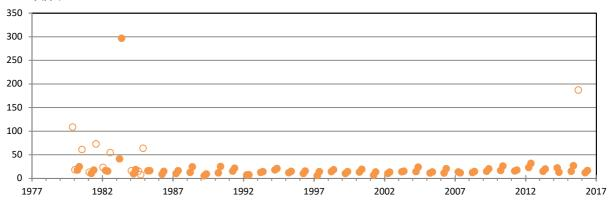
Shark is in the Esperance District of the South Coast DBCA Region.

STATION (with Salinity axis 0-350 ppt)





Salinity (ppt)



Notes:

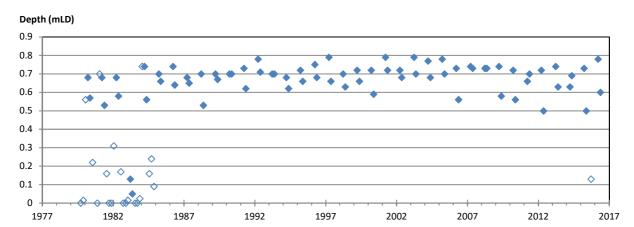
- 1. Year labels are positioned at 1st July each year.
- 2. Data are from Sept and Nov (filled symbols) and Jan, Mar, May & July (empty symbols) routine monitoring periods only.

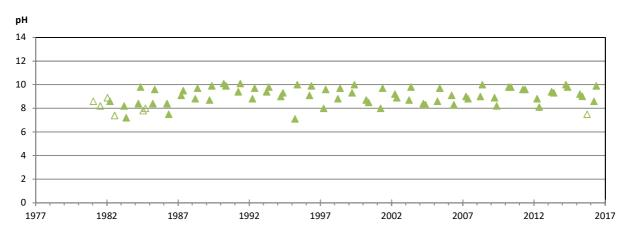
Station is a component of the 'Lake Warden System', which is listed as a Wetland of International Importance under the 'Ramsar' Convention on Wetlands.

Station is also a component of the 'Lake Warden System' listed in the 'Directory of Important Wetlands in Australia'.

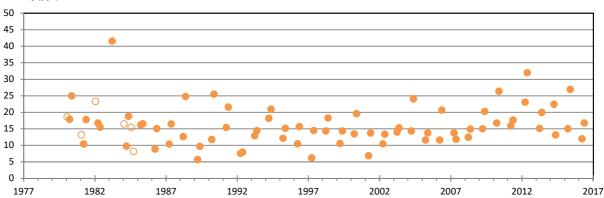
Station is within the former Esperance Lakes Natural Diversity Recovery Catchment and is in the Esperance District of the South Coast DBCA Region.

STATION (with Salinity axis 0-50 ppt)





Salinity (ppt)



Notes:

- 1. Year labels are positioned at 1st July each year.
- 2. Data are from Sept and Nov (filled symbols) and Jan, Mar, May & July (empty symbols) routine monitoring periods only.

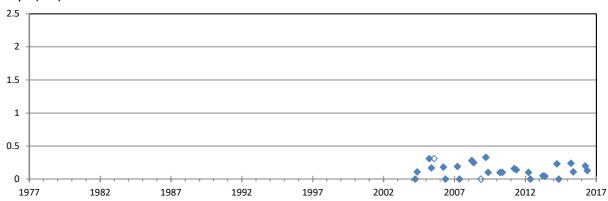
Station is a component of the 'Lake Warden System', which is listed as a Wetland of International Importance under the 'Ramsar' Convention on Wetlands.

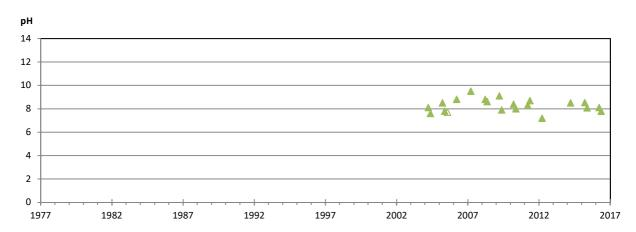
Station is also a component of the 'Lake Warden System' listed in the 'Directory of Important Wetlands in Australia'.

Station is within the former Esperance Lakes Natural Diversity Recovery Catchment and is in the Esperance District of the South Coast DBCA Region.

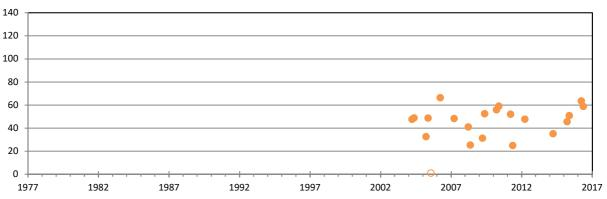
TAARBLIN (NORTH)

Depth (mLD)





Salinity (ppt)



Notes:

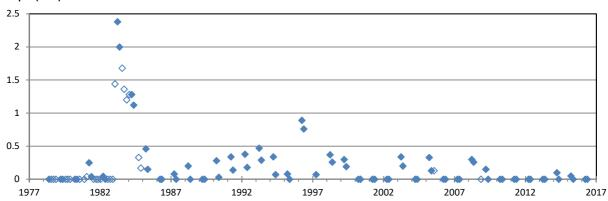
- 1. Year labels are positioned at 1st July each year.
- 2. Data are from Sept and Nov (filled symbols) and Jan, Mar, May & July (empty symbols) routine monitoring periods only.

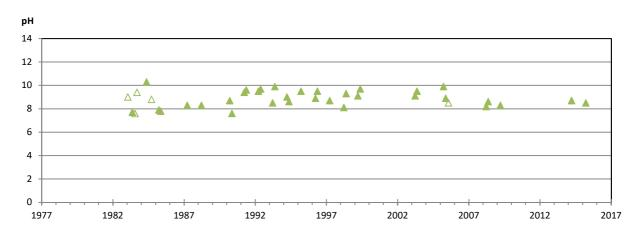
Taarblin (North) is a short distance downstream from, and receives pumped, bypassed and potentially overflow water from, the Toolibin Lake Natural Diversity Recovery Catchment.

Taarblin (North) is in the Southern Wheatbelt geographical area (headquartered in Narrogin) of the Wheatbelt DBCA Region.

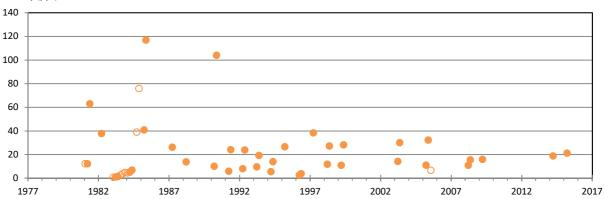
TAARBLIN (SOUTH)

Depth (mLD)





Salinity (ppt)



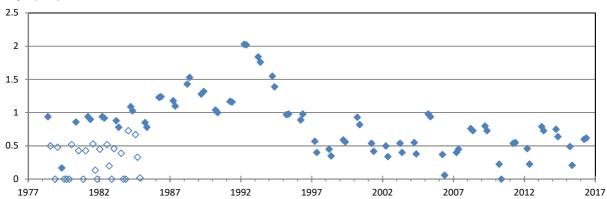
Notes:

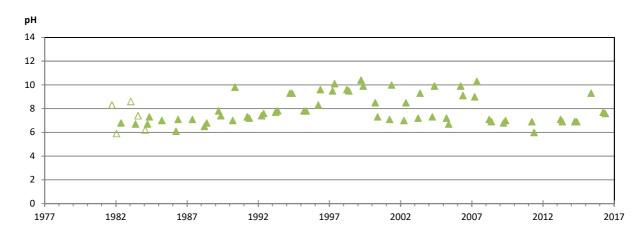
- 1. Year labels are positioned at 1st July each year.
- 2. Data are from Sept and Nov (filled symbols) and Jan, Mar, May & July (empty symbols) routine monitoring periods only.

 $Taarblin \, (South) \, is \, in \, the \, Southern \, Wheatbelt \, geographical \, area \, (headquartered \, in \, Narrogin) \, of \, the \, Wheatbelt \, DBCA \, Region.$

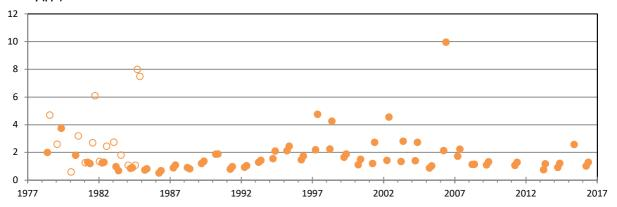
THOMSONS

Depth (mLD)





Salinity (ppt)



Notes:

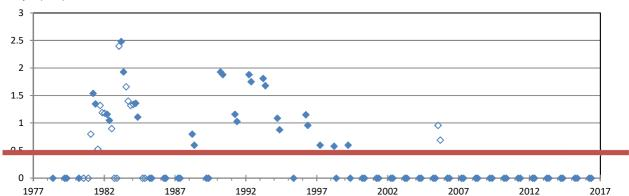
- 1. Year labels are positioned at 1st July each year.
- 2. Data are from Sept and Nov (filled symbols) and Jan, Mar, May & July (empty symbols) routine monitoring periods only.

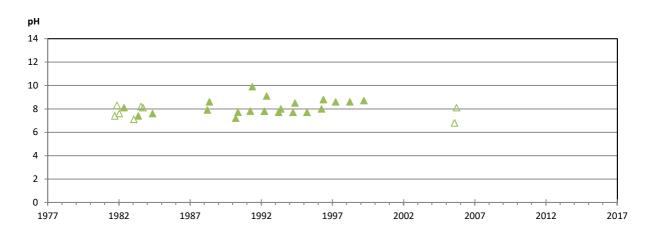
Thomsons Lake is a component of the 'Forrestdale and Thomsons Lakes' system, which is listed as a Wetland of International Importance under the 'Ramsar' Convention on Wetlands, and is also listed in the 'Directory of Important Wetlands in Australia'.

Thomsons is in the Swan Coastal District (headquartered in Wanneroo) of the Swan DBCA Region.

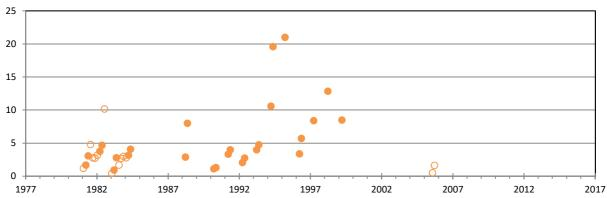
TOOLIBIN IM

Depth (mLD)





Salinity (ppt)



Notes:

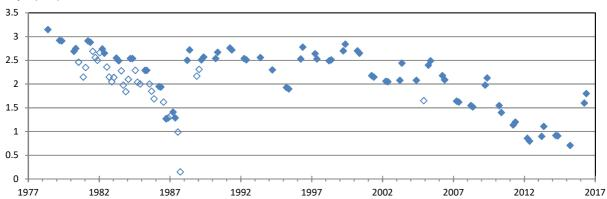
- $1.\,^{\mathrm{IM}}$ indicates this is one of 25 wetlands Intensively Monitored for additional biological and physico-chemical attributes.
- 2. Year labels are positioned at 1st July each year.
- 3. Data are from Sept and Nov (filled symbols) and Jan, Mar, May & July (empty symbols) routine monitoring periods only.
- 4. Some depth recordings less than $\approx 0.5 m$ at Toolibin are problematic. Contact author J. Lane for guidance.

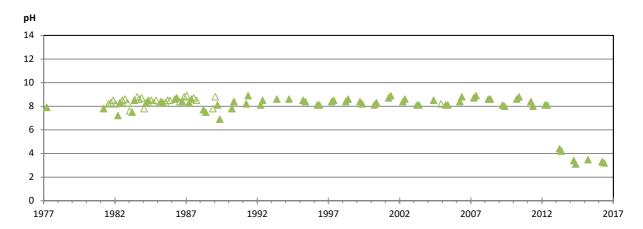
Toolibin Lake is listed as a Wetland of International Importance under the 'Ramsar' Convention on Wetlands and is also listed in the 'Directory of Important Wetlands in Australia'.

Toolibin is in the Toolibin Lake Natural Diversity Recovery Catchment and is in the Southern Wheatbelt geographical area (headquartered in Narrogin) of the Wheatbelt DBCA Region.

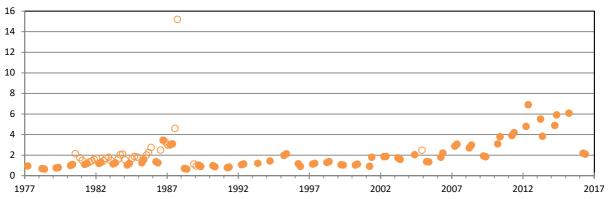
TORDIT-GURRUP

Depth (mLD)





Salinity (ppt)



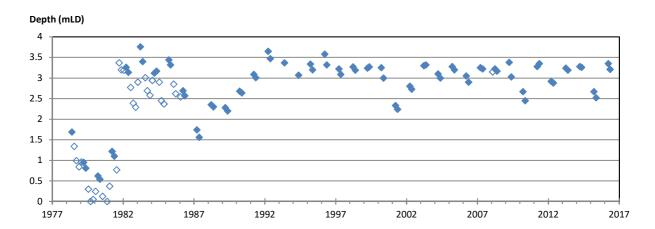
Notes:

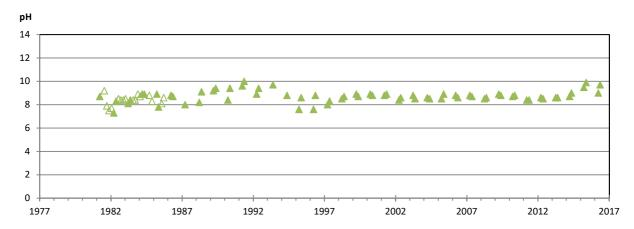
- 1. Year labels are positioned at 1st July each year.
- 2. Data are from Sept and Nov (filled symbols) and Jan, Mar, May & July (empty symbols) routine monitoring periods only.

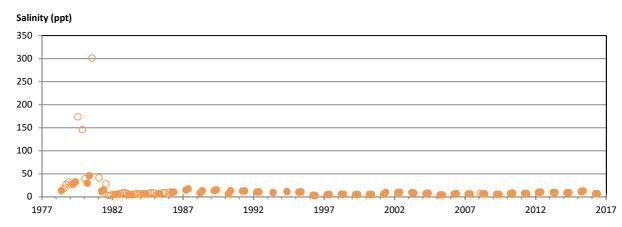
Tordit-Gurrup is a component of the 'Muir-Byenup System', which is listed as a Wetland of International Importance under the 'Ramsar' Convention on Wetlands, and is also a component of the 'Byenup Lagoon System' listed in the 'Directory of Important Wetlands in Australia'.

Tordit-Gurrup is within the former Muir-Unicup Natural Diversity Recovery Catchment and is in the Donnelly District (headquartered in Pemberton) of the Warren DBCA Region.

TOWERRINNING ^{IM} (with Salinity axis 0–350 ppt)





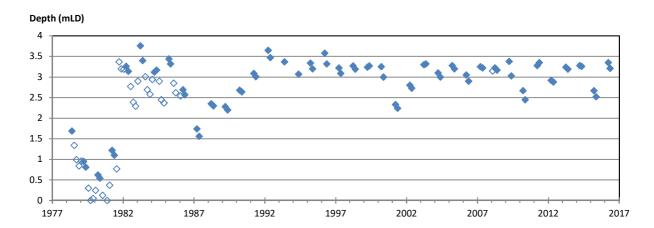


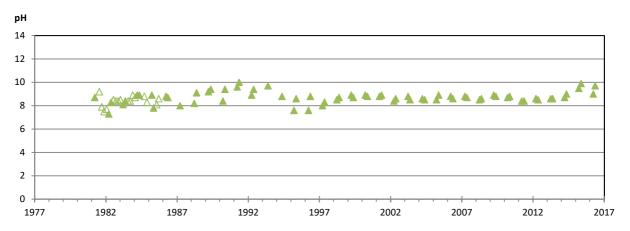
Notes:

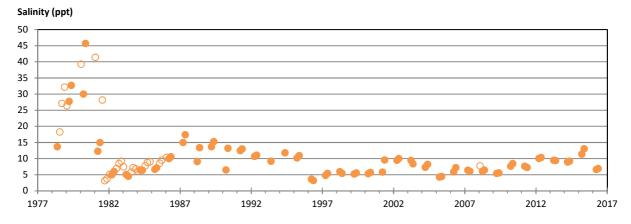
- $1. \ ^{IM} indicates \ this \ is \ one \ of \ 25 \ wetlands \ Intensively \ Monitored \ for \ additional \ biological \ and \ physico-chemical \ attributes.$
- 2. Year labels are positioned at 1st July each year.
- 3. Data are from Sept and Nov (filled symbols) and Jan, Mar, May & July (empty symbols) routine monitoring periods only.

Towerrinning is in the Wellington District (headquartered in Collie) of the South West DBCA Region.

TOWERRINNING IM (with Salinity axis 0–50 ppt)







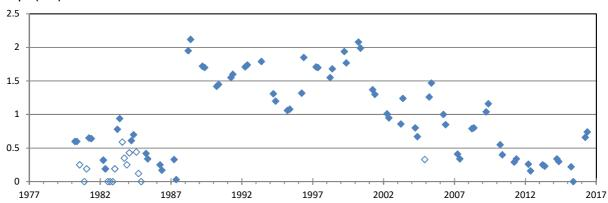
Notes:

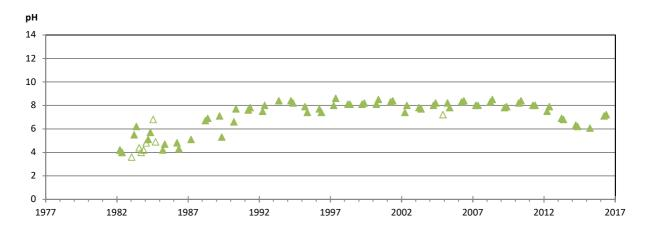
- $1. \ ^{IM} indicates \ this \ is \ one \ of \ 25 \ wetlands \ Intensively \ Monitored \ for \ additional \ biological \ and \ physico-chemical \ attributes.$
- 2. Year labels are positioned at 1st July each year.
- 3. Data are from Sept and Nov (filled symbols) and Jan, Mar, May & July (empty symbols) routine monitoring periods only.

Towerrinning is in the Wellington District (headquartered in Collie) of the South West DBCA Region.

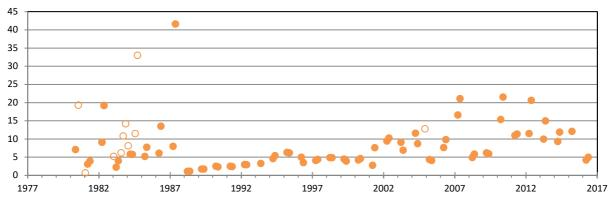
UNICUP

Depth (mLD)





Salinity (ppt)



Notes:

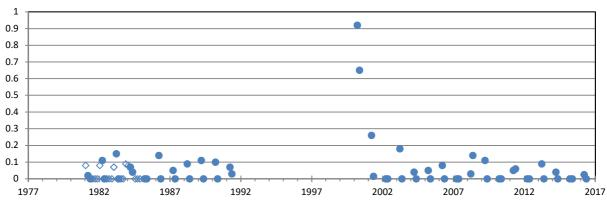
- 1. Year labels are positioned at 1st July each year.
- 2. Data are from Sept and Nov (filled symbols) and Jan, Mar, May & July (empty symbols) routine monitoring periods only.

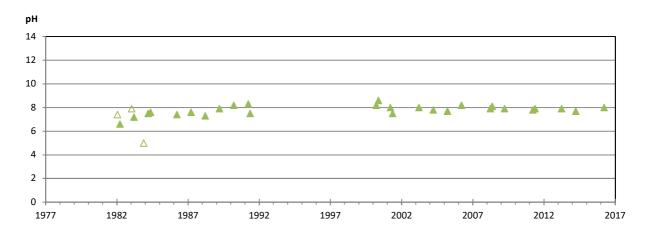
Unicup is a component of the 'Byenup Lagoon System', which is listed in the 'Directory of Important Wetlands in Australia'.

Unicup is within the former Muir-Unicup Natural Diversity Recovery Catchment and is in the Donnelly District (headquartered in Pemberton) of the Warren DBCA Region.

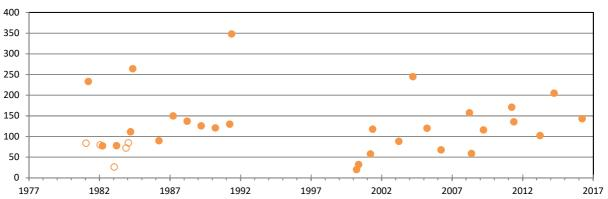
VARLEY

Depth (mLD)





Salinity (ppt)



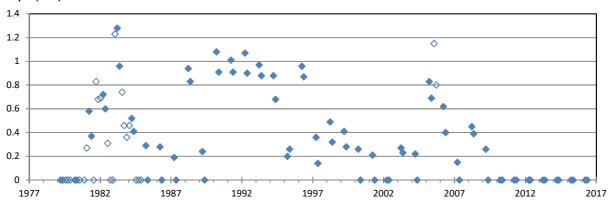
Notes:

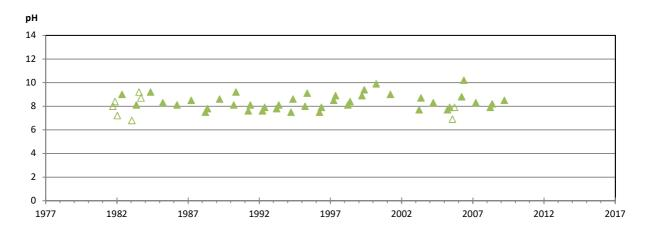
- 1. Year labels are positioned at 1st July each year.
- 2. Data are from Sept and Nov (filled symbols) and Jan, Mar, May & July (empty symbols) routine monitoring periods only.

Varley is in the Southern Wheatbelt geographical area (headquartered in Narrogin) of the Wheatbelt DBCA Region.

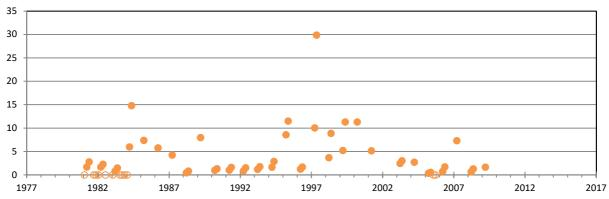
WALBYRING

Depth (mLD)





Salinity (ppt)



Notes:

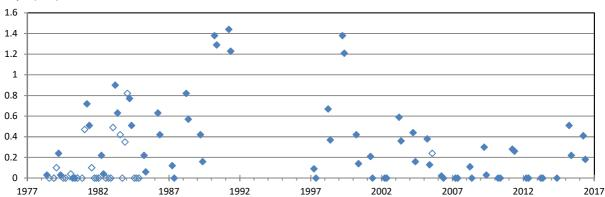
- 1. Year labels are positioned at 1st July each year.
- 2. Data are from Sept and Nov (filled symbols) and Jan, Mar, May & July (empty symbols) routine monitoring periods only.

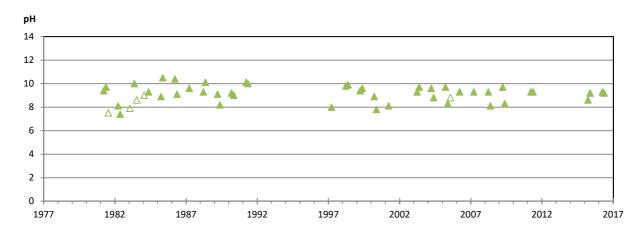
Walbyring is a short distance downstream from, and potentially receives overflow water from, the Toolibin Lake Natural Diversity Recovery Catchment.

Walbyring is in the Southern Wheatbelt geographical area (headquartered in Narrogin) of the Wheatbelt DBCA Region.

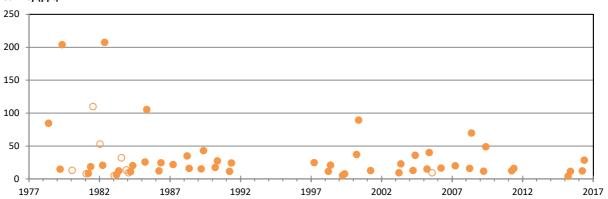
WALYORMOURING IM

Depth (mLD)





Salinity (ppt)



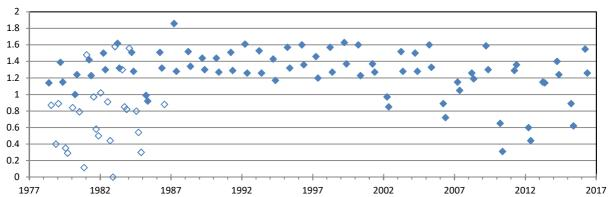
Notes:

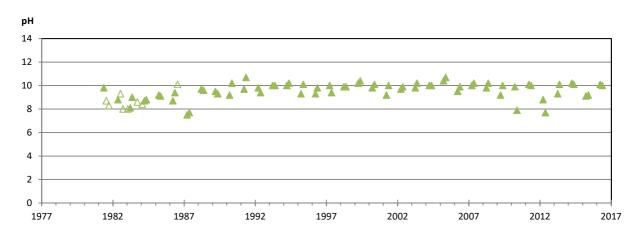
- 1. IM indicates this is one of 25 wetlands Intensively Monitored for additional biological and physico-chemical attributes.
- 2. Year labels are positioned at $1^{\rm st}$ July each year.
- 3. Data are from Sept and Nov (filled symbols) and Jan, Mar, May & July (empty symbols) routine monitoring periods only.

Walyormouring is in the Central District (headquartered in Merredin) of the Wheatbelt DBCA Region.

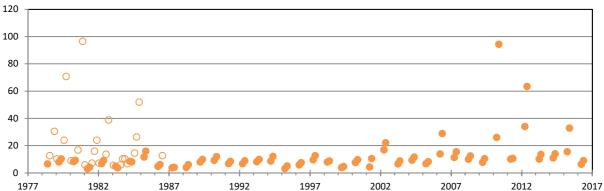
WANNAMAL

Depth (mLD)





Salinity (ppt)



Notes:

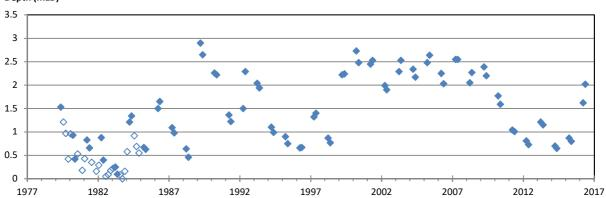
- 1. Year labels are positioned at 1st July each year.
- 2. Data are from Sept and Nov (filled symbols) and Jan, Mar, May & July (empty symbols) routine monitoring periods only.

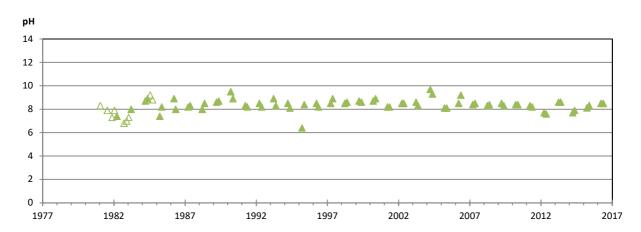
Wannamal is a component of the 'Wannamal Lakes System', which is listed in the 'Directory of Important Wetlands in Australia'.

Wannamal is in the Swan Coastal District (headquartered in Wanneroo) of the Swan DBCA Region.

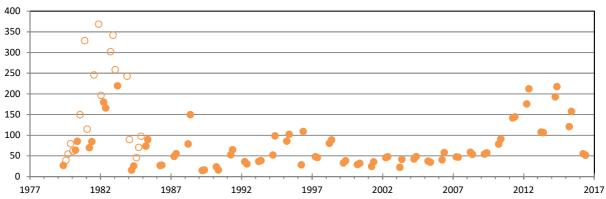
WARDEN







Salinity (ppt)



Notes:

- 1. Year labels are positioned at $1^{\rm st}$ July each year.
- 2. Data are from Sept and Nov (filled symbols) and Jan, Mar, May & July (empty symbols) routine monitoring periods only.

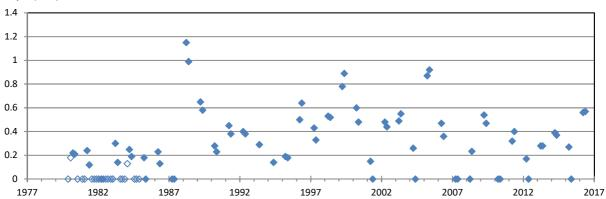
Warden is a component of the 'Lake Warden System', which is listed as a Wetland of International Importance under the 'Ramsar' Convention on Wetlands.

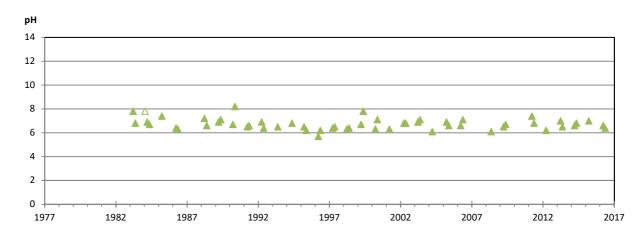
Warden is also a component of the 'Lake Warden System' listed in the 'Directory of Important Wetlands in Australia'.

Warden is within the former Esperance Lakes Natural Diversity Recovery Catchment and is in the Esperance District of the South Coast DBCA Region.

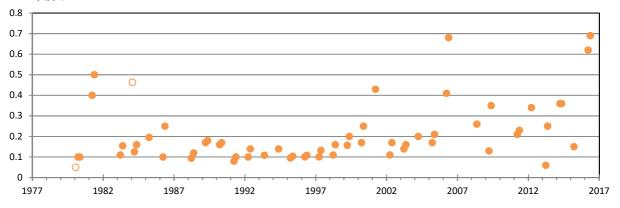
WARRINUP







Salinity (ppt)



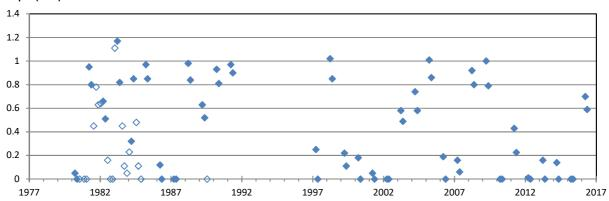
Notes:

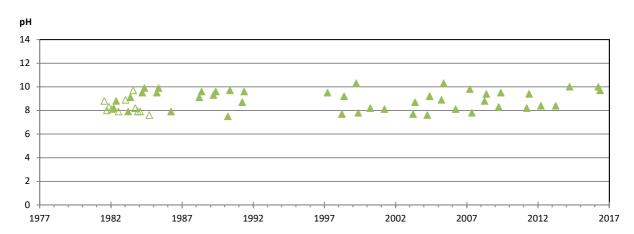
- 1. Year labels are positioned at 1st July each year.
- 2. Data are from Sept and Nov (filled symbols) and Jan, Mar, May & July (empty symbols) routine monitoring periods only.

Warrinup is in the Southern Wheatbelt geographical area (headquartered in Narrogin) of the Wheatbelt DBCA Region.

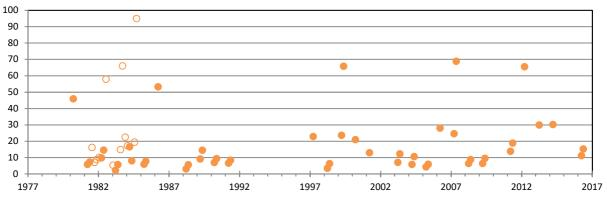
WEST ARTHUR 5456

Depth (mLD)





Salinity (ppt)



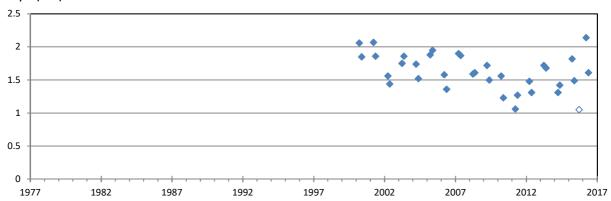
Notes:

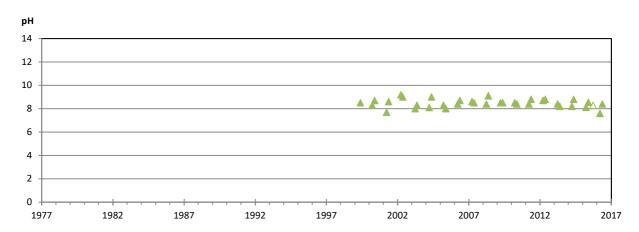
- 1. Year labels are positioned at 1st July each year.
- 2. Data are from Sept and Nov (filled symbols) and Jan, Mar, May & July (empty symbols) routine monitoring periods only.

West Arthur 5456 is in the Southern Wheatbelt geographical area (headquartered in Narrogin) of the Wheatbelt DBCA Region.

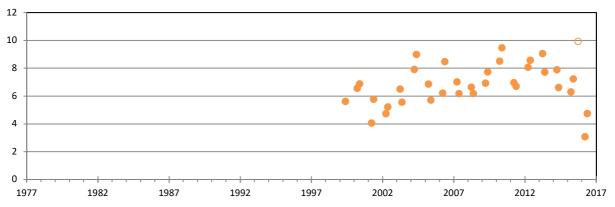
WHEATFIELD IM

Depth (mLD)





Salinity (ppt)



Notes:

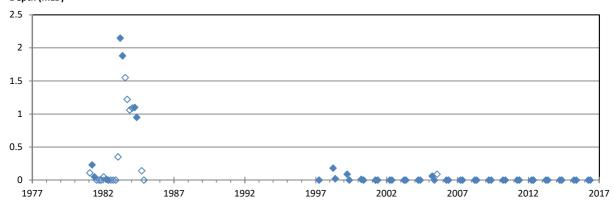
- $1. \ ^{IM} indicates this is one of 25 wetlands Intensively Monitored for additional biological and physico-chemical attributes.$
- 2. Year labels are positioned at 1st July each year.
- 3. Data are from Sept and Nov (filled symbols) and Jan, Mar, May & July (empty symbols) routine monitoring periods only.

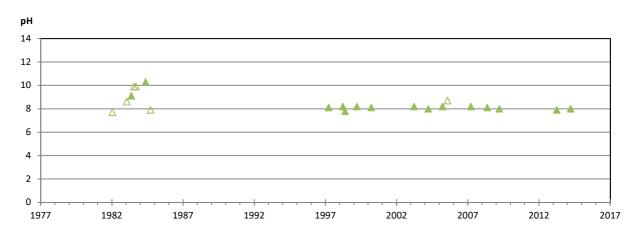
Wheatfield is part of the 'Lake Warden System' listed as a Wetland of International Importance under the 'Ramsar' Convention on Wetlands and is also part of the 'Lake Warden System' listed in the 'Directory of Important Wetlands in Australia'.

Wheatfield is within the former Esperance Lakes Natural Diversity Recovery Catchment and is in the Esperance District of the South Coast DBCA Region.

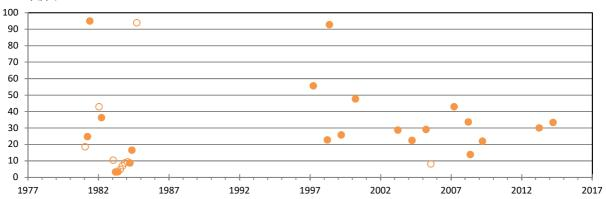
WHITE (NARROGIN)

Depth (mLD)





Salinity (ppt)



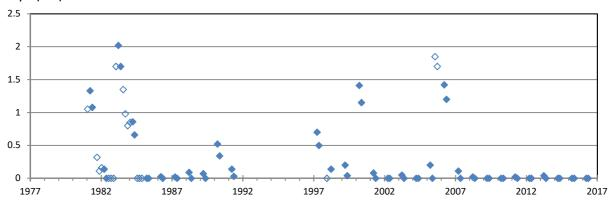
Notes:

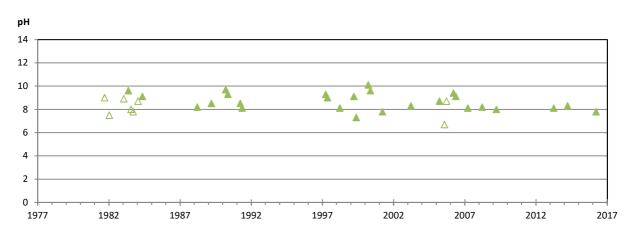
- 1. Year labels are positioned at 1st July each year.
- 2. Data are from Sept and Nov (filled symbols) and Jan, Mar, May & July (empty symbols) routine monitoring periods only.

 $White \ (Narrogin) \ is \ in \ the \ Southern \ Wheatbelt \ geographical \ area \ (headquartered \ in \ Narrogin) \ of \ the \ Wheatbelt \ DBCA \ Region.$

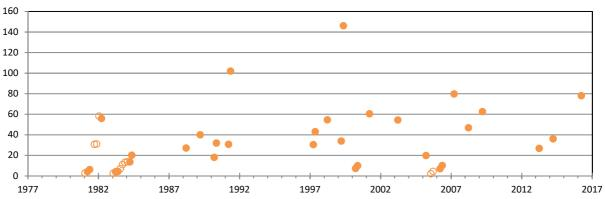
WHITE WATER

Depth (mLD)





Salinity (ppt)



Notes:

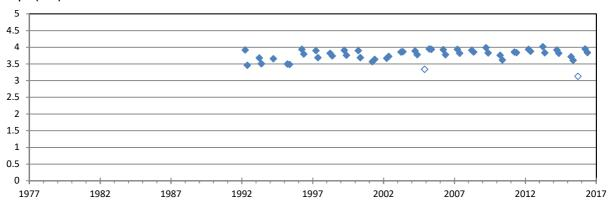
- 1. Year labels are positioned at 1st July each year.
- 2. Data are from Sept and Nov (filled symbols) and Jan, Mar, May & July (empty symbols) routine monitoring periods only.

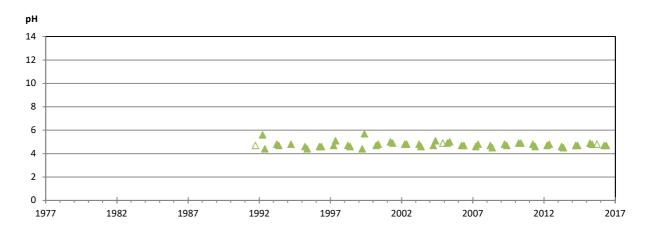
White Water is a component of the 'Yealering Lakes System', which is listed in the 'Directory of Important Wetlands in Australia'.

White Water is in the Southern Wheatbelt geographical area (headquartered in Narrogin) of the Wheatbelt DBCA Region.

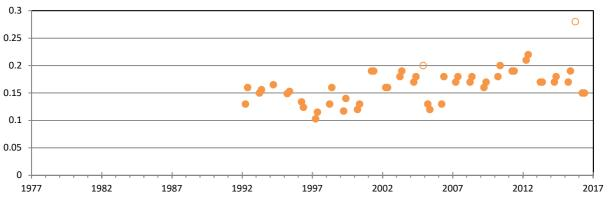
WILSON

Depth (mLD)





Salinity (ppt)



Notes:

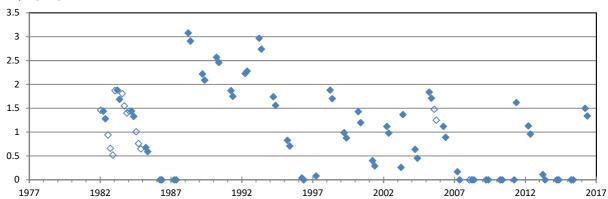
- 1. Year labels are positioned at 1st July each year.
- 2. Data are from Sept and Nov (filled symbols) and Jan, Mar, May & July (empty symbols) routine monitoring periods only.

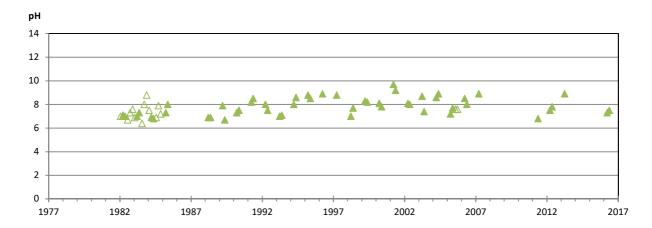
Wilson is a component of the 'Gingilup-Jasper Wetland System', which is listed in the 'Directory of Important Wetlands in Australia'.

Wilson is in the Donnelly District (headquartered in Pemberton) of the Warren DBCA Region.

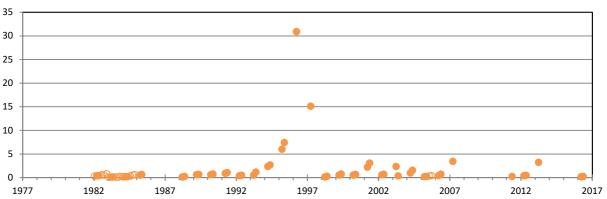
YAALUP IM

Depth (mLD)





Salinity (ppt)



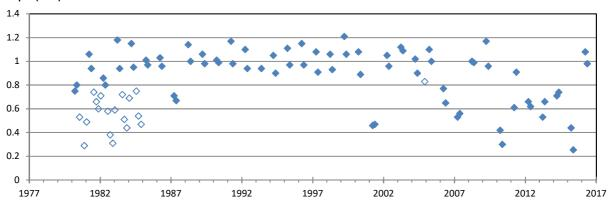
Notes:

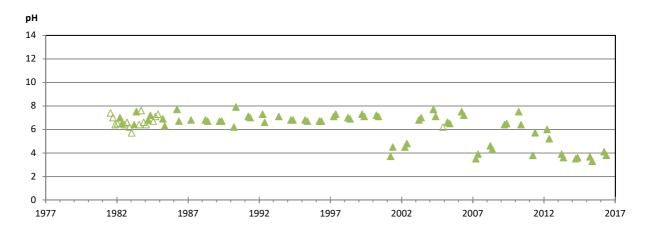
- $1. \ ^{IM} indicates this is one of 25 wetlands Intensively \ Monitored for additional biological \ and \ physico-chemical \ attributes.$
- 2. Year labels are positioned at 1^{st} July each year.
- 3. Data are from Sept and Nov (filled symbols) and Jan, Mar, May & July (empty symbols) routine monitoring periods only.

Yaalup is in the Southern Wheatbelt geographical area (headquartered in Narrogin) of the Wheatbelt DBCA Region.

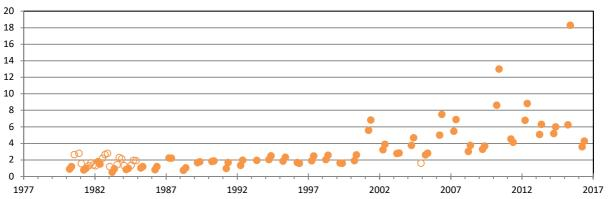
YARNUP

Depth (mLD)





Salinity (ppt)



Notes:

- 1. Year labels are positioned at 1st July each year.
- 2. Data are from Sept and Nov (filled symbols) and Jan, Mar, May & July (empty symbols) routine monitoring periods only.

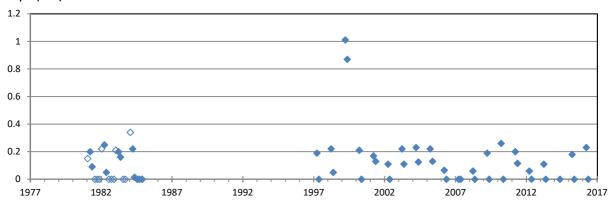
Yarnup is a component of the 'Byenup Lagoon System', which is listed in the 'Directory of Important Wetlands in Australia'.

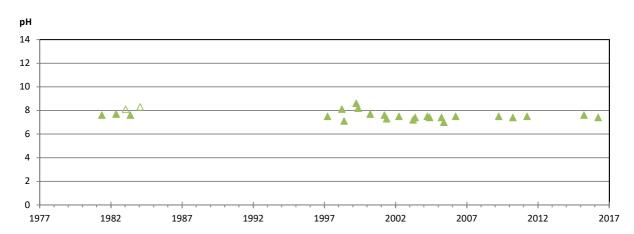
Yarnup is within the former Muir-Unicup Natural Diversity Recovery Catchment.

Yarnup is in the Donnelly District (headquartered in Pemberton) of the Warren DBCA Region.

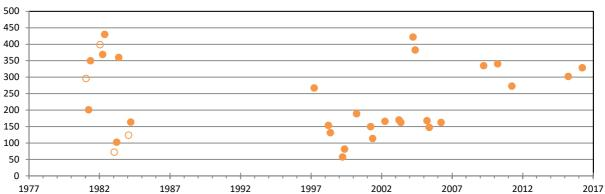
YARRA YARRA

Depth (mLD)





Salinity (ppt)



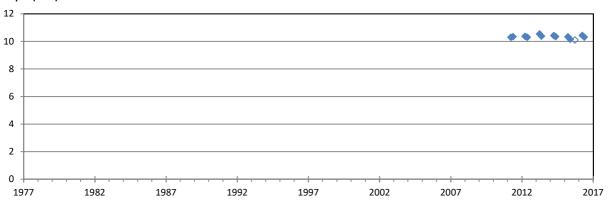
Notes:

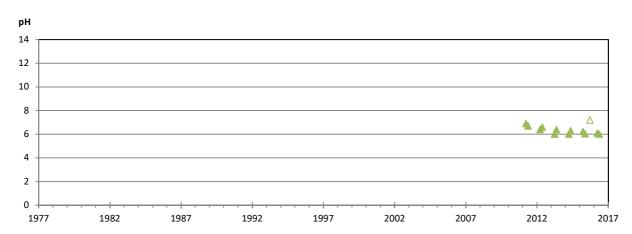
- 1. Year labels are positioned at 1st July each year.
- 2. Data are from Sept and Nov (filled symbols) and Jan, Mar, May & July (empty symbols) routine monitoring periods only.

Yarra Yarra is in the Moora District (headquartered in Jurien Bay) of the Midwest DBCA Region.

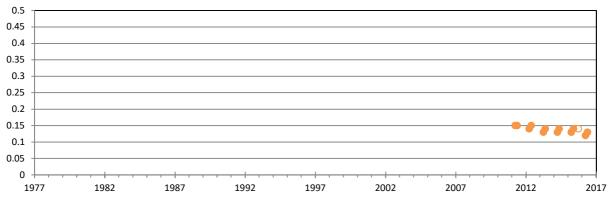
YEAGARUP (with Depth axis 0-12m)

Depth (mLD)





Salinity (ppt)

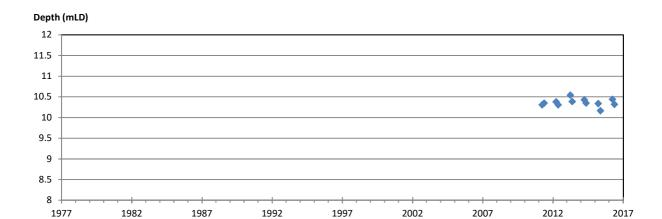


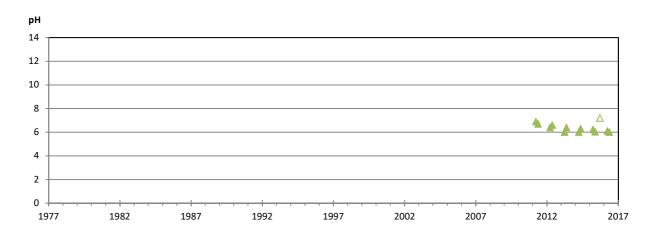
Notes:

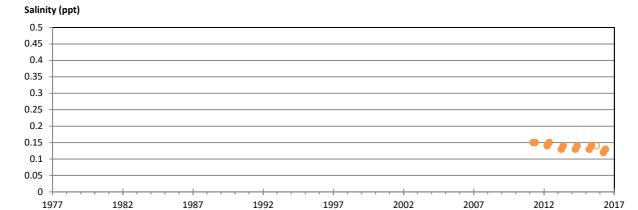
- 1. Year labels are positioned at 1st July each year.
- 2. Data are from Sept and Nov (filled symbols) and Jan, Mar, May & July (empty symbols) routine monitoring periods only.

Yeagarup is in the Donnelly District (headquartered in Pemberton) of the Warren DBCA Region.

YEAGARUP (with Depth axis 8-12m)





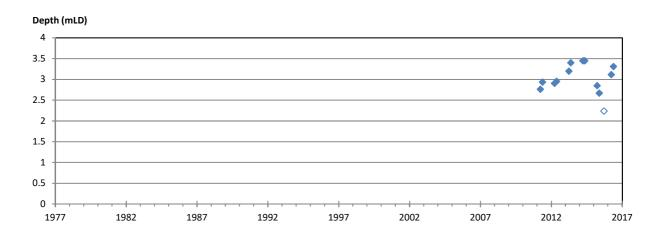


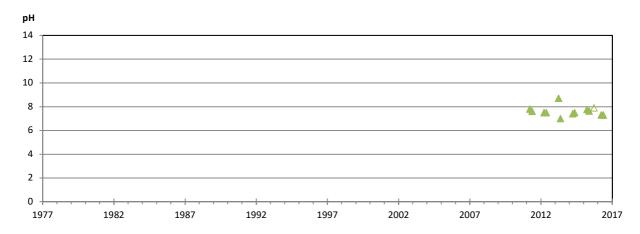
Notes:

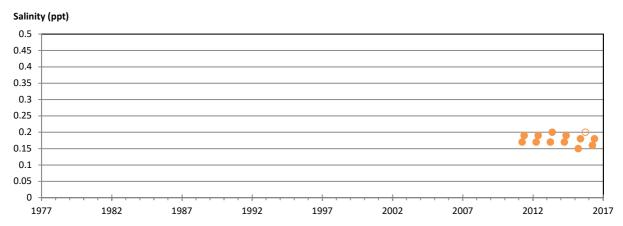
- 1. Year labels are positioned at 1st July each year.
- 2. Data are from Sept and Nov (filled symbols) and Jan, Mar, May & July (empty symbols) routine monitoring periods only.

Yeagarup is in the Donnelly District (headquartered in Pemberton) of the Warren DBCA Region.

YEAGARUP SOUTH







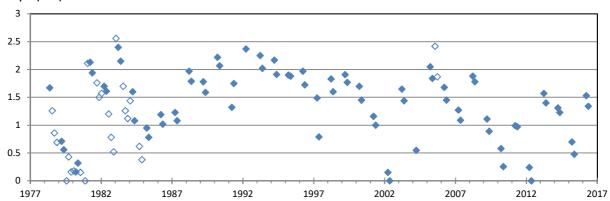
Notes:

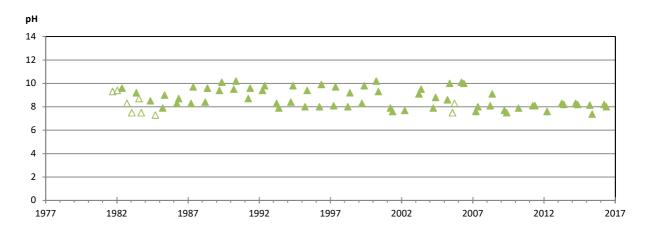
- 1. Year labels are positioned at 1st July each year.
- 2. Data are from Sept and Nov (filled symbols) and Jan, Mar, May & July (empty symbols) routine monitoring periods only.

Yeagarup South is in the Donnelly District (headquartered in Pemberton) of the Warren DBCA Region.

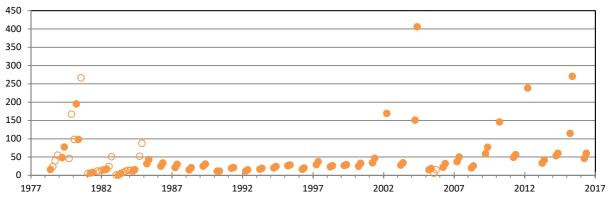
YEALERING

Depth (mLD)





Salinity (ppt)



Notes:

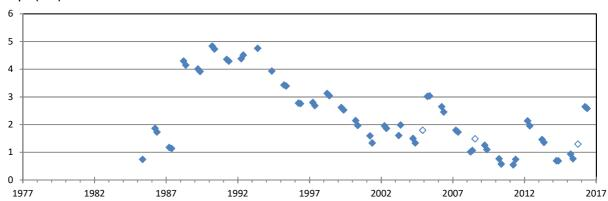
- 1. Year labels are positioned at 1st July each year.
- 2. Data are from Sept and Nov (filled symbols) and Jan, Mar, May & July (empty symbols) routine monitoring periods only.

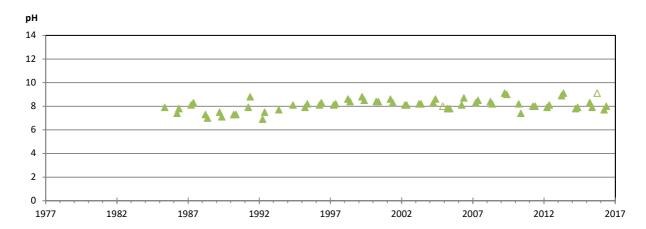
Yealering is a component of the 'Yealering Lakes System', which is listed in the 'Directory of Important Wetlands in Australia'.

Yealering is in the Southern Wheatbelt geographical area (headquartered in Narrogin) of the Wheatbelt DBCA Region.

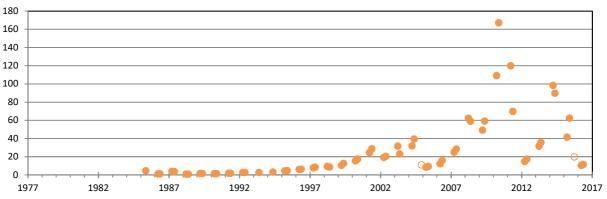
YELLILUP

Depth (mLD)





Salinity (ppt)



Notes:

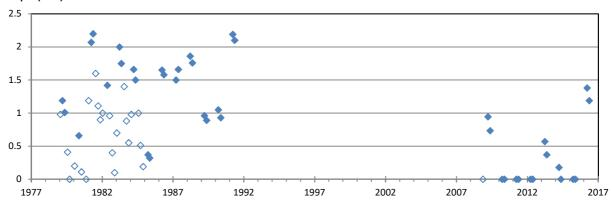
- 1. Year labels are positioned at 1st July each year.
- 2. Data are from Sept and Nov (filled symbols) and Jan, Mar, May & July (empty symbols) routine monitoring periods only.

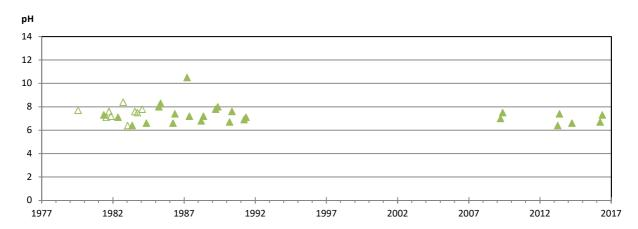
Yellilup Lake is a component of the 'Yellilup Yate Swamp System', which is listed in the 'Directory of Important Wetlands in Australia'.

Yellilup is in the Albany District of the South Coast DBCA Region

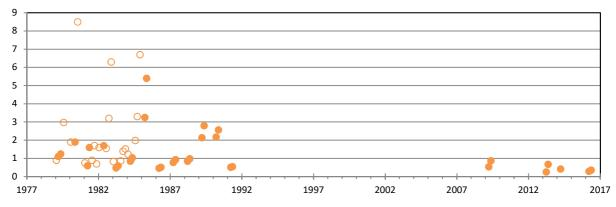
YURINE

Depth (mLD)





Salinity (ppt)



Notes:

- 1. Year labels are positioned at 1st July each year.
- 2. Data are from Sept and Nov (filled symbols) and Jan, Mar, May & July (empty symbols) routine monitoring periods only.

Yurine is in the Swan Coastal District of the Swan DBCA Region